

- Project Web Sites
- Principal Investigator Index
- USAP Program Indexes
  - Aeronomy and Astrophysics Dr. Vladimir Papitashvili, program manager
  - Organisms and Ecosystems
     Dr. Roberta Marinelli, program manager
  - Earth SciencesDr. Alexandra Isern, program manager
  - GlaciologyDr. Julie Palais, program manager
  - Ocean and Atmospheric Sciences
     Dr. Peter Milne, program manager
  - Artists and WritersPeter West, program manager
  - International Polar Year (IPY) Education and Outreach
     Renee D. Crain, program manager
     Valentine Kass, program manager
     Sandra Welch, program manager
  - Integrated System Science
    Dr. Lisa Clough, program manager
- Institution Index
- USAP Station and Ship Indexes
  - Amundsen-Scott South Pole Station
  - McMurdo Station
  - Palmer Station
  - RVIB Nathaniel B. Palmer
  - ARSV Laurence M. Gould
  - Special Projects
  - ODEN Icebreaker
- Event Number Index
- Technical Event Index
- Deploying Team Members Index



### **Project Indexes**

Find information about current USAP projects using the principal investigator, event number station, and other indexes.



## **Project Web Sites**

Find more information about USAP projects by viewing individual project web sites.

## 2009-2010 Field Season

Other Information:

- Home Page
- Station Schedules
- Air Operations
- Staffed Field Camps
- Event Numbering System

# **Project Web Sites: 2009-2010**

Dringing Investigator	Front No.	Droin et Title
Principal Investigator ▼	Event No.	Project Title
Ainley, David	B-031-M	Adelie Penguin response to climate change at the individual, colony and metapopulation levels
Amsler, Charles	B-022-P	Collaborative Research: The chemical ecology of shallow-water marine macroalgae and invertebrates on the Antarctic Peninsula
Balco, Gregory	C-515-N	Collaborative Research in IPY: Abrupt Environmental Change in the Larsen Ice Shelf System, a Multidisciplinary Approach - Marine and Quaternary Geosciences
Barbeau, David L.	G-432-E	COLLABORATIVE RESEARCH: Testing the Polar Gateway Glaciation Hypothesis: the Kinematic, Sedimentary, Water- Mass, and Ice-Volume Record of Drake Passage Opening
Besson, Dave	A-123-S	Neutrino Array Radio Calibration
Bieber, John	A-120-M	Cosmic ray observations at McMurdo Station
Bindschadler, Robert	C-407-M	IPY: Collaborative Research: Ocean-ice sheet interaction in the Amundsen Sea: The keystone of West Antarctic stability
Blankenship, Donald	G-098-M	IPY Research: Investigating the cryospheric evolution of the central Antarctic plate (ICECAP)
Bristow, William	A-369-M	Southpole (McMurdo) SuperDARN
Buesseler, Kenneth O	O-288-L/N	WAP-flux: New Tools to Study the Fate of Phytoplankton Production in the West Antarctic Peninsula
Butler, James	0-257-S	South Pole monitoring for climati



# Project Indexes

Find information about current USAP projects using the principal investigator, event number station, and other indexes.



## **Project Web Sites**

Find more information about USAP projects by viewing individual project web sites.

## 2009-2010 Field Season

Other Information:

- Home Page
- Station Schedules
- Air Operations
- Staffed Field Camps
- Event Numbering System

		change
Carlstrom, John	A-379-S	Cosmological Research with the 10-meter South Pole Telescope
Carlstrom, John	A-370-S	Science Coordination Office for Astrophysical Research in Antarctica (SCOARA-II)
Conway, Howard	I-157-M	IPY collaborative research: Constraining the mass balance deficit of the Amundsen Coast's glaciers
Deshler, Terry	O-131-M	Measurements of Antarctic ozone and polar stratospheric cloud profiles in a time of decreasing atmospheric chlorine, climate change, and fluctuations in polar vortex strength
Domack, Eugene	C-515-N	Collaborative Research in IPY: Abrupt Environmental Change in the Larsen Ice Shelf System, a Multidisciplinary Approach - Marine and Quaternary Geosciences
Doran, Peter	B-426-M	Role of resource legacy on contemporary linkages between biodiversity and ecosystem processes in a cold desert ecosystem: The McMurdo Dry Valley LTER program
Emslie, Steven D	B-034-E/M	Stable isotope analyses of pygoscelid penguin remains from active and abandoned colonies in Antarctica
Engler, Elise	W-219-M	Unpacking Antarctica
Evenson, Paul	A-118-S	Element composition of high- energy solar particles
Evenson, Paul	A-120-M	Cosmic ray observations at McMurdo Station
Evenson, Paul	A-333-S	IceCube operations and maintenance
Foreman, Christine	B-046-M	The biogeochemical evolution of dissolved organic matter in a fluvial system on the Cotton Glacier, Antarctica

Fountain, Andrew	B-425-M	Role of resource legacy on contemporary linkages between biodiversity and ecosystem processes in a cold desert ecosystem: The McMurdo Dry Valleys LTER program
Fraser, Bill	B-013-L/P	Palmer Long Term Ecological Research (LTER): Looking back in time through marine ecosystem space, apex predator component
Garrott, Robert	B-009-M	The demographic consequences of environmental variability and individual heterogeneity in life-history tactics of a long-lived Antarctic marine predator
Gogineni, Prasad	I-188-M	Center for Remote Sensing of Ice Sheets (CReSIS) - ground radar and seismic operations
Gogineni, Prasad	I-189-M	Center for Remote Sensing of Ice Sheets (CReSIS) - Basler airborne radar survey
Gogineni, Prasad	I-185-M	Center for Remote Sensing of Ice Sheets (CReSIS) - Unmanned Aerial System (UAS) operations
Hernandez, Gonzalo	A-110-M/S	Austral high-latitude atmospheric dynamics
Inan, Umran	A-108-S	A VLF beacon transmitter at South Pole
Inan, Umran	A-336-P	ELF/VLF observation of whistler- mode waves, lightning discharge, and gamma-ray events from Palmer Station
Inan, Umran	A-327-N	ELF/VLF observation in the southern Pacific Ocean
Johns, Bjorn	T-295-M	UNAVCO GPS survey support
Joughin, lan	I-157-M	IPY collaborative research: Constraining the mass balance deficit of the Amundsen Coast's glaciers
Karentz, Deneb	B-301-M	A graduate training program in Antarctica: Integrative biology and adaptation of antarctic marine organisms

Kemerait, Robert	G-078-M	Dry Valley seismic project
Kennicutt, Mahlon	B-518-M	Temporal variability in natural and anthropogenic disturbance of McMurdo Station
Kim, Stacy	B-174-M	Development of a remotely operated vehicle for under-ice research in polar environments
Kovac, John	A-039-S	Collaborative Research: BICEP2 and SPUD - A search for inflation with degree-scale polarimetry from the South Pole
Kurbatov, Andrei	I-349-M	Collaborative Research: Exploring a 2 million-year-plus ice climate archive-Allan Hills blue ice area (2MBIA)
Kyle, Phillip	G-081-M	Mount Erebus Volcano Observatory III (MEVO III): Conduit processes and surveillance
LaBelle, James	A-128-S	Collaborative Research: Multi- instrument studies of auroral plasma radiation
Lazzara, Matt	O-283-M/S	Collaborative research: Antarctic Automatic Weather Station Program (AWS), 2007-2010
Lee, Richard	B-256-P	Role of dehydration and photoperiodism in preparing an Antarctic insect for the polar night
Linder, Chris	W-218-M	Raptor of the South
Lyons, W. Berry	B-420-M	Role of resource legacy on contemporary linkages between biodiversity and ecosystem processes in a cold desert ecosystem: The McMurdo Dry Valleys LTER program
Manahan, Donal	B-301-M	A graduate training program in Antarctica: Integrative biology and adaptation of antarctic marine organisms
Martinson, Doug	B-021-L	Palmer Long Term Ecological Research (LTER): Looking back in time through marine ecosystem space, physical oceanography

		component
McKee, Anna	W-217-M	Ice Cores, Translucent Truths from the Antarctic Ice Sheet
Mende, Stephen	A-104-S	Antarctic auroral imaging
Millan, Robyn	A-144-M	Balloon Array for RBSP Relativistic Electron Losses (BARREL)
Mitchell, John	A-140-M	Balloon-borne Experiment with a Superconducting Spectrometer (BESS)
Morin, Paul	T-434-M	The Antarctic Geospatial Information Center: Collecting, creating, delivering and archiving for the community
Neill, Christopher	Y-609-P	IPY: Improving the public's understanding of polar research through hands-on fellowships for science journalists in the Arctic and Antarctic
Nowacek, Douglas P	B-249-N	Collaborative research: The ecological role of a poorly studied Antarctic krill predator, the humpback whale (Megaptera novaeangliae)
Nyblade, Andy	G-055-M	Collaborative Research: A broadband seismic experiment to image the lithosphere beneath the Gamburtsev Mountains, East Antarctica
Parker, Timothy	T-299-M	IRIS/PASSCAL seismic support
Pettit, Erin	C-514-E/N	Collaborative Research in IPY: Abrupt Environmental Change in the Larsen Ice Shelf System, a Multi-disciplinary Approach Cryosphere and Oceans (LARISSA)
Priscu, John	B-422-M	The Role of Resource Legacy on Contemporary Linkages Between Biodiversity and Ecosystem Processes in a Cold Desert
		Ecosystem: The McMurdo Dry Valley LTER Program

		and SPUD - A search for inflation with degree-scale polarimetry from the South Pole
Scambos, Theodore	C-514-E/N	Collaborative Research in IPY: Abrupt Environmental Change in the Larsen Ice Shelf System, a Multi-disciplinary Approach Cryosphere and Oceans (LARISSA)
Seo, Eun-Suk	A-137-M	Cosmic Ray Energetics And Mass (CREAM)
Sivjee, Gulamabas	A-129-S	Observation of upper- atmospheric energetics, dynamics, and long-term variations over South Pole Station
Sprintall, Janet	O-260-L	The Drake Passage high-density XBT/XCTD program
Steffen, Konrad	I-077-E	IPY: Stability of Larsen C Ice Shelf in a warming climate
Steinberg, Deborah	B-020-L/P	Palmer Long Term Ecological Research (LTER): Looking back in time through marine ecosystem space, zooplankton component
Stepp, Bill	A-145-M	NASA Long Duration Balloon (LDB) support program
Sweeney, Colm	0-214-L	Processes driving spatial and temporal variability of surface pCO2 in the Drake Passage
Szuberla, Curt	T-396-M	Operation and maintenance of a CTBT class infrasound array at Windless Bight
Taylor, Kendrick	I-477-M	Investigation of climate, ice dynamics, and biology using a deep ice core from the West Antarctic Ice Sheet
Taylor, Michael	A-119-S	Investigating wave-driven mesospheric dynamics over South Pole using an advanced mesospheric temperature mapper
Torres, Joseph J	B-258-N	Collaborative research: Possible climate-induced change in the distribution of Pleuragramma

		antarcticum on the Western Antarctic Peninsula shelf
Vernet, Maria	C-246-N	Title: Collaborative Research in IPY: Abrupt Environmental Change in the Larsen Ice Shelf System, a Multidisciplinary Approach-Marine Ecosystems
Virginia, Ross	B-423-M	Role of resource legacy on contemporary linkages between biodiversity and ecosystem processes in a cold desert ecosystem: The McMurdo Dry Valley LTER program
Wall, Diana	B-424-M	Role of resource legacy on contemporary linkages between biodiversity and ecosystem processes in a cold desert ecosystem: The McMurdo Dry Valley LTER program
Zesta, Eftyhia	A-357-M	South American Meridional B- Field Array (SAMBA): An American-Chilean chain

#### **Technical Event Index**



C Return to Index

Principal Investigator ▼	Event No.	Project Title
Comberiate, Mike	T-966-M	TDRSS and NAILS
Johns, Bjorn	T-295-M	UNAVCO GPS survey support
Morin, Paul	T-434-M	The Antarctic Geospatial Information Center: Collecting, creating, delivering and archiving for the community
Parker, Timothy	T-299-M	IRIS/PASSCAL seismic support
Szuberla, Curt	T-396-M	Operation and maintenance of a CTBT class infrasound array at Windless Bight



# Project Indexes

Find information about current USAP projects using the principal investigator, event number station, and other indexes.



## **Project Web Sites**

Find more information about USAP projects by viewing individual project web sites.

- Home Page
- Station Schedules
- Air Operations
- Staffed Field Camps
- Event Numbering System

## Station Schedules: 2009-2010

The United States Antarctic Program operates three permanent research stations on the continent and two research vessels.

Austral Summer Season Openings			Austral Winter
Station	Operational	Science	Season Openings
McMurdo	20 Aug 2009 (WinFly*)	29 Sept 2009 (Mainbody)	20 Feb 2010
South Pole	15 Oct 2009	4 Nov 2009	14 Feb 2010
Palmer	26 Sept 2009	17 Oct 2009	10 April 2010
Research Vessels	Year-round Operations Vessel schedules on the Internet: http://www.usap.gov/vesselScienceAndOperations/		

<sup>\*</sup>A limited number of science projects deploy at Winfly

Estimated Population			
	Austral Summer	Austral Winter	
McMurdo	850 (weekly average) 2,200 (total)	150 (winter total)	
South Pole	250 (weekly average) 820 (total)	50 winter total)	
Palmer	30-40 (weekly average) 77 (total)	20-25 (weekly average) 58 (total)	
RV/IB NBP*	39 science and staff / 25 crew		
ARSV LMG**	38 science and staff / 25 crew		

<sup>\*</sup>RV/IB, Research Vessel/Icebreaker



## **Project Indexes**

Find information about current USAP projects using the principal investigator, event number station, and other indexes.



## **Project Web Sites**

Find more information about USAP projects by viewing individual project web sites.

## 2009-2010 Field Season

Other Information:

- Home Page
- Station Schedules
- Air Operations
- Staffed Field Camps
- Event Numbering System

<sup>\*\*</sup>ARSV, Antarctic Research Support Vessel

## Air Operations: 2009-2010

#### McMurdo Station

McMurdo-based aircraft (Helicopters, Twin Otter, Basler and LC-130 fixed-wing aircraft) will continue to support USAP researchers and program logistical functions.

#### Petroleum Helicopters, Inc. (PHI)



Petroleum Helicopters, Inc. (PHI) will provide helicopter support with four helicopters (two AS-350-B2 "A-Stars" and two Bell 212s) based out of McMurdo Station. They will support research in the McMurdo Dry Valleys, Royal Society Range and on Ross Island.

http://www.phihelico.com/

### New York Air National Guard (ANG)

The New York Air National Guard will provide resupply and research support to South Pole Station. They will support research activities at deep field locations including Siple Dome, WAIS Divide, Byrd Station and AGAP South.

http://www-105aw.ang.af.mil/



### Kenn Borek Air



Twin Otter and Basler aircraft, operated by Kenn Borek Air, will be used by a number of projects throughout the USAP area of operations.

http://www.borekair.com/



## **Project Indexes**

Find information about current USAP projects using the principal investigator, event number station, and other indexes.



## **Project Web Sites**

Find more information about USAP projects by viewing individual project web sites.

- Home Page
- Station Schedules
- Air Operations
- Staffed Field Camps
- Event Numbering System

## Staffed Field Camps: 2009-2010

Seven field camps will have resident staff to provide logistic and operational assistance to McMurdo-based researchers.

Dry Valleys

77°30 S, 162° E

50 nautical miles from McMurdo Station

Each year numerous groups conduct research throughout the Dry Valleys. Two resident staff will operate the main base camp at Lake Hoare and the other semi-permanent camps at Lake Fryxell, F-6, and Lake Bonney. The Dry Valleys are predominately occupied by the Long Term Ecological Research grantees. Other large projects this season include Endurance (Doran B-211-M), Skidmore (B-236-M), Forman (B-046-M), Doran (B-211-M), Costa (B-232-M), and Saito (B-243-M) and Morin (G-434-M). Several other groups will operate from small tent camps throughout the region, including project in the Garwood, Meirs, and McKelvey, Wright, and University Valleys and at Lake Joyce and Lake Vanda.

Marble Point

77°41 S, 163°67 E

46 nautical miles from McMurdo Station

Two resident staff and a fuels operator maintain the Marble Point Field camp. The main focus of the camp is to support refueling operations for helicopters working in the Dry Valleys and local sea ice.

Siple Dome

81°39 S, 149°04 W

507 nautical miles from McMurdo Station

Siple Dome will have two resident field camp staff. They will provide daily weather observations for planes operating in West Antarctica. They will also house and feed Kenn Borek Air pilots that may remain overnight at the camp.

WAIS Divide Field Camp

79°46 S, 112°08 W

924 nautical miles from McMurdo Station

The West Antarctic Ice Sheet (WAIS) Divide Field Camp with eleven resident staff will support nine projects: Kendrick Taylor (I-477-M) will continue collecting a 3,400 m deep ice core in West Antarctica. The National Ice Core Laboratory (I-478-M) will provide quality assurance and oversight for ice coring operations. Richard Alley (I-168-M) will provide records of visible stratigraphy, depth evolution of ice grain size and orientation, bubble sizes, size distributions and characteristics of the Deep Ice Sheet Core. Charles Bentley–Ice Core Drilling Services (T-350-M) will complete the setup and operate the DISC Drill System at WAIS Divide. The AWS (automatic weather station) project team, O-283-M (Charles Stearns), will service stations from the camp. Eftyhia Zesta's team (A-357-M) will service their magnetometer. A-105 (Lessard) will install the ARRO instrumentation, and the Long Duration Balloon project (Mitchell A-147-M) will retrieve their BESS payload, launched in 07-08. Anna McKee will visit WAIS Divide as an artist and writer.



## **Project Indexes**

Find information about current USAP projects using the principal investigator, event number station, and other indexes.



### **Project Web Sites**

Find more information about USAP projects by viewing individual project web sites.

- Home Page
- Station Schedules
- Air Operations
- Staffed Field Camps
- Event Numbering System

1084 nm from McMurdo Station, and 160 nm from WAIS Divide

Prasad Gogineni - Center for Remote Sensing of Ice Sheets (CReSIS, I-188-M) and Sridhar Anandakrishnan (I-205-M) will traverse from WAIS Divide to the Thwaites glacier (Seismic Up and Seismic Down) and back, conducting reflection seismic experiments to study flow dynamics and the glacier subsurface. This is the final field season of this traverse. One Heavy Equipment Mechanic services the two Tuckers, drill equipment, snow machines, generators, and sleds, and assists the science group with any requests.

Byrd Field Camp

80° S by 120° W 803 nm from McMurdo Station, and 97 nm from WAIS Divide

The Byrd field camp will have an approximate population of 55 people. Eleven resident staff, and a cargo coordinator in McMurdo, support five projects: Polenet (G-079, Wilson), CReSIS (I-189, Gogineni) and Joughin (I-157). Also, UNAVCO and Bindschadler will depart for the Pine Island Glacier from Byrd. Polenet is installing a GPS array throughout West Antarctica and I-189 and I-157 will fly grid patterns to the Pine Island Glacier collecting radar data. In support of the long radar flights, a three person team will groom a skiway at several fuel cache locations.

AGAP South Field Camp

84°29 S, 77°14 E 805 nm from McMurdo, and 330 nm from South Pole

This high elevation camp (11,700 feet with pressure altitudes commonly at 12,500 feet) will support seismic surveys of the Gamburtsev Mountain range in East Antarctica. GAMSEIS (Nyblade, G-055) will complete their passive seismic experiment, retrieving an array of seismometers. Approximate population is 30 people, including 9 staff. This is final planned season of the AGAP camp.

## **Event Numbering System: 2009-2010**

Every project is assigned a unique event number.

The first letter indicates the USAP program funding a project:

Prefix	USAP Program
Α	Aeronomy and Astrophysics
В	Organisms and Ecosystems
С	Integrated System Science
G	Earth Sciences
I	Glaciology
0	Oceans and Atmospheric Sciences
W	Artists and Writers
Υ	Education and Outreach
Т	Technical Event

The suffix represents the supporting station. If field work takes place at more than one location the event number carries more than one suffix separated by a slash.

Suffix	Supporting Station (link to index)
М	McMurdo Station
Р	Palmer Station
S	South Pole Station
L	ARSV Laurence M. Gould
N	RV/IB Nathaniel B. Palmer
E	Special projects supported by the USAP.  Examples include investigators working with other national Antarctic programs.
0	ODEN Icebreaker



### **Project Indexes**

Find information about current USAP projects using the principal investigator, event number station, and other indexes.



## **Project Web Sites**

Find more information about USAP projects by viewing individual project web sites.

- Home Page
- Station Schedules
- Air Operations
- Staffed Field Camps
- Event Numbering System

#### **Principal Investigator Index**

© Return to Index				
Principal Investigator ▼	Event No.	Project Title		
Adams, Byron J	B-321-M	Collaborative Research: Limits and Drivers of Metazoan Distributions in the TAM (A Small Grants for Exploratory Research Proposal)		
Ainley, David	B-031-M	Adelie Penguin response to climate change at the individual, colony and metapopulation levels		
Alley, Richard	I-168-M	Collaborative research: Physical properties of the WAIS Divide deep core		
Amsler, Charles	B-022-P	Collaborative Research: The chemical ecology of shallow-water marine macroalgae and invertebrates on the Antarctic Peninsula		
Andersen, Dale	G-441-M	Lake Joyce microbialites resubmittal		
Anderson, John B.	G-083-O	History of, and Mechanisms Leading to, Post-LGM Retreat of the West Antarctic Ice Sheet		
Balco, Gregory	C-515-N	Collaborative Research in IPY: Abrupt Environmental Change in the Larsen Ice Shelf System, a Multidisciplinary Approach - Marine and Quaternary Geosciences		
Barbeau, David L.	G-432-E	COLLABORATIVE RESEARCH: Testing the Polar Gateway Glaciation Hypothesis: the Kinematic, Sedimentary, Water- Mass, and Ice-Volume Record of Drake Passage Opening		
Bay, Ryan	I-347-M	Dust Logging at Dome C for Abrupt Climate Changes, Large Volcanic Eruptions and Bolide Impacts		
Bender, Michael	G-070-M	Collaborative Research: Dating and paleoenvironmental studies on		



# Project Indexes

Find information about current USAP projects using the principal investigator, event number station, and other indexes.



## **Project Web Sites**

Find more information about USAP projects by viewing individual project web sites.

- Home Page
- Station Schedules
- Air Operations
- Staffed Field Camps
- Event Numbering System

		ancient ice in the Dry Valleys, Antarctica
Besson, Dave	A-123-S	Neutrino Array Radio Calibration
Bieber, John	A-120-M	Cosmic ray observations at McMurdo Station
Bindschadler, Robert	C-407-M	IPY: Collaborative Research: Ocean-ice sheet interaction in the Amundsen Sea: The keystone of West Antarctic stability
Blankenship, Donald	G-098-M	IPY Research: Investigating the cryospheric evolution of the central Antarctic plate (ICECAP)
Bristow, William	A-369-M	Southpole (McMurdo) SuperDARN
Buesseler, Kenneth O	O-288-L/N	WAP-flux: New Tools to Study the Fate of Phytoplankton Production in the West Antarctic Peninsula
Butler, James	O-257-S	South Pole monitoring for climatic change
Carlstrom, John	A-379-S	Cosmological Research with the 10- meter South Pole Telescope
Carlstrom, John	A-370-S	Science Coordination Office for Astrophysical Research in Antarctica (SCOARA-II)
Carpenter, Edward	B-305-M	Collaborative Research: Biogeochemistry of cyanobacterial mats and hyporheic zone microbes in McMurdo Dry Valley glacial meltwater streams
Cassano, John	O-400-M	Collaborative Research: Atmosphere-Ocean-Ice Interaction in a Coastal Polynya
Cohn, Stephen	O-363-M	IPY: NCAR facility support, scientific contributions and collaborative research to understand environmental change in Antarctica through participation in the international CONCORDIASI project
Comberiate, Mike	T-966-M	TDRSS and NAILS
Conway, Howard	I-157-M	IPY collaborative research: Constraining the mass balance deficit of the Amundsen Coast's glaciers

Costa, Daniel	B-232-M	Collaborative Research: Weddell seals as autonomous sensors of the winter oceanography of the Ross Sea
Davis, Randall	B-017-M	Collaborative Research: Hunting in darkness: Behavioral and energetic strategies of Weddell seals in winter
Deshler, Terry	O-131-M	Measurements of Antarctic ozone and polar stratospheric cloud profiles in a time of decreasing atmospheric chlorine, climate change, and fluctuations in polar vortex strength
Domack, Eugene	C-515-N	Collaborative Research in IPY: Abrupt Environmental Change in the Larsen Ice Shelf System, a Multidisciplinary Approach - Marine and Quaternary Geosciences
Doran, Peter	B-426-M	Role of resource legacy on contemporary linkages between biodiversity and ecosystem processes in a cold desert ecosystem: The McMurdo Dry Valley LTER program
Emslie, Steven D	B-034-E/M	Stable isotope analyses of pygoscelid penguin remains from active and abandoned colonies in Antarctica
Engler, Elise	W-219-M	Unpacking Antarctica
Evenson, Paul	A-118-S	Element composition of high-energy solar particles
Evenson, Paul	A-120-M	Cosmic ray observations at McMurdo Station
Evenson, Paul	A-333-S	IceCube operations and maintenance
Foreman, Christine	B-046-M	The biogeochemical evolution of dissolved organic matter in a fluvial system on the Cotton Glacier, Antarctica
Fountain, Andrew	B-425-M	Role of resource legacy on contemporary linkages between biodiversity and ecosystem processes in a cold desert

ecosystem: The McMurdo Dry Valleys LTER program  Fraser, Bill  B-013-LP  Palmer Long Term Ecological Research (LTER): Looking back in time through marine ecosystem space, apex predator component  Fritts, David  A-113-E  Radar measurements of large- and small-scale dynamics of the MLT on the Antarctic Peninsula with an existing MF radar and a new generation meteor radar at British and Brazilian bases  Garrott, Robert  B-009-M  The demographic consequences of environmental variability and individual heterogeneity in life-history tactics of a long-lived Antarctic marine predator  Gillies, John  G-167-M  Dynamics of aeolian processes in the McMurdo Dry Valleys, Antarctica Gogineni, Prasad  L-188-M  Center for Remote Sensing of Ice Sheets (CReSIS) - ground radar and seismic operations  Gogineni, Prasad  L-189-M  Center for Remote Sensing of Ice Sheets (CReSIS) - Basier airborne radar survey  Gogineni, Prasad  L-185-M  Center for Remote Sensing of Ice Sheets (CReSIS) - Basier airborne radar survey  Gogineni, Prasad  L-185-M  Center for Remote Sensing of Ice Sheets (CReSIS) - Unmanned Aerial System (UAS) operations  Greenberg, Stanley  W-220-S  Photographs of the IceCube Neutrino Observatory  Gutierrez, Carlos  Y-602-M/S  Frozen Planet  Hall, Brenda  G-082-M  Development of Quantitative Weathering Indicators in Proximal Alluvial Sediments to Assess Glacial Activity in the Rock Record  Hargreaves, Geoffrey  L-478-M  National Ice Core Laboratory (NICL) core-handling and data recording  Hernandez, Gonzalo  A-110-M/S  Austral high-latitude atmospheric dynamics  Huerta, Audrey  G-437-M  Byrd Glacier: Evidence for plateau collapse  Inan, Umran  A-108-S  A VLF beacon transmitter at South			
Research (LTER): Looking back in time through marine ecosystem space, apex predator component  Fritts, David  A-113-E  Radar measurements of large- and small-scale dynamics of the MLT on the Antarctic Peninsula with an existing MF radar and a new generation meteor radar at British and Brazilian bases  Garrott, Robert  B-009-M  The demographic consequences of environmental variability and individual heterogeneity in life-history tactics of a long-lived Antarctic marine predator  Gillies, John  G-167-M  Dynamics of aeolian processes in the McMurdo Dry Valleys, Antarctica  Gogineni, Prasad  I-188-M  Center for Remote Sensing of Ice Sheets (CReSIS) - ground radar and seismic operations  Gogineni, Prasad  I-189-M  Center for Remote Sensing of Ice Sheets (CReSIS) - Basler airborne radar survey  Gogineni, Prasad  I-185-M  Center for Remote Sensing of Ice Sheets (CReSIS) - Unmanned Aerial System (UAS) operations  Greenberg, Stanley  W-220-S  Photographs of the IceCube Neutrino Observatory  Gutierrez, Carlos  Y-602-M/S  Frozen Planet  Hall, Brenda  G-082-M  Development of Quantitative Weathering Indicators in Proximal Alluvial Sediments to Assess Glacial Activity in the Rock Record  Hargreaves, Geoffrey  I-478-M  National Ice Core Laboratory (NICL) core-handling and data recording  Hernandez, Gonzalo  A-110-M/S  Austral high-latitude atmospheric dynamics  Huerta, Audrey  G-437-M  Byrd Glacier: Evidence for plateau collapse			
small-scale dynamics of the MLT on the Antarctic Peninsula with an existing MF radar and a new generation meteor radar at British and Brazilian bases  Garrott, Robert B-009-M The demographic consequences of environmental variability and individual heterogeneity in life-history tactics of a long-lived Antarctic marine predator  Gillies, John G-167-M Dynamics of aeolian processes in the McMurdo Dry Valleys, Antarctica  Gogineni, Prasad I-188-M Center for Remote Sensing of Ice Sheets (CReSIS) - ground radar and seismic operations  Gogineni, Prasad I-189-M Center for Remote Sensing of Ice Sheets (CReSIS) - Basler airborne radar survey  Gogineni, Prasad I-185-M Center for Remote Sensing of Ice Sheets (CReSIS) - Unmanned Aerial System (UAS) operations  Greenberg, Stanley W-220-S Photographs of the IceCube Neutrino Observatory  Gutierrez, Carlos Y-602-M/S Frozen Planet  Hall, Brenda G-082-M Development of Quantitative Weathering Indicators in Proximal Alluvial Sediments to Assess Glacial Activity in the Rock Record  Hargreaves, Geoffrey I-478-M National Ice Core Laboratory (NICL) core-handling and data recording  Hernandez, Gonzalo A-110-M/S Austral high-latitude atmospheric dynamics  Byrd Glacier: Evidence for plateau collapse	Fraser, Bill	B-013-L/P	Research (LTER): Looking back in time through marine ecosystem
environmental variability and individual heterogeneity in life-history tactics of a long-lived Antarctic marine predator  Gillies, John  G-167-M  Dynamics of aeolian processes in the McMurdo Dry Valleys, Antarctica  Gogineni, Prasad  I-188-M  Center for Remote Sensing of Ice Sheets (CReSIS) - ground radar and seismic operations  Gogineni, Prasad  I-189-M  Center for Remote Sensing of Ice Sheets (CReSIS) - Basler airborne radar survey  Gogineni, Prasad  I-185-M  Center for Remote Sensing of Ice Sheets (CReSIS) - Unmanned Aerial System (UAS) operations  Greenberg, Stanley  W-220-S  Photographs of the IceCube Neutrino Observatory  Gutierrez, Carlos  Y-602-M/S  Frozen Planet  Hall, Brenda  G-082-M  Development of Quantitative Weathering Indicators in Proximal Alluvial Sediments to Assess Glacial Activity in the Rock Record  Hargreaves, Geoffrey  I-478-M  National Ice Core Laboratory (NICL) core-handling and data recording  Hernandez, Gonzalo  A-110-M/S  Austral high-latitude atmospheric dynamics  Huerta, Audrey  G-437-M  Byrd Glacier: Evidence for plateau collapse	Fritts, David	A-113-E	small-scale dynamics of the MLT on the Antarctic Peninsula with an existing MF radar and a new generation meteor radar at British
the McMurdo Dry Valleys, Antarctica  Gogineni, Prasad  I-188-M  Center for Remote Sensing of Ice Sheets (CReSIS) - ground radar and seismic operations  Gogineni, Prasad  I-189-M  Center for Remote Sensing of Ice Sheets (CReSIS) - Basler airborne radar survey  Gogineni, Prasad  I-185-M  Center for Remote Sensing of Ice Sheets (CReSIS) - Unmanned Aerial System (UAS) operations  Greenberg, Stanley  W-220-S  Photographs of the IceCube Neutrino Observatory  Gutierrez, Carlos  Y-602-M/S  Frozen Planet  Hall, Brenda  G-082-M  Development of Quantitative Weathering Indicators in Proximal Alluvial Sediments to Assess Glacial Activity in the Rock Record  Hargreaves, Geoffrey  I-478-M  National Ice Core Laboratory (NICL) core-handling and data recording  Hernandez, Gonzalo  A-110-M/S  Austral high-latitude atmospheric dynamics  Huerta, Audrey  G-437-M  Byrd Glacier: Evidence for plateau collapse	Garrott, Robert	B-009-M	environmental variability and individual heterogeneity in life-history tactics of a long-lived
Sheets (CReSIS) - ground radar and seismic operations  Gogineni, Prasad  I-189-M  Center for Remote Sensing of Ice Sheets (CReSIS) - Basler airborne radar survey  Gogineni, Prasad  I-185-M  Center for Remote Sensing of Ice Sheets (CReSIS) - Unmanned Aerial System (UAS) operations  Greenberg, Stanley  W-220-S  Photographs of the IceCube Neutrino Observatory  Gutierrez, Carlos  Y-602-M/S  Frozen Planet  Hall, Brenda  G-082-M  Development of Quantitative Weathering Indicators in Proximal Alluvial Sediments to Assess Glacial Activity in the Rock Record  Hargreaves, Geoffrey  I-478-M  National Ice Core Laboratory (NICL) core-handling and data recording  Hernandez, Gonzalo  A-110-M/S  Austral high-latitude atmospheric dynamics  Huerta, Audrey  G-437-M  Byrd Glacier: Evidence for plateau collapse	Gillies, John	G-167-M	
Sheets (CReSIS) - Basler airborne radar survey  Gogineni, Prasad  I-185-M  Center for Remote Sensing of Ice Sheets (CReSIS) - Unmanned Aerial System (UAS) operations  Greenberg, Stanley  W-220-S  Photographs of the IceCube Neutrino Observatory  Gutierrez, Carlos  Y-602-M/S  Frozen Planet  Hall, Brenda  G-082-M  Development of Quantitative Weathering Indicators in Proximal Alluvial Sediments to Assess Glacial Activity in the Rock Record  Hargreaves, Geoffrey  I-478-M  National Ice Core Laboratory (NICL) core-handling and data recording  Hernandez, Gonzalo  A-110-M/S  Austral high-latitude atmospheric dynamics  Huerta, Audrey  G-437-M  Byrd Glacier: Evidence for plateau collapse	Gogineni, Prasad	I-188-M	Sheets (CReSIS) - ground radar
Sheets (CReSIS) - Unmanned Aerial System (UAS) operations  Greenberg, Stanley  W-220-S  Photographs of the IceCube Neutrino Observatory  Gutierrez, Carlos  Y-602-M/S  Frozen Planet  Hall, Brenda  G-082-M  Development of Quantitative Weathering Indicators in Proximal Alluvial Sediments to Assess Glacial Activity in the Rock Record  Hargreaves, Geoffrey  I-478-M  National Ice Core Laboratory (NICL) core-handling and data recording  Hernandez, Gonzalo  A-110-M/S  Austral high-latitude atmospheric dynamics  Huerta, Audrey  G-437-M  Byrd Glacier: Evidence for plateau collapse	Gogineni, Prasad	I-189-M	Sheets (CReSIS) - Basler airborne
Reutrino Observatory  Gutierrez, Carlos  Y-602-M/S  Frozen Planet  Hall, Brenda  G-082-M  Development of Quantitative Weathering Indicators in Proximal Alluvial Sediments to Assess Glacial Activity in the Rock Record  Hargreaves, Geoffrey  I-478-M  National Ice Core Laboratory (NICL) core-handling and data recording  Hernandez, Gonzalo  A-110-M/S  Austral high-latitude atmospheric dynamics  Huerta, Audrey  G-437-M  Byrd Glacier: Evidence for plateau collapse	Gogineni, Prasad	I-185-M	Sheets (CReSIS) - Unmanned Aerial
Hall, Brenda  G-082-M  Development of Quantitative Weathering Indicators in Proximal Alluvial Sediments to Assess Glacial Activity in the Rock Record  Hargreaves, Geoffrey  I-478-M  National Ice Core Laboratory (NICL) core-handling and data recording  Hernandez, Gonzalo  A-110-M/S  Austral high-latitude atmospheric dynamics  Huerta, Audrey  G-437-M  Byrd Glacier: Evidence for plateau collapse	Greenberg, Stanley	W-220-S	* '
Weathering Indicators in Proximal Alluvial Sediments to Assess Glacial Activity in the Rock Record  Hargreaves, Geoffrey I-478-M National Ice Core Laboratory (NICL) core-handling and data recording  Hernandez, Gonzalo A-110-M/S Austral high-latitude atmospheric dynamics  Huerta, Audrey G-437-M Byrd Glacier: Evidence for plateau collapse	Gutierrez, Carlos	Y-602-M/S	Frozen Planet
core-handling and data recording  Hernandez, Gonzalo  A-110-M/S  Austral high-latitude atmospheric dynamics  Huerta, Audrey  G-437-M  Byrd Glacier: Evidence for plateau collapse	Hall, Brenda	G-082-M	Weathering Indicators in Proximal Alluvial Sediments to Assess Glacial
dynamics  Huerta, Audrey  G-437-M  Byrd Glacier: Evidence for plateau collapse	Hargreaves, Geoffrey	I-478-M	
collapse	Hernandez, Gonzalo	A-110-M/S	
Inan, Umran  A-108-S  A VLF beacon transmitter at South	Huerta, Audrey	G-437-M	· ·
	Inan, Umran	A-108-S	A VLF beacon transmitter at South

		Pole
		I UIC
Inan, Umran	A-336-P	ELF/VLF observation of whistler- mode waves, lightning discharge, and gamma-ray events from Palmer Station
Inan, Umran	A-327-N	ELF/VLF observation in the southern Pacific Ocean
Johns, Bjorn	T-295-M	UNAVCO GPS survey support
Joughin, Ian	I-157-M	IPY collaborative research: Constraining the mass balance deficit of the Amundsen Coast's glaciers
Karentz, Deneb	B-301-M	A graduate training program in Antarctica: Integrative biology and adaptation of antarctic marine organisms
Kemerait, Robert	G-078-M	Dry Valley seismic project
Kennicutt, Mahlon	B-518-M	Temporal variability in natural and anthropogenic disturbance of McMurdo Station
Kim, Stacy	B-174-M	Development of a remotely operated vehicle for under-ice research in polar environments
Kirschvink, Joseph	G-436-E	Collaborative Research: Upper Cretaceous-lower Paleocene strata from the James Ross Island region: Chemo-, Magneto-, and biomarker tests of intercontinental correlation and extinction hypotheses
Kovac, John	A-039-S	Collaborative Research: BICEP2 and SPUD - A search for inflation with degree-scale polarimetry from the South Pole
Kurbatov, Andrei	I-349-M	Collaborative Research: Exploring a 2 million-year-plus ice climate archive-Allan Hills blue ice area (2MBIA)
Kyle, Phillip	G-081-M	Mount Erebus Volcano Observatory III (MEVO III): Conduit processes and surveillance
LaBelle, James	A-128-S	Collaborative Research: Multi- instrument studies of auroral plasma radiation

Lazzara, Matt	O-283-M/S	Collaborative research: Antarctic Automatic Weather Station Program (AWS), 2007-2010
Lee, Richard	B-256-P	Role of dehydration and photoperiodism in preparing an Antarctic insect for the polar night
Lessard, Marc	A-105-M	Collaborative Research: Polar Experiment Network for Geospace Upper atmosphere Investigations (PENGUIn) - Advancing the vision for global studies
Linder, Chris	W-218-M	Raptor of the South
Lyons, W. Berry	B-420-M	Role of resource legacy on contemporary linkages between biodiversity and ecosystem processes in a cold desert ecosystem: The McMurdo Dry Valleys LTER program
MacPhee, Ross	G-170-E	Vertebrate paleontology of Livingston Island, South Shetlands, Antarctica
Manahan, Donal	B-301-M	A graduate training program in Antarctica: Integrative biology and adaptation of antarctic marine organisms
Martinson, Doug	O-241-L	SASSI Mooring Array in the Western Antarctic Peninsula
Martinson, Doug	B-021-L	Palmer Long Term Ecological Research (LTER): Looking back in time through marine ecosystem space, physical oceanography component
McKee, Anna	W-217-M	Ice Cores, Translucent Truths from the Antarctic Ice Sheet
Mende, Stephen	A-104-S	Antarctic auroral imaging
Millan, Robyn	A-144-M	Balloon Array for RBSP Relativistic Electron Losses (BARREL)
Mitchell, John	A-140-M	Balloon-borne Experiment with a Superconducting Spectrometer (BESS)
Morin, Paul	T-434-M	The Antarctic Geospatial Information Center: Collecting, creating,

		delivering and archiving for the community
Neill, Christopher	Y-609-P	IPY: Improving the public's understanding of polar research through hands-on fellowships for science journalists in the Arctic and Antarctic
Nitsche, Frank-Oliver	G-059-O	Cross-shelf troughs as indicators of ice sheet dynamics along the West Antarctic continental margin
Nowacek, Douglas P	B-249-N	Collaborative research: The ecological role of a poorly studied Antarctic krill predator, the humpback whale (Megaptera novaeangliae)
Nyblade, Andy	G-055-M	Collaborative Research: A broadband seismic experiment to image the lithosphere beneath the Gamburtsev Mountains, East Antarctica
Orsi, Alejandro H	O-403-O	Collaborative Research: Atmosphere-Ice-Ocean Interactions in the Eastern Ross Sea
Palo, Scott	A-284-S	Collaborative study of the Antarctic mesosphere and lower thermosphere
Parker, Timothy	T-299-M	IRIS/PASSCAL seismic support
Pettit, Erin	C-514-E/N	Collaborative Research in IPY: Abrupt Environmental Change in the Larsen Ice Shelf System, a Multi- disciplinary Approach Cryosphere and Oceans (LARISSA)
Priscu, John	B-422-M	The Role of Resource Legacy on Contemporary Linkages Between Biodiversity and Ecosystem Processes in a Cold Desert Ecosystem: The McMurdo Dry Valley LTER Program
Pryke, Clement	A-039-S	Collaborative Research: BICEP2 and SPUD - A search for inflation with degree-scale polarimetry from the South Pole
Saito, Mak	B-243-M	Comparative Genomic and Proteomic Survey of Major Antarctic

		Marine Phytoplankton: A Foundation for Polar Phytoplankton Genomics
Scambos, Theodore	C-514-E/N	Collaborative Research in IPY: Abrupt Environmental Change in the Larsen Ice Shelf System, a Multi- disciplinary Approach Cryosphere and Oceans (LARISSA)
Seo, Eun-Suk	A-137-M	Cosmic Ray Energetics And Mass (CREAM)
Simms, Alexander R	G-116-E	Constraining the deglaciation of the Antarctic Peninsula using OSL dated beach deposits
Sivjee, Gulamabas	A-129-S	Observation of upper-atmospheric energetics, dynamics, and long-term variations over South Pole Station
Skidmore, Mark	B-236-M	Biogeochemistry and geomicrobiology of Taylor Glacier basal ice
Soreghan, Gerilyn	G-082-M	Development of Quantitative Weathering Indicators in Proximal Alluvial Sediments to Assess Glacial Activity in the Rock Record
Sprintall, Janet	O-260-L	The Drake Passage high-density XBT/XCTD program
Steffen, Konrad	I-077-E	IPY: Stability of Larsen C Ice Shelf in a warming climate
Steinberg, Deborah	B-020-L/P	Palmer Long Term Ecological Research (LTER): Looking back in time through marine ecosystem space, zooplankton component
Stepp, Bill	A-145-M	NASA Long Duration Balloon (LDB) support program
Sweeney, Colm	0-214-L	Processes driving spatial and temporal variability of surface pCO2 in the Drake Passage
Szuberla, Curt	T-396-M	Operation and maintenance of a CTBT class infrasound array at Windless Bight
Taylor, Kendrick	I-477-M	Investigation of climate, ice dynamics, and biology using a deep ice core from the West Antarctic Ice Sheet

Taylor, Michael	A-119-S	Investigating wave-driven mesospheric dynamics over South Pole using an advanced mesospheric temperature mapper	
Torres, Joseph J	B-258-N	Collaborative research: Possible climate-induced change in the distribution of Pleuragramma antarcticum on the Western Antarctic Peninsula shelf	
Trivelpiece, Wayne	B-040-E	Penguins as monitors of the krill- centric Southern Ocean marine ecosystem	
Vernet, Maria	C-246-N	Title: Collaborative Research in IPY: Abrupt Environmental Change in the Larsen Ice Shelf System, a Multidisciplinary Approach-Marine Ecosystems	
Virginia, Ross	B-423-M	Role of resource legacy on contemporary linkages between biodiversity and ecosystem processes in a cold desert ecosystem: The McMurdo Dry Valley LTER program	
Wall, Diana	B-424-M	Role of resource legacy on contemporary linkages between biodiversity and ecosystem processes in a cold desert ecosystem: The McMurdo Dry Valley LTER program	
Warren, Stephen	C-516-M	Ocean surfaces on snowball Earth	
Wu, Norbert	Y-608-P	IPY: Poles Apart: Visual Documentation of the Marine Ecosystems of the Polar Regions	
Zesta, Eftyhia	A-357-M	South American Meridional B-Field Array (SAMBA): An American- Chilean chain	
G Return to Index			

#### Institution Index

C Return to Index		
nstitution 🔻	Event No.	Principal Investigator
Alabama Birmingham, University of	B-022-P	Amsler, Charles
Alaska Fairbanks, University of	C-514-E/N	Pettit, Erin
Alaska Fairbanks, University of	A-369-M	Bristow, William
Alaska Fairbanks, University of	T-396-M	Szuberla, Curt
Brigham Young University	B-321-M	Adams, Byron
California Berkeley, University of	I-347-M	Bay, Ryan
California Berkeley, University of	A-104-S	Mende, Stephen
California Institute of Technology	G-436-E	Kirschvink, Joseph
California Los Angeles, University of	A-357-M	Zesta, Eftyhia
California Santa Barbara, University of	G-116-E	Simms, Alexander
California Santa Cruz, University of	B-232-M	Costa, Daniel
Chicago, University of	A-039-S	Pryke, Clement
Chicago, University of	A-370-S	Carlstrom, John
Chicago, University of	A-379-S	Carlstrom, John
Colorado Boulder, University of	I-077-E	Steffen, Konrad
Colorado Boulder, University of	A-284-S	Palo, Scott
Colorado Boulder, University of	C-514-E/N	Scambos, Theodore
Colorado Boulder, University of	O-400-M	Cassano, John
Colorado State University	B-424-M	Wall, Diana
Columbia Scientific Balloon Facility	A-145-M	Stepp, Bill
Columbia University	O-241-L	Martinson, Doug
Columbia University	B-021-L	Martinson, Doug
Columbia University	G-059-O	Nitsche, Frank-Oliver
Dartmouth College	A-128-S	LaBelle, James



# Project Indexes

Find information about current USAP projects using the principal investigator, event number station, and other indexes.



## **Project Web Sites**

Find more information about USAP projects by viewing individual project web sites.

- Home Page
- Station Schedules
- Air Operations
- Staffed Field Camps
- Event Numbering System

Dartmouth College	A-144-M	Millan, Robyn
Dartmouth College	B-423-M	Virginia, Ross
Delaware, University of	A-333-S	Evenson, Paul
Delaware, University of	A-120-M	Bieber, John
Delaware, University of	A-120-M	Evenson, Paul
Delaware, University of	A-118-S	Evenson, Paul
Desert Research Institute	G-167-M	Gillies, John
Desert Research Institute	I-477-M	Taylor, Kendrick
Duke University	B-249-N	Nowacek, Douglas
Embry Riddle Aeronautical University	A-129-S	Sivjee, Gulamabas
H.T. Harvey & Associates	B-031-M	Ainley, David
Hamilton College	C-515-N	Domack, Eugene
Harvard University	A-039-S	Kovac, John
Illinois Chicago, University of	B-426-M	Doran, Peter
Kansas Lawrence, University of	A-123-S	Besson, Dave
Kansas Lawrence, University of	I-189-M	Gogineni, Prasad
Kansas Lawrence, University of	I-188-M	Gogineni, Prasad
Kansas Lawrence, University of	I-185-M	Gogineni, Prasad
Marine Biological Laboratory (MBL)	Y-609-P	Neill, Christopher
Maryland, University of	A-137-M	Seo, Eun-Suk
Miami University	B-256-P	Lee, Richard
Minnesota, University of	T-434-M	Morin, Paul
Montana State University Bozeman	B-422-M	Priscu, John
Montana State University Bozeman	B-009-M	Garrott, Robert
Montana State University Bozeman	B-236-M	Skidmore, Mark
Montana State University Bozeman	B-046-M	Foreman, Christine
National Aeronautics and Space Administration	C-407-M	Bindschadler, Robert
National Aeronautics and Space Administration	T-966-M	Comberiate, Mike
National Aeronautics and Space Administration	A-140-M	Mitchell, John
		L

National Oceanic and Atmospheric Administration	B-040-E	Trivelpiece, Wayne
National Oceanic and Atmospheric Administration	O-257-S	Butler, James
National Oceanic and Atmospheric Administration	O-214-L	Sweeney, Colm
New Hampshire, University of	A-105-M	Lessard, Marc
New Mexico Institute of Mining and Technology	G-081-M	Kyle, Phillip
Northwest Research Associates, Inc.	A-113-E	Fritts, David
Ohio State University	B-420-M	Lyons, W. Berry
Pennsylvania State University	I-168-M	Alley, Richard
Pennsylvania State University	G-055-M	Nyblade, Andy
Polar Oceans Research Group	B-013-L/P	Fraser, Bill
Portland State University	B-425-M	Fountain, Andrew
Princeton University	G-070-M	Bender, Michael
Rice University	G-083-O	Anderson, John
San Francisco State University	B-305-M	Carpenter, Edward
San Francisco, University of	B-301-M	Karentz, Deneb
San Jose State University	B-174-M	Kim, Stacy
Scripps Institution of Oceanography	O-260-L	Sprintall, Janet
Scripps Institution of Oceanography	C-246-N	Vernet, Maria
SETI Institute, Center for the Study of Life in the Universe	G-441-M	Andersen, Dale
South Carolina, University of	G-432-E	Barbeau, David
South Florida, University of	B-258-N	Torres, Joseph
Southern California, University of	B-301-M	Manahan, Donal
Stanford University	A-336-P	Inan, Umran
Stanford University	A-327-N	Inan, Umran
Stanford University	A-108-S	Inan, Umran
Texas A & M University	B-017-M	Davis, Randall
Texas A & M University	B-518-M	Kennicutt, Mahlon
Texas A & M University	O-403-O	Orsi, Alejandro

Texas Austin, University of	G-098-M	Blankenship, Donald
The University of Maine	I-349-M	Kurbatov, Andrei
The University of Maine	G-082-M	Hall, Brenda
UNAVCO	T-295-M	Johns, Bjorn
United States Air Force	G-078-M	Kemerait, Robert
United States Geological Survey	I-478-M	Hargreaves, Geoffrey
University Corporation for Atmospheric Research, UCAR/NCAR	O-363-M	Cohn, Stephen
Utah State University	A-119-S	Taylor, Michael
Virginia Institute of Marine Sciences	B-020-L/P	Steinberg, Deborah
Washington, University of	I-157-M	Conway, Howard
Washington, University of	I-157-M	Joughin, lan
Washington, University of	A-110-M/S	Hernandez, Gonzalo
Washington, University of	C-516-M	Warren, Stephen
Wisconsin Madison, University of	O-283-M/S	Lazzara, Matt
Woods Hole Oceanographic Institution	B-243-M	Saito, Mak
Woods Hole Oceanographic Institution	O-288-L/N	Buesseler, Kenneth
Wyoming, University of	O-131-M	Deshler, Terry

C Return to Index

#### **Event Number Index**

© Return to Index			
Root No. ▼	Event No.	Principal Investigator	
009	B-009-M	Garrott, Robert	
013	B-013-L/P	Fraser, Bill	
017	B-017-M	Davis, Randall	
020	B-020-L/P	Steinberg, Deborah	
021	B-021-L	Martinson, Doug	
022	B-022-P	Amsler, Charles	
031	B-031-M	Ainley, David	
034	B-034-E/M	Emslie, Steven	
039	A-039-S	Kovac, John	
039	A-039-S	Pryke, Clement	
040	B-040-E	Trivelpiece, Wayne	
046	B-046-M	Foreman, Christine	
055	G-055-M	Nyblade, Andy	
059	G-059-O	Nitsche, Frank-Oliver	
070	G-070-M	Bender, Michael	
077	I-077-E	Steffen, Konrad	
078	G-078-M	Kemerait, Robert	
081	G-081-M	Kyle, Phillip	
082	G-082-M	Hall, Brenda	
082	G-082-M	Soreghan, Gerilyn	
083	G-083-O	Anderson, John	
098	G-098-M	Blankenship, Donald	
104	A-104-S	Mende, Stephen	
105	A-105-M	Lessard, Marc	



# Project Indexes

Find information about current USAP projects using the principal investigator, event number station, and other indexes.



## **Project Web Sites**

Find more information about USAP projects by viewing individual project web sites.

- Home Page
- Station Schedules
- Air Operations
- Staffed Field Camps
- Event Numbering System

108	A-108-S	Inan, Umran
110	A-110-M/S	Hernandez, Gonzalo
113	A-113-E	Fritts, David
116	G-116-E	Simms, Alexander
118	A-118-S	Evenson, Paul
119	A-119-S	Taylor, Michael
120	A-120-M	Bieber, John
120	A-120-M	Evenson, Paul
123	A-123-S	Besson, Dave
128	A-128-S	LaBelle, James
129	A-129-S	Sivjee, Gulamabas
131	O-131-M	Deshler, Terry
137	A-137-M	Seo, Eun-Suk
140	A-140-M	Mitchell, John
144	A-144-M	Millan, Robyn
145	A-145-M	Stepp, Bill
157	I-157-M	Conway, Howard
157	I-157-M	Joughin, Ian
167	G-167-M	Gillies, John
168	I-168-M	Alley, Richard
170	G-170-E	MacPhee, Ross
174	B-174-M	Kim, Stacy
185	I-185-M	Gogineni, Prasad
188	I-188-M	Gogineni, Prasad
189	I-189-M	Gogineni, Prasad
214	O-214-L	Sweeney, Colm
217	W-217-M	McKee, Anna
218	W-218-M	Linder, Chris
219	W-219-M	Engler, Elise
220	W-220-S	Greenberg, Stanley
232	B-232-M	Costa, Daniel

236	B-236-M	Skidmore, Mark
241	O-241-L	Martinson, Doug
243	B-243-M	Saito, Mak
246	C-246-N	Vernet, Maria
249	B-249-N	Nowacek, Douglas
256	B-256-P	Lee, Richard
257	O-257-S	Butler, James
258	B-258-N	Torres, Joseph
260	O-260-L	Sprintall, Janet
283	O-283-M/S	Lazzara, Matt
284	A-284-S	Palo, Scott
288	O-288-L/N	Buesseler, Kenneth
295	T-295-M	Johns, Bjorn
299	T-299-M	Parker, Timothy
301	B-301-M	Karentz, Deneb
301	B-301-M	Manahan, Donal
305	B-305-M	Carpenter, Edward
321	B-321-M	Adams, Byron
327	A-327-N	Inan, Umran
333	A-333-S	Evenson, Paul
336	A-336-P	Inan, Umran
347	I-347-M	Bay, Ryan
349	I-349-M	Kurbatov, Andrei
357	A-357-M	Zesta, Eftyhia
363	O-363-M	Cohn, Stephen
369	A-369-M	Bristow, William
370	A-370-S	Carlstrom, John
379	A-379-S	Carlstrom, John
396	T-396-M	Szuberla, Curt
400	O-400-M	Cassano, John
403	O-403-O	Orsi, Alejandro

407	C-407-M	Bindschadler, Robert
420	B-420-M	Lyons, W. Berry
422	B-422-M	Priscu, John
423	B-423-M	Virginia, Ross
424	B-424-M	Wall, Diana
425	B-425-M	Fountain, Andrew
426	B-426-M	Doran, Peter
432	G-432-E	Barbeau, David
434	T-434-M	Morin, Paul
436	G-436-E	Kirschvink, Joseph
437	G-437-M	Huerta, Audrey
441	G-441-M	Andersen, Dale
477	I-477-M	Taylor, Kendrick
478	I-478-M	Hargreaves, Geoffrey
514	C-514-E/N	Pettit, Erin
514	C-514-E/N	Scambos, Theodore
515	C-515-N	Balco, Gregory
515	C-515-N	Domack, Eugene
516	C-516-M	Warren, Stephen
518	B-518-M	Kennicutt, Mahlon
602	Y-602-M/S	Gutierrez, Carlos
608	Y-608-P	Wu, Norbert
609	Y-609-P	Neill, Christopher
966	T-966-M	Comberiate, Mike
(		

C Return to Index

#### **Deploying Team Members Index**

G Return to Index		
Team Members ▼	Event No.	Principal Investigator
Aboltins, Derek	A-370-S	John Carlstrom
Abreau, Neyda	G-058-M	
Achberger, Amanda	B-236-M	Mark Skidmore
Adams, Byron	B-424-M	Diana Wall
Ahn, Hoseok	A-137-M	Eun-Suk Seo
Aikin, Randol	A-039-S	John Kovac
Aird, Ken	A-379-S	John Carlstrom
Aitchison, John	Y-602-M/S	Carlos Gutierrez
Albershardt, Lou	T-350-M	
Allan, Douglas	Y-602-M/S	Carlos Gutierrez
Alpert, Alice	B-045-L/P	
Altrichter, Adam	B-023-M	
Amandusson, Sarah	A-333-S	Paul Evenson
Amsler, Margaret	B-022-P	Charles Amsler
Anandakrishnan, Sridhar	I-188-M	Prasad Gogineni
Anandakrishnan, Sridhar	G-079-M	
Andeen, Karen	A-333-S	Paul Evenson
Anderson, Brett	A-144-M	Robyn Millan
Anderson, Doug	Y-602-M/S	Carlos Gutierrez
Anderson, Drew	A-273-O	
Anderson, John	G-083-O	John B. Anderson
Ashford, Julian R	B-258-N	Joseph J Torres
Asplund, Walter	T-966-M	Mike Comberiate
Aster, Rick	G-079-M	



# Project Indexes

Find information about current USAP projects using the principal investigator, event number station, and other indexes.



## **Project Web Sites**

Find more information about USAP projects by viewing individual project web sites.

- Home Page
- Station Schedules
- Air Operations
- Staffed Field Camps
- Event Numbering System

Attenborough, Sir David	Y-602-M/S	Carlos Gutierrez
Attwood, Misty	A-333-S	Paul Evenson
Auer, Ralf	A-333-S	Paul Evenson
Azeem, S.	A-129-S	Gulamabas Sivjee
Baggenstos, Daniel	I-169-M	
Bagshaw, Elizabeth	B-425-M	Andrew Fountain
Bailard, Jennifer	B-423-M	Ross Virginia
Baker, Bill	B-022-P	Charles Amsler
Ball, Rebecca	B-423-M	Ross Virginia
Banks, Maria	I-477-M	Kendrick Taylor
Banta, John	I-477-M	Kendrick Taylor
Baran, Leslie	O-131-M	Terry Deshler
Barbeau, David	G-432-E	David L. Barbeau
Barlow, Stephen	A-110-M/S	Gonzalo Hernandez
Barnet, Steven	A-333-S	Paul Evenson
Basagic, Hassan	B-425-M	Andrew Fountain
Bauska, Thomas	I-477-M	Kendrick Taylor
Bay, Ryan	I-347-M	Ryan Bay
Bay, Ryan	A-333-S	Paul Evenson
Bazo Alba, Jose Luis	A-333-S	Paul Evenson
Beange, Alexander	A-145-M	Bill Stepp
Bechet, Sabrina	A-333-S	Paul Evenson
Becker, Michael	B-421-M	
Beem, Lucas	I-345-M	
Behar, Alberto	C-407-M	Robert Bindschadler
Bencivengo, Brian	I-478-M	Geoffrey Hargreaves
Dankan Miskad	A-145-M	Bill Stepp
Benham, Michael		
Benischek, Benjamin	A-333-S	Paul Evenson
		Paul Evenson  John Carlstrom
Benischek, Benjamin	A-333-S	

Bernard, Kim	B-020-L/P	Deborah Steinberg
Bertrand, Erin	B-243-M	Mak Saito
Besson, Dave	A-123-S	Dave Besson
Besson, David	A-333-S	Paul Evenson
Blum, Jennifer	B-013-L/P	Bill Fraser
Bocconcelli, Alessandro	B-249-N	Douglas P Nowacek
Bock, Jamie	A-039-S	John Kovac
Boichu, Marie	G-081-M	Phillip Kyle
Boldt, Brandon	G-070-M	Michael Bender
Bonifacie, Magali	G-436-E	Joseph Kirschvink
Bontognali, Tomaso	G-436-E	Joseph Kirschvink
Boon, Rebecca	I-188-M	Prasad Gogineni
Boone, Dries	C-515-N	Eugene Domack
Boris, Mark	G-078-M	Robert Kemerait
Bortolotto, Erica	B-258-N	Joseph J Torres
Bowker, Nathan	A-333-S	Paul Evenson
Brachfeld, Stefanie	C-515-N	Eugene Domack
Braddock, Peter	G-079-M	
Bradford, Charles	T-927-M	
Bradley-Cook, Julia	B-423-M	Ross Virginia
Brandt, Richard	C-516-M	Stephen Warren
Brasfield, Paul	A-145-M	Bill Stepp
Braucher, Jeffrey	G-079-M	
Brevik, Justus	A-039-S	John Kovac
Brissac, Isabelle	B-174-M	Stacy Kim
Broadbent, Heather	B-258-N	Joseph J Torres
Brox, Tim	B-236-M	Mark Skidmore
Brunk, Michael	G-078-M	Robert Kemerait
Buchinger, Nicholas	A-333-S	Paul Evenson
Buitendyk, Willem	B-017-M	Randall Davis
Bunch, Nicholas	A-128-S	James LaBelle

Bunt, Malcolm	A-145-M	Bill Stepp
Burghart, Scott	B-258-N	Joseph J Torres
Burns, Jennifer	B-232-M	Daniel Costa
Burns, Robert	I-185-M	Prasad Gogineni
Byrd, Don	T-396-M	Curt Szuberla
Caldwell, Ryan	Y-608-P	Norbert Wu
Canon, Scott	Y-609-P	Christopher Neill
Cape, Mattias	C-246-N	Maria Vernet
Carns, Regina	C-516-M	Stephen Warren
Carpenter, Chad	A-333-S	Paul Evenson
Carpenter, Kevan	A-105-M	Marc Lessard
Carroll, Dustin	B-174-M	Stacy Kim
Casanovas-Garcia, Paula	B-044-E	
Casassa, Gino	I-077-E	Konrad Steffen
Cass, Christine	B-258-N	Joseph J Torres
Cassano, John	O-400-M	John Cassano
Cassidy, Patrick	T-350-M	
Castendyk, Devin	B-420-M	W. Berry Lyons
Cathey, Jr., Henry	A-145-M	Bill Stepp
Cazenave, Francois	B-174-M	Stacy Kim
Chaplin, Gerard	O-313-N	
Chaput, Julien	G-079-M	
Chin, Yo	B-046-M	Christine Foreman
Chiuchiolo, Amy	B-422-M	John Priscu
Christianson, Knut	I-188-M	Prasad Gogineni
Christner, Brent	B-236-M	Mark Skidmore
Cimino, Megan	B-019-L/P	
Clark, Paul	O-403-O	Alejandro H Orsi
Coats, Larry	B-034-E/M	Steven D Emslie
Cohen, Jonathan	B-020-L/P	Deborah Steinberg

Coleman, Kaycee	B-019-L/P	
Comess, Max	A-144-M	Robyn Millan
Condon, Michael	T-927-M	
Connor, Judith	B-301-M	Donal Manahan
Constible, Juanita	B-256-P	Richard Lee
Conway, Thomas	O-214-L	Colm Sweeney
Coon, Clint	T-396-M	Curt Szuberla
Cotten, Rex	T-927-M	
Cox, Thomas	I-477-M	Kendrick Taylor
Coyac, Addie	B-021-L	Doug Martinson
Crawford, Thomas	A-379-S	John Carlstrom
Criscitiello, Alison	I-157-M	lan Joughin
Crites, Abigail	A-379-S	John Carlstrom
Cross, Michele	B-174-M	Stacy Kim
Cuce, Jason	B-022-P	Charles Amsler
Cullis, Patrick	O-257-S	James Butler
Curtis, Aaron	G-081-M	Phillip Kyle
Dahnert, Kristina	T-350-M	
Davidson, Seth	B-421-M	
Davila, Alfonso	G-441-M	Dale Andersen
Davis, Georgina	B-017-M	Randall Davis
Davis, lan	B-017-M	Randall Davis
Davis, Justin Tyler	G-432-E	David L. Barbeau
Day, Andrew	Y-608-P	Norbert Wu
Denef, Vincent	B-301-M	Donal Manahan
Denlinger, David	B-256-P	Richard Lee
Denny, Mark	B-301-M	Donal Manahan
Descamps, Freija	A-333-S	Paul Evenson
	D 250 N	Joseph J Torres
DeVries, Art	B-258-N	
DeVries, Art  Dickson, Jay	D-200-IN	Michael Wyatt

Disterhoft, Patrick	O-257-S	James Butler
Domack, Eugene	C-515-N	Eugene Domack
Donohue, Kathleen	O-313-N	
Donovan, William	I-185-M	Prasad Gogineni
Dowd, William	B-301-M	Donal Manahan
Dowdeswell, Julian	G-098-M	Donald Blankenship
Dowell, Charles	A-039-S	John Kovac
Doyle, Shawn	B-236-M	Mark Skidmore
Duling, Dennis	A-333-S	Paul Evenson
Dunham, NIcole	B-258-N	Joseph J Torres
Ebihara, Yusuke	A-111-M/S	
Echeverry, Gonzalo	G-098-M	Donald Blankenship
Elliott, Christopher	A-333-S	Paul Evenson
Enander, Jonas	A-333-S	Paul Evenson
Engler, Elise	W-219-M	Elise Engler
Escher, Sharon	O-313-N	
Euler, Sebastian	A-333-S	Paul Evenson
Eveland, Jeffery	B-023-M	
Fairbrother, Debora	A-145-M	Bill Stepp
Farrell, Edward	B-017-M	Randall Davis
Farrer, Jessica	B-009-M	Robert Garrott
Farry, Shawn	B-009-M	Robert Garrott
Fearing, Amy	O-313-N	
Fegyveresi, John	I-168-M	Richard Alley
Ferguson, Jason	B-258-N	Joseph J Torres
Fernandes, Vera	G-058-M	
Fernandez, Rodrigo	G-083-O	John B. Anderson
Ferris, David	T-350-M	
Feusals, Tom	A-333-S	Paul Evenson
Field, Chris	A-145-M	Bill Stepp
Filimonov, Kirill	A-333-S	Paul Evenson

Filippi, Roberto	C-514-E/N	Theodore Scambos
Firing, Yvonne	O-313-N	
Flagg, Marco	B-174-M	Stacy Kim
Flesher, Chris	B-211-M	
Forrest, Steve	B-044-E	
Fors, Erik	A-333-S	Paul Evenson
Fox, Brian	G-078-M	Robert Kemerait
Fox, Douglas	C-515-N	Eugene Domack
Fraser, Bill	B-258-N	Joseph J Torres
Frazier, Curtis	A-145-M	Bill Stepp
Frechette, Jedediah	G-081-M	Phillip Kyle
Friedlaender, Ari	B-249-N	Douglas P Nowacek
Fries, Marc	G-058-M	
Fuiman, Lee	B-017-M	Randall Davis
Gaas, Brian	B-019-L/P	
Garzio, Michael	B-019-L/P	
Gealy, James	A-105-M	Marc Lessard
George, Elizabeth	A-379-S	John Carlstrom
Geyer, Kevin	B-023-M	
Gibson, Dar	A-333-S	Paul Evenson
Gillies, John	G-167-M	John Gillies
Gils, Christian	A-333-S	Paul Evenson
Giltz, Sarah	B-020-L/P	Deborah Steinberg
Ginsberg, David	B-301-M	Donal Manahan
Gladstone, Laura	A-333-S	Paul Evenson
Glowacki, David	A-333-S	Paul Evenson
Goetz, Kim	B-232-M	Daniel Costa
Golden, Daniel	A-108-S	Umran Inan
Gooseff, Michael	B-023-M	
Gorman, Kristin	B-013-L/P	Bill Fraser

Gorman, Kristin	B-258-N	Joseph J Torres
Grange, Laura	C-246-N	Maria Vernet
Grant, Darren	A-333-S	Paul Evenson
Greenbaum, Jamin	G-098-M	Donald Blankenship
Greenberg, Stanley	W-220-S	Stanley Greenberg
Gregg, Gerald	A-145-M	Bill Stepp
Gross, Benjamin	T-350-M	
Gruber, Eva	B-034-E/M	Steven D Emslie
Gulati, Shilpa	B-211-M	
Gunderson, Troy	B-305-M	Edward Carpenter
Hackett, Brian	Y-608-P	Norbert Wu
Haggart, James	G-436-E	Joseph Kirschvink
Hale, Richard	I-185-M	Prasad Gogineni
Halpin, Patrick	B-249-N	Douglas P Nowacek
Ham, Tom	A-333-S	Paul Evenson
Hamilton, Darrell	A-333-S	Paul Evenson
Hammerstrom, Kamille	B-174-M	Stacy Kim
Hams, Thomas	A-140-M	John Mitchell
Hannaford, Terry	A-333-S	Paul Evenson
Hansen, Samantha	G-079-M	
Hansen, Samantha	G-055-M	Andy Nyblade
Hanson, Paul	B-426-M	Peter Doran
Haran, Terence	C-514-E/N	Theodore Scambos
Harrison, Christopher	G-081-M	Phillip Kyle
Haskins, Tina	B-019-L/P	
Haugen, James	A-333-S	Paul Evenson
Hawes, lan	G-441-M	Dale Andersen
Hays, Jack	A-145-M	Bill Stepp
Hazen, Elliott	B-249-N	Douglas P Nowacek
Head, James		Michael Wyatt
Heckler, Greg	T-966-M	Mike Comberiate

Heirman, Katrien	C-515-N	Eugene Domack
Heldmann, Jennifer	B-302-M	
Hemming, Sidney	G-432-E	David L. Barbeau
Henry, Lara V.	B-258-N	Joseph J Torres
Hernandez, Gonzalo	A-110-M/S	Gonzalo Hernandez
Herried, Bradley	T-434-M	Paul Morin
Herrmann, Paul	O-400-M	John Cassano
Higgins, John	I-349-M	Andrei Kurbatov
Hill, Gary	A-333-S	Paul Evenson
Hines, Barry	A-379-S	John Carlstrom
Hjelmsten, Rickard	A-333-S	Paul Evenson
Hobby, David	O-400-M	John Cassano
Hocking, Anna M.	A-113-E	David Fritts
Hocking, Wayne K.	A-113-E	David Fritts
Hoffman, Jeffrey	B-243-M	Mak Saito
Hofmann, Eileen E	B-258-N	Joseph J Torres
Hogan, Bart	B-211-M	
Hogg, Ian	B-321-M	Byron J Adams
Holloway, Daniel	O-313-N	
Holly, Lance	I-185-M	Prasad Gogineni
Holt, John	G-098-M	Donald Blankenship
Holzapfel, Bill	A-379-S	John Carlstrom
Honig, David	C-246-N	Maria Vernet
Hothem, Larry	G-079-M	
Hrubes, James	A-379-S	John Carlstrom
Hudson, Erica	B-258-N	Joseph J Torres
Huerta, Audrey	G-079-M	
Huerta, Audrey	G-437-M	Audrey Huerta
Hughes, Timothy	A-379-S	John Carlstrom
Hummon, Julia	O-317-L/N	
Humphrey, Jim	A-145-M	Bill Stepp

Hunter, Chadden	Y-602-M/S	Carlos Gutierrez
Hutchings, Thomas	A-333-S	Paul Evenson
Huybers, Kathleen	I-477-M	Kendrick Taylor
Hyde, Larry	B-518-M	Mahlon Kennicutt
Hynek, Brian	G-058-M	
Ishihara, Aya	A-333-S	Paul Evenson
Ishman, Scott	C-515-N	Eugene Domack
Jacobsen, John	A-333-S	Paul Evenson
Jakel, Samantha	A-273-O	
Janches, Diego	A-113-E	David Fritts
Jaynes, Allison	A-105-M	Marc Lessard
Jeffs, Kathryn	Y-602-M/S	Carlos Gutierrez
Jenouvrier, Stephanie	B-031-M	David Ainley
Jeong, Sun Mi	C-515-N	Eugene Domack
Jero, Kyle	A-273-O	
Jin, George	A-108-S	Umran Inan
Johnson, Jay	T-350-M	
Johnson, Phillip	A-333-S	Paul Evenson
Jones, Laura	G-081-M	Phillip Kyle
Kahl, Leonard	B-019-L/P	
Kalin, Jonas	A-333-S	Paul Evenson
Kammerer, Melissa	G-081-M	Phillip Kyle
Kanao, Masaki	G-055-M	Andy Nyblade
Karg, Timo	A-333-S	Paul Evenson
Karner, James	G-058-M	
Kaufman, Jonathan	A-039-S	John Kovac
Kawarasaki, Yuta	B-256-P	Richard Lee
Keledjian, Amanda	B-045-L/P	
Kelem, Michael	Y-602-M/S	Carlos Gutierrez
Keller, Lindsay	G-058-M	

Kempf, Scott	G-098-M	Donald Blankenship
Kerber, Laura		Michael Wyatt
Kernebone, Peter	O-400-M	John Cassano
Keshmiri, Shah	I-185-M	Prasad Gogineni
Keys, Harry	G-081-M	Phillip Kyle
Kilduff, James	B-046-M	Christine Foreman
Kim, Hae-Chol	B-518-M	Mahlon Kennicutt
Kim, Stacy	B-174-M	Stacy Kim
Kirshner, Alexandra	G-083-O	John B. Anderson
Kislat, Fabian	A-333-S	Paul Evenson
Klein, Andrew	B-518-M	Mahlon Kennicutt
Klein, Spencer	A-127-M	
Knippenberg, Lindsay	B-236-M	Mark Skidmore
Koch, Joshua	B-421-M	
Koffman, Bess	I-477-M	Kendrick Taylor
Kolanoski, Hermann	A-333-S	Paul Evenson
Koplan, Renee	B-040-E	Wayne Trivelpiece
Koskinen, David	A-333-S	Paul Evenson
Kovac, John	A-039-S	John Kovac
Kowalewski, Doug	G-070-M	Michael Bender
Krasberg, Mark	A-333-S	Paul Evenson
Kravchenko, Ilya	A-333-S	Paul Evenson
Kravchenko, Ilya	A-123-S	Dave Besson
Kroll, Goesta	A-333-S	Paul Evenson
Kulin, Robb	T-350-M	
Lacelle, Denis	B-302-M	
Laitsch, Denise	A-333-S	Paul Evenson
Lamanna, Matthew	G-170-E	Ross MacPhee
Lamp, Jennifer	G-070-M	Michael Bender
Larsen, Elise	B-044-E	
LaRue, Michelle	T-434-M	Paul Morin

Laundrie, Andrew	A-333-S	Paul Evenson
Lavoie, Caroline	C-515-N	Eugene Domack
Lawson, Kathleen	T-396-M	Curt Szuberla
Lebar, Don	T-350-M	
Lee, James	I-169-M	
Lee, Jimmy	B-301-M	Donal Manahan
Lee, Moo Hyun	A-137-M	Eun-Suk Seo
Lee, Sang Eun	A-137-M	Eun-Suk Seo
Lefens, Mark S.	B-258-N	Joseph J Torres
Lehigh, Keith	I-189-M	Prasad Gogineni
Leichter, James	B-301-M	Donal Manahan
Leitch, Erik	A-379-S	John Carlstrom
LeMoigne, Nicolas	G-079-M	
Leppo, Damien	G-078-M	Robert Kemerait
Lescroel, Amelie	B-031-M	David Ainley
Leuschen, Carlton	I-189-M	Prasad Gogineni
Leventer, Amy	C-515-N	Eugene Domack
Lewis, Cameron	I-157-M	lan Joughin
Liang, Xinqing	A-144-M	Robyn Millan
Linder, Chris	W-218-M	Chris Linder
Lindsley, Amy	B-040-E	Wayne Trivelpiece
Linfield, Mark	Y-602-M/S	Carlos Gutierrez
Liu, XiaoDong	B-034-E/M	Steven D Emslie
Lloyd, Andrew	G-055-M	Andy Nyblade
Logan, Nickolas	O-400-M	John Cassano
Logan, Nickolas	O-400-M	John Cassano
Lough, Amanda	G-055-M	Andy Nyblade
Luberda, Stephanie	O-131-M	Terry Deshler
Lueker, Martin	A-379-S	John Carlstrom
Lunau, Mirko		
	B-045-L/P	

Makida, Yasuhiro	A-140-M	John Mitchell
Malinine, Alexandre	A-137-M	Eun-Suk Seo
Malolepszy, Ziggy	T-434-M	Paul Morin
Manahan, Donal	B-301-M	Donal Manahan
Mankoff, Harriet	O-214-L	Colm Sweeney
Mannas, Jen	B-009-M	Robert Garrott
Marinova, Margarita	B-302-M	
Marra, Kristen	G-082-M	Gerilyn Soreghan
Marriott, Duncan	T-396-M	Curt Szuberla
Martinez, Eloy	B-258-N	Joseph J Torres
Maruyama, Reina	A-333-S	Paul Evenson
Maschek, John	B-022-P	Charles Amsler
Maslanik, James	O-400-M	John Cassano
Masters, Otto	A-145-M	Bill Stepp
Matney, Anders	O-214-L	Colm Sweeney
Matt, Terry	A-333-S	Paul Evenson
Matthews, Jaret	C-407-M	Robert Bindschadler
McBrearty, Rob	G-079-M	
McCabe, Nathan	A-145-M	Bill Stepp
McCarthy, Forrest	G-437-M	Audrey Huerta
McCarthy, Michael	A-110-M/S	Gonzalo Hernandez
McCarthy, Michael	A-144-M	Robyn Millan
McCormick, Michael	C-246-N	Maria Vernet
McCormick, William	A-333-S	Paul Evenson
McDowell, Ruth	B-022-P	Charles Amsler
McEwen, Donald	A-129-S	Gulamabas Sivjee
McGaw, David	A-144-M	Robyn Millan
McGuire, Paul	A-333-S	Paul Evenson
McKay, Christopher	B-302-M	
McKee, Anna		Anna McKee

McMahon, Jeffrey	A-379-S	John Carlstrom
McPike, David	B-174-M	Stacy Kim
McQuaid, Jeff	B-243-M	Mak Saito
Medley, Brooke	I-157-M	lan Joughin
Mehl, Jared	A-379-S	John Carlstrom
Melville, Bob	A-111-M/S	
Melville, Bob	A-112-M	
Menze, Michael	B-258-N	Joseph J Torres
Miao, Bingkui	G-058-M	
Michaud, Alexander	B-422-M	John Priscu
Michaud, Luigi	B-420-M	W. Berry Lyons
Mikhalenko, Vladimir	C-514-E/N	Theodore Scambos
Millan, Robyn	A-144-M	Robyn Millan
Miller, Aileen	B-044-E	
Miller, Hugh	Y-602-M/S	Carlos Gutierrez
Miller, Pnina	T-299-M	Timothy Parker
Miller, Pnina	G-079-M	
Minzoni, Rebecca	G-083-O	John B. Anderson
Mitchell, John	A-140-M	John Mitchell
Mitchell, John	A-137-M	Eun-Suk Seo
Monday, Barbara	B-421-M	
Montross, Scott	B-236-M	Mark Skidmore
Moore, Curtis	A-333-S	Paul Evenson
Moran, Dawn	B-243-M	Mak Saito
Morgan, Gareth	G-070-M	Michael Bender
Morgan, Gareth	G-070-M	Michael Bender
Morgan, Nicholas	O-257-S	James Butler
Mortensen, Nicolai	T-350-M	
Mortensen, Nicolai	I-188-M	Prasad Gogineni
Morton, Elizabeth	T-350-M	
Murphy, Christin	B-258-N	Joseph J Torres

Murray, Alison	B-301-M	Donal Manahan
Murray, Timothy	A-333-S	Paul Evenson
Naudts, Lieven	C-515-N	Eugene Domack
Neff, Peter	I-477-M	Kendrick Taylor
Neilsen, Uffe	B-424-M	Diana Wall
Newberger, Tim	O-214-L	Colm Sweeney
Newcomb, Matthew	A-333-S	Paul Evenson
Nickling, William	G-167-M	John Gillies
Niederberger, Thomas	B-305-M	Edward Carpenter
Nilsson, Anders	A-333-S	Paul Evenson
Nitsche, Frank	G-059-O	Frank-Oliver Nitsche
Noble, Abigail	B-243-M	Mak Saito
Nordin, Christian	A-333-S	Paul Evenson
Nowacek, Doug	B-249-N	Douglas P Nowacek
Nyblade, Andy	G-079-M	
Nylen, Thomas	G-079-M	
O'Hara, Casey	A-333-S	Paul Evenson
Obryk, Maciej	B-426-M	Peter Doran
Odrowski, Sirin	A-333-S	Paul Evenson
Ogburn, Walter	A-039-S	John Kovac
Ogden, Fred	B-420-M	W. Berry Lyons
Okal, Marianne	T-295-M	Bjorn Johns
Olech, James	B-426-M	Peter Doran
Oppenheimer, Clive	G-081-M	Phillip Kyle
Orfanon, Jason	Y-609-P	Christopher Neill
Orlando, Angiola	A-039-S	John Kovac
Orsi, Alejandro	O-403-O	Alejandro H Orsi
Orsi, Anais	I-477-M	Kendrick Taylor
Osburn, Glenn	G-055-M	Andy Nyblade
Owens, Stephanie	O-288-L/N	Kenneth O Buesseler
Padin, Stephen	A-379-S	John Carlstrom

Palmer, Terence	B-518-M	Mahlon Kennicutt
Parisel, Camille	A-333-S	Paul Evenson
Park, Sarah	C-515-N	Eugene Domack
Parker, Alexander	B-305-M	Edward Carpenter
Parker, Melanie	B-258-N	Joseph J Torres
Parris, Richard	A-369-M	William Bristow
Patterson, Michael	A-333-S	Paul Evenson
Patterson, William	B-034-E/M	Steven D Emslie
Pautet, Pierre-Dominique	A-119-S	Michael Taylor
Pearson, Linnea	B-232-M	Daniel Costa
Peavey, Lindsey	B-249-N	Douglas P Nowacek
Pellinen, Brent	T-434-M	Paul Morin
Pennycook, Jean	B-031-M	David Ainley
Perez Lara, Juan	A-145-M	Bill Stepp
Peters, Leo	I-188-M	Prasad Gogineni
Pettit, Joe	T-295-M	Bjorn Johns
Pickering, Brett C	B-258-N	Joseph J Torres
Pierce, Elizabeth Lane	G-432-E	David L. Barbeau
Pike, Steve	O-288-L/N	Kenneth O Buesseler
Piwowarski, Thomas	A-333-S	Paul Evenson
Plagge, Tom	A-379-S	John Carlstrom
Poinar, Kristin	I-345-M	
Polishinski, Steven	T-350-M	
Pollard, Anne	B-031-M	David Ainley
Pomraning, Dale	C-407-M	Robert Bindschadler
Porter, Claire	T-434-M	Paul Morin
Posada-Swafford, Angela	Y-609-P	Christopher Neill
Potts, Nicholas	O-363-M	Stephen Cohn
Powell, Je'iame	I-189-M	Prasad Gogineni

Price, Rachel	B-211-M	
Pritchard, Andy	I-185-M	Prasad Gogineni
Read, Andrew	B-249-N	Douglas P Nowacek
Rees, Dan	Y-602-M/S	Carlos Gutierrez
Reguero, Marcelo	G-170-E	Ross MacPhee
Rhodes, Mike	O-214-L	Colm Sweeney
Richards, John	A-333-S	Paul Evenson
Richmond, Kristof	B-211-M	
Richter, Beau	B-017-M	Randall Davis
Richter, Steffen	A-039-S	John Kovac
Richter, Thomas	G-098-M	Donald Blankenship
Roberts, J.R.	G-079-M	
Roberts, Michael	G-437-M	Audrey Huerta
Robinson, Patrick	B-232-M	Daniel Costa
Robison, Amanda	A-144-M	Robyn Millan
Rodríguez Lagos, José	I-077-E	Konrad Steffen
Rodriguez-Morales, Fernando	I-189-M	Prasad Gogineni
Roe, Kimberly	C-515-N	Eugene Domack
Rogister, Yves	G-079-M	
Roop, Heidi	I-477-M	Kendrick Taylor
Rose, Paul	I-169-M	
Ross, Ronald	C-514-E/N	Theodore Scambos
Roth, James	A-333-S	Paul Evenson
Roussin, Trent	B-009-M	Robert Garrott
Royer, David	I-185-M	Prasad Gogineni
Ruck, Kate	B-020-L/P	Deborah Steinberg
Rush, Kurt	T-966-M	Mike Comberiate
Ryan, Loralee	B-422-M	John Priscu
Saito, Mak	B-243-M	Mak Saito
Salvatore, Mark		Michael Wyatt
Sandstrom, Perry	A-333-S	Paul Evenson

Santovito, Gianfranco	B-258-N	Joseph J Torres
Saxer, Iris	B-044-E	
Scambos, Ted	C-514-E/N	Theodore Scambos
Schaefer, Hinrich	I-169-M	
Schild, Kristin	I-349-M	Andrei Kurbatov
Schmitt, William	T-966-M	Mike Comberiate
Schoenrock, Kathryn	B-022-P	Charles Amsler
Schoepfer, Shane	G-436-E	Joseph Kirschvink
Schroeder, Dustin	G-098-M	Donald Blankenship
Schroeder, Nicole	O-283-M/S	Matt Lazzara
Schutt, John	G-058-M	-
Scordilis, Jean-Pierre	A-137-M	Eun-Suk Seo
Seo, Eun-Suk	A-137-M	Eun-Suk Seo
Sheehy, Chris	A-039-S	John Kovac
Sherrell, Robert	B-019-L/P	
Shirokoff, Erik	A-379-S	John Carlstrom
Siegel, Vickie	B-211-M	
Simmons, Beth	B-020-L/P	Deborah Steinberg
Simms, Alexander R	G-116-E	Alexander R Simms
Sinkola, Nickolas	T-927-M	
Sjunneskog, Maria	G-083-O	John B. Anderson
Skidmore, Mark	B-236-M	Mark Skidmore
Slovak, Mark	O-214-L	Colm Sweeney
Smalley, Bob	G-079-M	
Smaniotto, Rick	B-013-L/P	Bill Fraser
Smith, Craig	C-246-N	Maria Vernet
Smith, David	G-436-E	Joseph Kirschvink
Smith, Heidi	B-046-M	Christine Foreman
Smith, Mark	Y-602-M/S	Carlos Gutierrez
Smykla, Jerzy	B-034-E/M	Steven D Emslie
Sohm, Jill	B-305-M	Edward Carpenter

Somero, George	B-301-M	Donal Manahan
Soreghan, Gerilyn	G-082-M	Gerilyn Soreghan
Soundarapandian, Karthik	A-333-S	Paul Evenson
Souney Jr., Joseph	I-477-M	Kendrick Taylor
Sousa, James	O-313-N	
Sovie, Adia	B-009-M	Robert Garrott
Spaleta, Jeff	A-369-M	William Bristow
Spaulding, Nicole	I-349-M	Andrei Kurbatov
Stanish, Lee	B-421-M	
Stanton, Timothy	C-407-M	Robert Bindschadler
Stapf, Fritz	A-145-M	Bill Stepp
Stauffer, Glenn	B-009-M	Robert Garrott
Steger, Emma	B-211-M	
Stenzel, Maria	C-515-N	Eugene Domack
Sterner, Nathan	A-357-M	Eftyhia Zesta
Steven, Blaire	B-301-M	Donal Manahan
Stezelberger, Thorsten	A-127-M	
Stillinger, Andrew	A-112-M	
Stimpert, Alison	B-249-N	Douglas P Nowacek
Stockel, James	C-407-M	Robert Bindschadler
Stolp, Michael	G-078-M	Robert Kemerait
Stone, Bill	B-211-M	
Strahler, Erik	A-333-S	Paul Evenson
Strganac, Christopher	G-170-E	Ross MacPhee
Stumpf, Allison	G-082-M	Gerilyn Soreghan
Stutz, James	G-079-M	
Sudiwala, Rashmi	A-039-S	John Kovac
Sumner, Dawn	G-441-M	Dale Andersen
Suprenand, Paul	B-258-N	Joseph J Torres
•		
Swanson-Hysell, Nicholas	G-170-E	Ross MacPhee

	214-L	Colm Sweeney
Cusitator Frio	518-M	Mahlon Kennicutt
Switzer, Eric A-	379-S	John Carlstrom
Sylvain, Zachary Adam B-	424-M I	Diana Wall
Takacs-Vesbach, Cristina B-	023-M	
Taylor, Michael A-	119-S I	Michael Taylor
Teets, Nicholas B-	256-P	Richard Lee
Thoma, Mark A-	333-S	Paul Evenson
Thomas, Thomas A-	145 <b>-M</b>	Bill Stepp
Thompson, Ellen C-	514-E/N	Theodore Scambos
Thompson, Lonnie C-	514-E/N	Theodore Scambos
Tilbury, Graham A-	333-S	Paul Evenson
Tillinger, Debra Kate C-	514-E/N	Theodore Scambos
Tobin, Thomas G-	436-E	Joseph Kirschvink
Tom, Jonathan I-1	85-M	Prasad Gogineni
Torres, Joseph J B-	258-N .	Joseph J Torres
Tosi, Delia A-	333-S	Paul Evenson
Tracey, Karen O-	313-N	
Trivelpiece, Susan B-	040-E	Wayne Trivelpiece
Trivelpiece, Wayne B-	040-E	Wayne Trivelpiece
Truffer, Martin C-	407-M	Robert Bindschadler
Truffer, Martin C-	514-E/N	Theodore Scambos
Tulaczyk, Slawek I-3	45-M	
	249-N	Douglas P Nowacek
Tyson, Reny B-		Douglas I Howason
·	249-N I	Douglas P Nowacek
Vaage, Selina B-		
Vaage, Selina B- Valdes, James O-		Douglas P Nowacek
Vaage, Selina  Valdes, James  O-  Van Horn, David  B-	288-L/N I	Douglas P Nowacek
Vaage, Selina  Valdes, James  O-  Van Horn, David  B-  VandeRiet, Mark  O-	288-L/N I 023-M 257-S	Douglas P Nowacek  Kenneth O Buesseler
Vaage, Selina  Valdes, James  Van Horn, David  B-  VandeRiet, Mark  VanOverloop, Arne  A-	288-L/N   023-M   257-S   333-S	Douglas P Nowacek  Kenneth O Buesseler  James Butler

Venema, Bryan	A-110-M/S	Gonzalo Hernandez
Verhagen, Erik	A-333-S	Paul Evenson
Vernet, Maria	C-246-N	Maria Vernet
Vick, Trista	B-422-M	John Priscu
Vinbladh, Jimmy	A-333-S	Paul Evenson
Vinther, Bo	I-477-M	Kendrick Taylor
Voigt, Don	I-168-M	Richard Alley
Voigt, Don	I-188-M	Prasad Gogineni
Waldenmaier, Tilo	A-333-S	Paul Evenson
Waldher, Kara	A-333-S	Paul Evenson
Waldron, Margaret	B-045-L/P	
Walker, Kenneth	A-333-S	Paul Evenson
Waples, Danielle	B-249-N	Douglas P Nowacek
Ward, Collin	B-046-M	Christine Foreman
Ward, Peter	G-436-E	Joseph Kirschvink
Ware, Colin	B-249-N	Douglas P Nowacek
Warren, Stephen	C-516-M	Stephen Warren
Waszkiewicz, Michael	I-349-M	Andrei Kurbatov
Watanabe, Atsushi	G-055-M	Andy Nyblade
Watts, Randolph	O-313-N	
Weekley, Marc	O-257-S	James Butler
Weidner, George	O-283-M/S	Matt Lazzara
Welch, Kathy	B-420-M	W. Berry Lyons
Welhouse, Lee	O-283-M/S	Matt Lazzara
Wellner, Julia	C-515-N	Eugene Domack
Wendell, Edward	T-927-M	
Wendricks, Tony	T-350-M	
Wesche, Gary	I-189-M	Prasad Gogineni
Westgate, Andrew	B-249-N	Douglas P Nowacek
Weygand, James	A-357-M	Eftyhia Zesta
Whelchel, Bradley	A-333-S	Paul Evenson

White, Seth	G-079-M	
Whitehorn, Nathan	A-333-S	Paul Evenson
Whiteley, Daniel	B-045-L/P	
Wiederwohl, Christina	O-403-O	Alejandro H Orsi
Wiens, Doug	G-079-M	
Will, Alexis	B-040-E	Wayne Trivelpiece
Williams, David	B-017-M	Randall Davis
Williams, Terrie	B-017-M	Randall Davis
Williamson, Ross	A-379-S	John Carlstrom
Wilson, Corey	B-421-M	
Wilson, Jeffery	Y-602-M/S	Carlos Gutierrez
Wilson, Philip	A-039-S	John Kovac
Wipperfurth, Richard	A-333-S	Paul Evenson
Wipperfurth, Terri	A-333-S	Paul Evenson
Wisniewski, Paul	A-333-S	Paul Evenson
Withoff, David	T-396-M	Curt Szuberla
Wolter, Sonja	O-214-L	Colm Sweeney
Woods, Susan	B-040-E	Wayne Trivelpiece
Woodward, John	I-345-M	
Woschnagg, Kurt	A-333-S	Paul Evenson
Wray, Donald	A-333-S	Paul Evenson
Wright, Andrew	G-098-M	Donald Blankenship
Wu, Norb	Y-608-P	Norbert Wu
Yando, Karl	A-144-M	Robyn Millan
Yang, Jong Mann	A-137-M	Eun-Suk Seo
Yeager, Kirstie Lorene	B-013-L/P	Bill Fraser
Yeck, James	A-333-S	Paul Evenson
Yoo, Kyu-Chul	C-515-N	Eugene Domack
Yoshimura, Koji	A-140-M	John Mitchell
Young, Duncan	G-098-M	Donald Blankenship

Young, Robert	A-123-S	Dave Besson
Zagorodnov, Victor	C-514-E/N	Theodore Scambos
Zarzhitsky, Pavel	A-333-S	Paul Evenson
Zernick, Michael	A-333-S	Paul Evenson
Zhou, Meng	B-249-N	Douglas P Nowacek
Zhu, Yiwu	B-249-N	Douglas P Nowacek
Zimmerman, Melany	A-333-S	Paul Evenson
Zipkin, Elise	B-044-E	
Zoet, Lucas	I-188-M	Prasad Gogineni
Zook, Bob	B-174-M	Stacy Kim

C Return to Index

#### **USAP Program Index:**

Astrophysics and Geospace Sciences

C Return to Index		
Principal Investigator ▼	Event No.	Project Title
Besson, Dave	A-123-S	Neutrino Array Radio Calibration
Bieber, John	A-120-M	Cosmic ray observations at McMurdo Station
Bristow, William	A-369-M	Southpole (McMurdo) SuperDARN
Carlstrom, John	A-379-S	Cosmological Research with the 10- meter South Pole Telescope
Carlstrom, John	A-370-S	Science Coordination Office for Astrophysical Research in Antarctica (SCOARA-II)
Evenson, Paul	A-118-S	Element composition of high-energy solar particles
Evenson, Paul	A-120-M	Cosmic ray observations at McMurdo Station
Evenson, Paul	A-333-S	IceCube operations and maintenance
Fritts, David	A-113-E	Radar measurements of large- and small-scale dynamics of the MLT on the Antarctic Peninsula with an existing MF radar and a new generation meteor radar at British and Brazilian bases
Hernandez, Gonzalo	A-110-M/S	Austral high-latitude atmospheric dynamics
Inan, Umran	A-108-S	A VLF beacon transmitter at South Pole
Inan, Umran	A-336-P	ELF/VLF observation of whistler- mode waves, lightning discharge, and gamma-ray events from Palmer Station
Inan, Umran	A-327-N	ELF/VLF observation in the southern Pacific Ocean
Kovac, John	A-039-S	Collaborative Research: BICEP2 and



# Project Indexes

Find information about current USAP projects using the principal investigator, event number station, and other indexes.



### **Project Web Sites**

Find more information about USAP projects by viewing individual project web sites.

- Home Page
- Station Schedules
- Air Operations
- Staffed Field Camps
- Event Numbering System

		SPUD - A search for inflation with degree-scale polarimetry from the South Pole
LaBelle, James	A-128-S	Collaborative Research: Multi- instrument studies of auroral plasma radiation
Lessard, Marc	A-105-M	Collaborative Research: Polar Experiment Network for Geospace Upper atmosphere Investigations (PENGUIn) - Advancing the vision for global studies
Mende, Stephen	A-104-S	Antarctic auroral imaging
Millan, Robyn	A-144-M	Balloon Array for RBSP Relativistic Electron Losses (BARREL)
Mitchell, John	A-140-M	Balloon-borne Experiment with a Superconducting Spectrometer (BESS)
Palo, Scott	A-284-S	Collaborative study of the Antarctic mesosphere and lower thermosphere
Pryke, Clement	A-039-S	Collaborative Research: BICEP2 and SPUD - A search for inflation with degree-scale polarimetry from the South Pole
Seo, Eun-Suk	A-137-M	Cosmic Ray Energetics And Mass (CREAM)
Sivjee, Gulamabas	A-129-S	Observation of upper-atmospheric energetics, dynamics, and long-term variations over South Pole Station
Stepp, Bill	A-145-M	NASA Long Duration Balloon (LDB) support program
Taylor, Michael	A-119-S	Investigating wave-driven mesospheric dynamics over South Pole using an advanced mesospheric temperature mapper
Zesta, Eftyhia	A-357-M	South American Meridional B-Field Array (SAMBA): An American- Chilean chain
C Return to Index		



#### **USAP Program Index:**

Organisms and Ecosystems

Organisms and Ecosystems			
C Return to Index			
Principal Investigator ▼	Event No.	Project Title	
Adams, Byron	B-321-M	Collaborative Research: Limits and Drivers of Metazoan Distributions in the TAM (A Small Grants for Exploratory Research Proposal)	
Ainley, David	B-031-M	Adelie Penguin response to climate change at the individual, colony and metapopulation levels	
Amsler, Charles	B-022-P	Collaborative Research: The chemical ecology of shallow-water marine macroalgae and invertebrates on the Antarctic Peninsula	
Carpenter, Edward	B-305-M	Collaborative Research: Biogeochemistry of cyanobacterial mats and hyporheic zone microbes in McMurdo Dry Valley glacial meltwater streams	
Costa, Daniel	B-232-M	Collaborative Research: Weddell seals as autonomous sensors of the winter oceanography of the Ross Sea	
Davis, Randall	B-017-M	Collaborative Research: Hunting in darkness: Behavioral and energetic strategies of Weddell seals in winter	
Doran, Peter	B-426-M	Role of resource legacy on contemporary linkages between biodiversity and ecosystem processes in a cold desert ecosystem: The McMurdo Dry Valley LTER program	
Emslie, Steven	B-034-E/M	Stable isotope analyses of pygoscelid penguin remains from active and abandoned colonies in Antarctica	
Foreman, Christine	B-046-M	The biogeochemical evolution of	



# Project Indexes

Find information about current USAP projects using the principal investigator, event number station, and other indexes.



### **Project Web Sites**

Find more information about USAP projects by viewing individual project web sites.

- Home Page
- Station Schedules
- Air Operations
- Staffed Field Camps
- Event Numbering System

		dissolved organic matter in a fluvial system on the Cotton Glacier, Antarctica
Fountain, Andrew	B-425-M	Role of resource legacy on contemporary linkages between biodiversity and ecosystem processes in a cold desert ecosystem: The McMurdo Dry Valleys LTER program
Fraser, Bill	B-013-L/P	Palmer Long Term Ecological Research (LTER): Looking back in time through marine ecosystem space, apex predator component
Garrott, Robert	B-009-M	The demographic consequences of environmental variability and individual heterogeneity in life-history tactics of a long-lived Antarctic marine predator
Karentz, Deneb	B-301-M	A graduate training program in Antarctica: Integrative biology and adaptation of antarctic marine organisms
Kennicutt, Mahlon	B-518-M	Temporal variability in natural and anthropogenic disturbance of McMurdo Station
Kim, Stacy	B-174-M	Development of a remotely operated vehicle for under-ice research in polar environments
Lee, Richard	В-256-Р	Role of dehydration and photoperiodism in preparing an Antarctic insect for the polar night
Lyons, W. Berry	B-420-M	Role of resource legacy on contemporary linkages between biodiversity and ecosystem processes in a cold desert ecosystem: The McMurdo Dry Valleys LTER program
Manahan, Donal	B-301-M	A graduate training program in Antarctica: Integrative biology and adaptation of antarctic marine organisms
Martinson, Doug	B-021-L	Palmer Long Term Ecological Research (LTER): Looking back in time through marine ecosystem space, physical oceanography

Nowacek, Douglas  B-249-N  Priscu, John  B-422-M	Collaborative research: The ecological role of a poorly studied Antarctic krill predator, the humpback whale (Megaptera novaeangliae)  The Role of Resource Legacy on Contemporary Linkages Between Biodiversity and Ecosystem Processes in a Cold Desert
Priscu, John B-422-M	Contemporary Linkages Between Biodiversity and Ecosystem
	Ecosystem: The McMurdo Dry Valley LTER Program
Saito, Mak B-243-M	Comparative Genomic and Proteomic Survey of Major Antarctic Marine Phytoplankton: A Foundation for Polar Phytoplankton Genomics
Skidmore, Mark  B-236-M	Biogeochemistry and geomicrobiology of Taylor Glacier basal ice
Steinberg, Deborah B-020-L/P	Palmer Long Term Ecological Research (LTER): Looking back in time through marine ecosystem space, zooplankton component
Torres, Joseph B-258-N	Collaborative research: Possible climate-induced change in the distribution of Pleuragramma antarcticum on the Western Antarctic Peninsula shelf
Trivelpiece, Wayne B-040-E	Penguins as monitors of the krill- centric Southern Ocean marine ecosystem
Virginia, Ross B-423-M	Role of resource legacy on contemporary linkages between biodiversity and ecosystem processes in a cold desert ecosystem: The McMurdo Dry Valley LTER program
Wall, Diana B-424-M	Role of resource legacy on contemporary linkages between biodiversity and ecosystem processes in a cold desert ecosystem: The McMurdo Dry Valley LTER program

#### **USAP Program Index:**

Earth Sciences

© Return to Index			
Principal Investigator ▼	Event No.	Project Title	
Andersen, Dale	G-441-M	Lake Joyce microbialites resubmittal	
Anderson, John	G-083-O	History of, and Mechanisms Leading to, Post-LGM Retreat of the West Antarctic Ice Sheet	
Barbeau, David	G-432-E	COLLABORATIVE RESEARCH: Testing the Polar Gateway Glaciation Hypothesis: the Kinematic, Sedimentary, Water-Mass, and Ice- Volume Record of Drake Passage Opening	
Bender, Michael	G-070-M	Collaborative Research: Dating and paleoenvironmental studies on ancient ice in the Dry Valleys, Antarctica	
Blankenship, Donald	G-098-M	IPY Research: Investigating the cryospheric evolution of the central Antarctic plate (ICECAP)	
Gillies, John	G-167-M	Dynamics of aeolian processes in the McMurdo Dry Valleys, Antarctica	
Hall, Brenda	G-082-M	Development of Quantitative Weathering Indicators in Proximal Alluvial Sediments to Assess Glacial Activity in the Rock Record	
Huerta, Audrey	G-437-M	Byrd Glacier: Evidence for plateau collapse	
Kemerait, Robert	G-078-M	Dry Valley seismic project	
Kirschvink, Joseph	G-436-E	Collaborative Research: Upper Cretaceous-lower Paleocene strata from the James Ross Island region: Chemo-, Magneto-, and biomarker tests of intercontinental correlation and extinction hypotheses	
Kyle, Phillip	G-081-M	Mount Erebus Volcano Observatory III (MEVO III): Conduit processes	



# Project Indexes

Find information about current USAP projects using the principal investigator, event number station, and other indexes.



### **Project Web Sites**

Find more information about USAP projects by viewing individual project web sites.

## 2009-2010 Field Season

Other Information:

- Home Page
- Station Schedules
- Air Operations
- Staffed Field Camps
- Event Numbering System

		and surveillance
MacPhee, Ross	G-170-E	Vertebrate paleontology of Livingston Island, South Shetlands, Antarctica
Nitsche, Frank-Oliver	G-059-O	Cross-shelf troughs as indicators of ice sheet dynamics along the West Antarctic continental margin
Nyblade, Andy	G-055-M	Collaborative Research: A broadband seismic experiment to image the lithosphere beneath the Gamburtsev Mountains, East Antarctica
Simms, Alexander	G-116-E	Constraining the deglaciation of the Antarctic Peninsula using OSL dated beach deposits
Soreghan, Gerilyn	G-082-M	Development of Quantitative Weathering Indicators in Proximal Alluvial Sediments to Assess Glacial Activity in the Rock Record
G Return to Index		

#### **USAP Program Index:**

Glaciology

© Return to Index			
Principal Investigator ▼	Event No.	Project Title	
Alley, Richard	I-168-M	Collaborative research: Physical properties of the WAIS Divide deep core	
Bay, Ryan	I-347-M	Dust Logging at Dome C for Abrupt Climate Changes, Large Volcanic Eruptions and Bolide Impacts	
Conway, Howard	I-157-M	IPY collaborative research:  Constraining the mass balance deficit of the Amundsen Coast's glaciers	
Gogineni, Prasad	I-188-M	Center for Remote Sensing of Ice Sheets (CReSIS) - ground radar and seismic operations	
Gogineni, Prasad	I-189-M	Center for Remote Sensing of Ice Sheets (CReSIS) - Basler airborne radar survey	
Gogineni, Prasad	I-185-M	Center for Remote Sensing of Ice Sheets (CReSIS) - Unmanned Aerial System (UAS) operations	
Hargreaves, Geoffrey	I-478-M	National Ice Core Laboratory (NICL) core-handling and data recording	
Joughin, Ian	I-157-M	IPY collaborative research: Constraining the mass balance deficit of the Amundsen Coast's glaciers	
Kurbatov, Andrei	I-349-M	Collaborative Research: Exploring a 2 million-year-plus ice climate archive-Allan Hills blue ice area (2MBIA)	
Steffen, Konrad	I-077-E	IPY: Stability of Larsen C Ice Shelf in a warming climate	
Taylor, Kendrick	I-477-M	Investigation of climate, ice dynamics, and biology using a deep ice core from the West Antarctic Ice	



# Project Indexes

Find information about current USAP projects using the principal investigator, event number station, and other indexes.



### **Project Web Sites**

Find more information about USAP projects by viewing individual project web sites.

- Home Page
- Station Schedules
- Air Operations
- Staffed Field Camps
- Event Numbering System



#### **USAP Program Index:**

Ocean and Atmospheric Sciences

© Return to Index			
Principal Investigator ▼	Event No.	Project Title	
Buesseler, Kenneth	O-288-L/N	WAP-flux: New Tools to Study the Fate of Phytoplankton Production in the West Antarctic Peninsula	
Butler, James	O-257-S	South Pole monitoring for climatic change	
Cassano, John	O-400-M	Collaborative Research: Atmosphere-Ocean-Ice Interaction in a Coastal Polynya	
Cohn, Stephen	O-363-M	IPY: NCAR facility support, scientific contributions and collaborative research to understand environmental change in Antarctica through participation in the international CONCORDIASI project	
Deshler, Terry	O-131-M	Measurements of Antarctic ozone and polar stratospheric cloud profiles in a time of decreasing atmospheric chlorine, climate change, and fluctuations in polar vortex strength	
Lazzara, Matt	O-283-M/S	Collaborative research: Antarctic Automatic Weather Station Program (AWS), 2007-2010	
Martinson, Doug	O-241-L	SASSI Mooring Array in the Western Antarctic Peninsula	
Orsi, Alejandro	O-403-O	Collaborative Research: Atmosphere-Ice-Ocean Interactions in the Eastern Ross Sea	
Sprintall, Janet	O-260-L	The Drake Passage high-density XBT/XCTD program	
Sweeney, Colm	O-214-L	Processes driving spatial and temporal variability of surface pCO2 in the Drake Passage	



# Project Indexes

Find information about current USAP projects using the principal investigator, event number station, and other indexes.



### **Project Web Sites**

Find more information about USAP projects by viewing individual project web sites.

- Home Page
- Station Schedules
- Air Operations
- Staffed Field Camps
- Event Numbering System

#### **USAP Program Index:**

Artists and Writers





### **Project Indexes**

Find information about current USAP projects using the principal investigator, event number station, and other indexes.




### **Project Web Sites**

Find more information about USAP projects by viewing individual project web sites.

- Home Page
- Station Schedules
- Air Operations
- Staffed Field Camps
- Event Numbering System

#### **USAP Program Index:**

Education and Outreach



C Return to Index

Principal Investigator ▼	Event No.	Project Title
Gutierrez, Carlos	Y-602-M/S	Frozen Planet
Neill, Christopher	Y-609-P	IPY: Improving the public's understanding of polar research through hands-on fellowships for science journalists in the Arctic and Antarctic
Wu, Norbert	Y-608-P	IPY: Poles Apart: Visual Documentation of the Marine Ecosystems of the Polar Regions



# Project Indexes

Find information about current USAP projects using the principal investigator, event number station, and other indexes.



#### **Project Web Sites**

Find more information about USAP projects by viewing individual project web sites.

## 2009-2010 Field Season

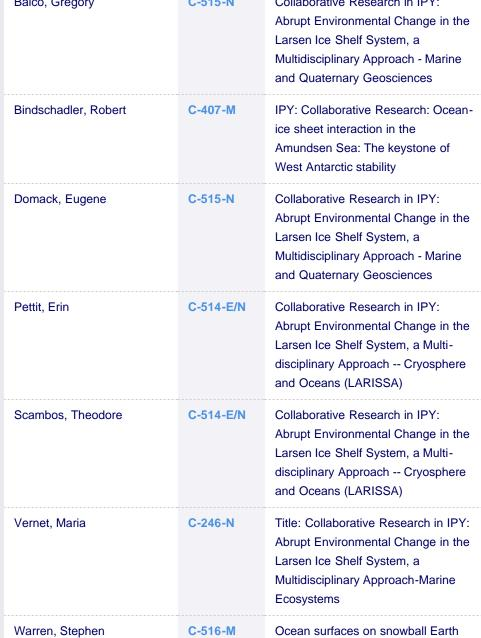
Other Information:

- Home Page
- Station Schedules
- Air Operations
- Staffed Field Camps
- Event Numbering System

#### **USAP Program Index:**

Integrated System Science

© Return to Index			
Principal Investigator ▼	Event No.	Project Title	
Balco, Gregory	C-515-N	Collaborative Research in IPY: Abrupt Environmental Change in the Larsen Ice Shelf System, a Multidisciplinary Approach - Marine and Quaternary Geosciences	
Bindschadler, Robert	C-407-M	IPY: Collaborative Research: Ocean- ice sheet interaction in the Amundsen Sea: The keystone of West Antarctic stability	
Domack, Eugene	C-515-N	Collaborative Research in IPY: Abrupt Environmental Change in the Larsen Ice Shelf System, a Multidisciplinary Approach - Marine and Quaternary Geosciences	
Pettit, Erin	C-514-E/N	Collaborative Research in IPY: Abrupt Environmental Change in the Larsen Ice Shelf System, a Multi- disciplinary Approach Cryosphere	







### **Project Indexes**

Find information about current USAP projects using the principal investigator, event number station, and other indexes.



#### **Project Web Sites**

Find more information about USAP projects by viewing individual project web sites.

- Home Page
- Station Schedules
- Air Operations
- Staffed Field Camps
- Event Numbering System

#### **USAP Station Index:**

Amundsen-Scott South Pole Station

© Return to Index			
Principal Investigator ▼	Event No.	Project Title	
Besson, Dave	A-123-S	Neutrino Array Radio Calibration	
Butler, James	O-257-S	South Pole monitoring for climatic change	
Carlstrom, John	A-379-S	Cosmological Research with the 10- meter South Pole Telescope	
Carlstrom, John	A-370-S	Science Coordination Office for Astrophysical Research in Antarctica (SCOARA-II)	
Evenson, Paul	A-118-S	Element composition of high-energy solar particles	
Evenson, Paul	A-333-S	IceCube operations and maintenance	
Greenberg, Stanley	W-220-S	Photographs of the IceCube Neutrino Observatory	
Gutierrez, Carlos	Y-602-M/S	Frozen Planet	
Hernandez, Gonzalo	A-110-M/S	Austral high-latitude atmospheric dynamics	
Inan, Umran	A-108-S	A VLF beacon transmitter at South Pole	
Kovac, John	A-039-S	Collaborative Research: BICEP2 and SPUD - A search for inflation with degree-scale polarimetry from the South Pole	
LaBelle, James	A-128-S	Collaborative Research: Multi- instrument studies of auroral plasma radiation	
Lazzara, Matt	O-283-M/S	Collaborative research: Antarctic Automatic Weather Station Program (AWS), 2007-2010	
Mende, Stephen	A-104-S	Antarctic auroral imaging	
Palo, Scott	A-284-S	Collaborative study of the Antarctic mesosphere and lower thermosphere	



# Project Indexes

Find information about current USAP projects using the principal investigator, event number station, and other indexes.



### **Project Web Sites**

Find more information about USAP projects by viewing individual project web sites.

- Home Page
- Station Schedules
- Air Operations
- Staffed Field Camps
- Event Numbering System

Pryke, Clement	A-039-S	Collaborative Research: BICEP2 and SPUD - A search for inflation with degree-scale polarimetry from the South Pole	
Sivjee, Gulamabas	A-129-S	Observation of upper-atmospheric energetics, dynamics, and long-term variations over South Pole Station	
Taylor, Michael	A-119-S	Investigating wave-driven mesospheric dynamics over South Pole using an advanced mesospheric temperature mapper	
C Return to Index			

#### **USAP Station Index:**

McMurdo Station

C Return to Index			
Principal Investigator ▼	Event No.	Project Title	
Adams, Byron	B-321-M	Collaborative Research: Limits and Drivers of Metazoan Distributions in the TAM (A Small Grants for Exploratory Research Proposal)	
Ainley, David	B-031-M	Adelie Penguin response to climate change at the individual, colony and metapopulation levels	
Alley, Richard	I-168-M	Collaborative research: Physical properties of the WAIS Divide deep core	
Andersen, Dale	G-441-M	Lake Joyce microbialites resubmittal	
Bay, Ryan	I-347-M	Dust Logging at Dome C for Abrupt Climate Changes, Large Volcanic Eruptions and Bolide Impacts	
Bender, Michael	G-070-M	Collaborative Research: Dating and paleoenvironmental studies on ancient ice in the Dry Valleys, Antarctica	
Bieber, John	A-120-M	Cosmic ray observations at McMurdo Station	
Bindschadler, Robert	C-407-M	IPY: Collaborative Research: Ocean- ice sheet interaction in the Amundsen Sea: The keystone of West Antarctic stability	
Blankenship, Donald	G-098-M	IPY Research: Investigating the cryospheric evolution of the central Antarctic plate (ICECAP)	
Bristow, William	A-369-M	Southpole (McMurdo) SuperDARN	
Carpenter, Edward	B-305-M	Collaborative Research: Biogeochemistry of cyanobacterial mats and hyporheic zone microbes in McMurdo Dry Valley glacial meltwater streams	
Cassano, John	O-400-M	Collaborative Research: Atmosphere-	



# Project Indexes

Find information about current USAP projects using the principal investigator, event number station, and other indexes.



#### **Project Web Sites**

Find more information about USAP projects by viewing individual project web sites.

## 2009-2010 Field Season

Other Information:

- Home Page
- Station Schedules
- Air Operations
- Staffed Field Camps
- Event Numbering System

		Ocean-Ice Interaction in a Coastal Polynya
Cohn, Stephen	O-363-M	IPY: NCAR facility support, scientific contributions and collaborative research to understand environmental change in Antarctica through participation in the international CONCORDIASI project
Comberiate, Mike	T-966-M	TDRSS and NAILS
Conway, Howard	I-157-M	IPY collaborative research: Constraining the mass balance deficit of the Amundsen Coast's glaciers
Costa, Daniel	B-232-M	Collaborative Research: Weddell seals as autonomous sensors of the winter oceanography of the Ross Sea
Davis, Randall	B-017-M	Collaborative Research: Hunting in darkness: Behavioral and energetic strategies of Weddell seals in winter
Deshler, Terry	O-131-M	Measurements of Antarctic ozone and polar stratospheric cloud profiles in a time of decreasing atmospheric chlorine, climate change, and fluctuations in polar vortex strength
Doran, Peter	B-426-M	Role of resource legacy on contemporary linkages between biodiversity and ecosystem processes in a cold desert ecosystem: The McMurdo Dry Valley LTER program
Emslie, Steven	B-034-E/M	Stable isotope analyses of pygoscelid penguin remains from active and abandoned colonies in Antarctica
Engler, Elise	W-219-M	Unpacking Antarctica
Evenson, Paul	A-120-M	Cosmic ray observations at McMurdo Station
Foreman, Christine	B-046-M	The biogeochemical evolution of dissolved organic matter in a fluvial system on the Cotton Glacier, Antarctica
Fountain, Andrew	B-425-M	Role of resource legacy on contemporary linkages between biodiversity and ecosystem processes in a cold desert ecosystem: The McMurdo Dry Valleys LTER program

Garrott, Robert	B-009-M	The demographic consequences of environmental variability and individual heterogeneity in life-history tactics of a long-lived Antarctic marine predator
Gillies, John	G-167-M	Dynamics of aeolian processes in the McMurdo Dry Valleys, Antarctica
Gogineni, Prasad	I-188-M	Center for Remote Sensing of Ice Sheets (CReSIS) - ground radar and seismic operations
Gogineni, Prasad	I-189-M	Center for Remote Sensing of Ice Sheets (CReSIS) - Basler airborne radar survey
Gogineni, Prasad	I-185-M	Center for Remote Sensing of Ice Sheets (CReSIS) - Unmanned Aerial System (UAS) operations
Gutierrez, Carlos	Y-602-M/S	Frozen Planet
Hall, Brenda	G-082-M	Development of Quantitative Weathering Indicators in Proximal Alluvial Sediments to Assess Glacial Activity in the Rock Record
Hargreaves, Geoffrey	I-478-M	National Ice Core Laboratory (NICL) core-handling and data recording
Hernandez, Gonzalo	A-110-M/S	Austral high-latitude atmospheric dynamics
Huerta, Audrey	G-437-M	Byrd Glacier: Evidence for plateau collapse
Johns, Bjorn	T-295-M	UNAVCO GPS survey support
Joughin, lan	I-157-M	IPY collaborative research: Constraining the mass balance deficit of the Amundsen Coast's glaciers
Karentz, Deneb	B-301-M	A graduate training program in Antarctica: Integrative biology and adaptation of antarctic marine organisms
Kemerait, Robert	G-078-M	Dry Valley seismic project
Kennicutt, Mahlon	B-518-M	Temporal variability in natural and anthropogenic disturbance of McMurdo Station
Kim, Stacy	B-174-M	Development of a remotely operated vehicle for under-ice research in polar environments

Kurbatov, Andrei	I-349-M	Collaborative Research: Exploring a 2 million-year-plus ice climate archive-Allan Hills blue ice area (2MBIA)
Kyle, Phillip	G-081-M	Mount Erebus Volcano Observatory III (MEVO III): Conduit processes and surveillance
Lazzara, Matt	O-283-M/S	Collaborative research: Antarctic Automatic Weather Station Program (AWS), 2007-2010
Lessard, Marc	A-105-M	Collaborative Research: Polar Experiment Network for Geospace Upper atmosphere Investigations (PENGUIn) - Advancing the vision for global studies
Linder, Chris	W-218-M	Raptor of the South
Lyons, W. Berry	B-420-M	Role of resource legacy on contemporary linkages between biodiversity and ecosystem processes in a cold desert ecosystem: The McMurdo Dry Valleys LTER program
Manahan, Donal	B-301-M	A graduate training program in Antarctica: Integrative biology and adaptation of antarctic marine organisms
McKee, Anna	W-217-M	Ice Cores, Translucent Truths from the Antarctic Ice Sheet
Millan, Robyn	A-144-M	Balloon Array for RBSP Relativistic Electron Losses (BARREL)
Mitchell, John	A-140-M	Balloon-borne Experiment with a Superconducting Spectrometer (BESS)
Morin, Paul	T-434-M	The Antarctic Geospatial Information Center: Collecting, creating, delivering and archiving for the community
Nyblade, Andy	G-055-M	Collaborative Research: A broadband seismic experiment to image the lithosphere beneath the Gamburtsev Mountains, East Antarctica
Parker, Timothy	T-299-M	IRIS/PASSCAL seismic support
Priscu, John	B-422-M	The Role of Resource Legacy on Contemporary Linkages Between Biodiversity and Ecosystem Processes

		in a Cold Desert Ecosystem: The McMurdo Dry Valley LTER Program
Saito, Mak	B-243-M	Comparative Genomic and Proteomic Survey of Major Antarctic Marine Phytoplankton: A Foundation for Polar Phytoplankton Genomics
Seo, Eun-Suk	A-137-M	Cosmic Ray Energetics And Mass (CREAM)
Skidmore, Mark	B-236-M	Biogeochemistry and geomicrobiology of Taylor Glacier basal ice
Soreghan, Gerilyn	G-082-M	Development of Quantitative Weathering Indicators in Proximal Alluvial Sediments to Assess Glacial Activity in the Rock Record
Stepp, Bill	A-145-M	NASA Long Duration Balloon (LDB) support program
Szuberla, Curt	T-396-M	Operation and maintenance of a CTBT class infrasound array at Windless Bight
Taylor, Kendrick	I-477-M	Investigation of climate, ice dynamics, and biology using a deep ice core from the West Antarctic Ice Sheet
Virginia, Ross	B-423-M	Role of resource legacy on contemporary linkages between biodiversity and ecosystem processes in a cold desert ecosystem: The McMurdo Dry Valley LTER program
Wall, Diana	B-424-M	Role of resource legacy on contemporary linkages between biodiversity and ecosystem processes in a cold desert ecosystem: The McMurdo Dry Valley LTER program
Warren, Stephen	C-516-M	Ocean surfaces on snowball Earth
Zesta, Eftyhia	A-357-M	South American Meridional B-Field Array (SAMBA): An American-Chilean chain
G Return to Index		

#### **USAP Station Index:**

C Return to Index

Palmer Station

G Return to Index					
Principal Investigator ▼	Event No.	Project Title			
Amsler, Charles	B-022-P	Collaborative Research: The chemical ecology of shallow-water marine macroalgae and invertebrates on the Antarctic Peninsula			
Fraser, Bill	B-013-L/P	Palmer Long Term Ecological Research (LTER): Looking back in time through marine ecosystem space, apex predator component			
Inan, Umran	A-336-P	ELF/VLF observation of whistler-mode waves, lightning discharge, and gamma-ray events from Palmer Station			
Lee, Richard	B-256-P	Role of dehydration and photoperiodism in preparing an Antarctic insect for the polar night			
Neill, Christopher	Y-609-P	IPY: Improving the public's understanding of polar research through hands-on fellowships for science journalists in the Arctic and Antarctic			
Steinberg, Deborah	B-020-L/P	Palmer Long Term Ecological Research (LTER): Looking back in time through marine ecosystem space, zooplankton component			
Wu, Norbert	Y-608-P	IPY: Poles Apart: Visual Documentation of the Marine Ecosystems of the Polar Regions			



# Project Indexes

Find information about current USAP projects using the principal investigator, event number station, and other indexes.



## **Project Web Sites**

Find more information about USAP projects by viewing individual project web sites.

- Home Page
- Station Schedules
- Air Operations
- Staffed Field Camps
- Event Numbering System

#### **USAP Station Index:**

RVIB Nathaniel B. Palmer

G Return to Index		
Principal Investigator ▼	Event No.	Project Title
Balco, Gregory	C-515-N	Collaborative Research in IPY: Abrupt Environmental Change in the Larsen Ice Shelf System, a Multidisciplinary Approach - Marine and Quaternary Geosciences
Buesseler, Kenneth	O-288-L/N	WAP-flux: New Tools to Study the Fate of Phytoplankton Production in the West Antarctic Peninsula
Domack, Eugene	C-515-N	Collaborative Research in IPY: Abrupt Environmental Change in the Larsen Ice Shelf System, a Multidisciplinary Approach - Marine and Quaternary Geosciences
Inan, Umran	A-327-N	ELF/VLF observation in the southern Pacific Ocean
Nowacek, Douglas	B-249-N	Collaborative research: The ecological role of a poorly studied Antarctic krill predator, the humpback whale (Megaptera novaeangliae)
Pettit, Erin	C-514-E/N	Collaborative Research in IPY: Abrupt Environmental Change in the Larsen Ice Shelf System, a Multi-disciplinary Approach Cryosphere and Oceans (LARISSA)
Scambos, Theodore	C-514-E/N	Collaborative Research in IPY: Abrupt Environmental Change in the Larsen Ice Shelf System, a Multi-disciplinary Approach Cryosphere and Oceans (LARISSA)
Torres, Joseph	B-258-N	Collaborative research: Possible climate-induced change in the distribution of Pleuragramma antarcticum on the Western Antarctic Peninsula shelf
Vernet, Maria	C-246-N	Title: Collaborative Research in IPY:



## Project Indexes

Find information about current USAP projects using the principal investigator, event number station, and other indexes.



## **Project Web Sites**

Find more information about USAP projects by viewing individual project web sites.

- Home Page
- Station Schedules
- Air Operations
- Staffed Field Camps
- Event Numbering System

Abrupt Environmental Change in the Larsen Ice Shelf System, a Multidisciplinary Approach-Marine Ecosystems

#### **USAP Station Index:**

ARSV Laurence M. Gould

C Return to Index

G Return to Index		
Principal Investigator ▼	Event No.	Project Title
Buesseler, Kenneth	O-288-L/N	WAP-flux: New Tools to Study the Fate of Phytoplankton Production in the West Antarctic Peninsula
Fraser, Bill	B-013-L/P	Palmer Long Term Ecological Research (LTER): Looking back in time through marine ecosystem space, apex predator component
Martinson, Doug	O-241-L	SASSI Mooring Array in the Western Antarctic Peninsula
Martinson, Doug	B-021-L	Palmer Long Term Ecological Research (LTER): Looking back in time through marine ecosystem space, physical oceanography component
Sprintall, Janet	O-260-L	The Drake Passage high-density XBT/XCTD program
Steinberg, Deborah	B-020-L/P	Palmer Long Term Ecological Research (LTER): Looking back in time through marine ecosystem space, zooplankton component
Sweeney, Colm	0-214-L	Processes driving spatial and temporal variability of surface pCO2 in the Drake Passage



# Project Indexes

Find information about current USAP projects using the principal investigator, event number station, and other indexes.



## **Project Web Sites**

Find more information about USAP projects by viewing individual project web sites.

## 2009-2010 Field Season

- Home Page
- Station Schedules
- Air Operations
- Staffed Field Camps
- Event Numbering System

#### **USAP Station Index:**

Special Projects

© Return to Index				
Principal Investigator ▼	Event No.	Project Title		
Barbeau, David	G-432-E	COLLABORATIVE RESEARCH: Testing the Polar Gateway Glaciation Hypothesis: the Kinematic, Sedimentary, Water-Mass, and Ice- Volume Record of Drake Passage Opening		
Emslie, Steven	B-034-E/M	Stable isotope analyses of pygoscelid penguin remains from active and abandoned colonies in Antarctica		
Fritts, David	A-113-E	Radar measurements of large- and small-scale dynamics of the MLT on the Antarctic Peninsula with an existing MF radar and a new generation meteor radar at British and Brazilian bases		
Kirschvink, Joseph	G-436-E	Collaborative Research: Upper Cretaceous-lower Paleocene strata from the James Ross Island region: Chemo-, Magneto-, and biomarker tests of intercontinental correlation and extinction hypotheses		
MacPhee, Ross	G-170-E	Vertebrate paleontology of Livingston Island, South Shetlands, Antarctica		
Pettit, Erin	C-514-E/N	Collaborative Research in IPY: Abrupt Environmental Change in the Larsen Ice Shelf System, a Multi-disciplinary Approach Cryosphere and Oceans (LARISSA)		
Scambos, Theodore	C-514-E/N	Collaborative Research in IPY: Abrupt Environmental Change in the Larsen Ice Shelf System, a Multi-disciplinary Approach Cryosphere and Oceans (LARISSA)		
Simms, Alexander	G-116-E	Constraining the deglaciation of the Antarctic Peninsula using OSL dated beach deposits		



# Project Indexes

Find information about current USAP projects using the principal investigator, event number station, and other indexes.



## **Project Web Sites**

Find more information about USAP projects by viewing individual project web sites.

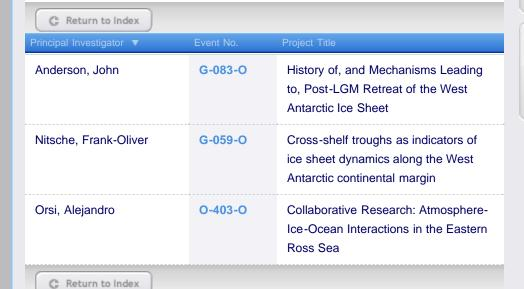
## 2009-2010 Field Season

- Home Page
- Station Schedules
- Air Operations
- Staffed Field Camps
- Event Numbering System

Steffen, Konrad	I-077-E	IPY: Stability of Larsen C Ice Shelf in a warming climate	
Trivelpiece, Wayne	B-040-E	Penguins as monitors of the krill- centric Southern Ocean marine ecosystem	
© Return to Index			

#### **USAP Station Index:**

**ODEN** Icebreaker





## **Project Indexes**

Find information about current USAP projects using the principal investigator, event number station, and other indexes.



## **Project Web Sites**

Find more information about USAP projects by viewing individual project web sites.

## 2009-2010 Field Season

- Home Page
- Station Schedules
- Air Operations
- Staffed Field Camps
- Event Numbering System

# Adelie Penguin Response To Climate Change At The Individual, Colony And Metapopulation Levels



Program Manager:
Dr. Charles Amsler

Event Number: B-031-M

ASC POC/Implementer:

**Chad Naughton** 

Researcher adjusts the ID band worn by a penguin around its wing. Photo by Dena Rosenberger.

Dr. David Ainley (Principal Investigator)

dainley@penguinscience.com http://www.penguinscience.com

## H.T. Harvey & Associates

Los Gatos, California

Supporting Stations: McMurdo Station

Research Locations: Cape Crozier, Cape Royds, Beaufort Island,

Franklin Island, Inexpressible Island

## **Project Description:**

Since 1996, this study has involved novel technology and experimentation including natural experiments and long hours finding banded birds at three colonies of widely disparate sizes occurring in a metapopulation. While changes in populations typically are tracked to gauge response to climate or habitat change, the process actually involves the response of individuals as each copes with an altered environment. During this study spanning 15 breeding seasons, researchers have found that 20 percent of individuals within a colony successfully raise offspring, and that they do so because of exemplary foraging proficiency. Moreover, foraging requires more effort at the largest colony, where intra-specific competition is higher than at small colonies, and requires more proficiency during periods of environmental stress (e.g., anomalous sea-ice conditions). Not only is breeding success and eventual recruitment involved in this species' response to environmental change, but, when conditions are particularly daunting, so is emigration as it dramatically increases, countering the long-standing assumption that Adélie penguins are highly philopatric. This project is a collaboration of six co-Pls from the US. New Zealand and France and will continue the outreach and



## **Project Indexes**

Find information about current USAP projects using the principal investigator, event number station, and other indexes.



## **Project Web Sites**

Find more information about USAP projects by viewing individual project web sites.

- Home Page
- Station Schedules
- Air Operations
- Staffed Field Camps
- Event Numbering System


education program, including webisodes and PenguinScience.com.

## **Field Season Overview:**

Team members will travel via helicopter and tracked vehicle to establish field camps near penguin breeding colonies at Capes Crozier and Royds. If ice conditions and logistics permit, they will travel via icebreaker to visit the penguin colony on Beaufort Island. At each camp, the scientists will search for previously banded penguins and log their breeding status. They will investigate foraging effort by attaching time-depth recorders, satellite tags, and GLS tags to the birds. The researchers will also continue their operation of computerized weighbridges to track the arrival and departure from the nesting area of tagged birds, and to log their weight. The researchers also plan to continue work on an educational web site and DVD based on their field work. At the close of the Adélie penguin nesting season, the researchers will pull out their camps and return to McMurdo via helicopter or tracked vehicle.

## **Deploying Team Members:**

- Stephanie Jenouvrier (Team Leader)
- Amelie Lescroel
- Jean Pennycook
- Anne Pollard (Team Leader)



# Collaborative Research: The Chemical Ecology Of Shallow-Water Marine Macroalgae And Invertebrates On The Antarctic Peninsula



## **Program Manager:**

Dr. Roberta Marinelli

Event Number: B-022-P

## **ASC POC/Implementer:**

Rob Edwards

Dr. Charles Amsler (Principal Investigator)

camsler@nsf.gov http://www.uab.edu/uabbio/s022/

## **University of Alabama Birmingham**

Department of Biology Birmingham, Alabama

**Supporting Stations:** Palmer Station

Research Locations: On station, Palmer Station boating area, local

islands

## **Project Description:**

This project conducts chemical studies to gain a more thorough understanding of the chemical defenses that Antarctic Peninsula sponges direct toward crustacean mesograzers. Researchers will test the hypothesis that mesoherbivores are particularly heavy in western Antarctic Peninsula marine communities and have an important influence on algal community structure. The research team will examine the broad hypothesis that mesograzers in general, and amphipods in particular, interact with, and prey upon, sponges to a greater extent than previously recognized in Antarctic communities. They will test the hypotheses that: 1) Antarctic algae and invertebrates biosynthesize secondary metabolites that deter feeding by amphipod predators; and 2) pigments found in three Antarctic sponges are tryptophan catabolites produced as defenses against crustacean predators.

#### Field Season Overview:

Macroalgae, amphipods, sponges, tunicates, and other invertebrates will be collected from a variety of sites within small boat range of Palmer Station.

After collection organisms will be used immediately for experiments or frozen. Macroalgae and invertebrates will be extracted in organic solvents for



## **Project Indexes**

Find information about current USAP projects using the principal investigator, event number station, and other indexes.



## **Project Web Sites**

Find more information about USAP projects by viewing individual project web sites.

- Home Page
- Station SchedulesAir Operations
- Staffed Field Camps
- Event Numbering System

bioassays at Palmer and subsequent structural determinations at researchers' home institutions. In addition to laboratory- and aquarium-based experiments at Palmer, team members will transplant macroalgae and invertebrates onto concrete substrates in subtidal areas. They will be similar to parking lot bumpers but somewhat smaller. Building bricks with invertebrates attached to them will be cable-tied onto these substrates. Since evidence exist that amphipods may move up off the sea bottom at night, researchers will test for this by deploying and recovering the experiments early as early after sunrise, and as late before sunset as practical.

## **Deploying Team Members:**

- Margaret Amsler
- Bill Baker (Co-PI)
- Jason Cuce
- John Maschek
- Ruth McDowell
- Kathryn Schoenrock



## **Collaborative Research In IPY: Abrupt Environmental** Change In The Larsen Ice Shelf System, A Multidisciplinary Approach - Marine And Quaternary Geosciences

**Program Manager:** 

Event Number: C-515-N

**ASC POC/Implementer:** 

Dr. Alexandra Isem

Adam Jenkins



The continuous GPS station installed at Duthier's point. This GPS station is part of a total of six such stations to be deployed as part of LARISSA project. Photo by Eugene Domack and B. Johns.

Dr. Gregory Balco (Principal Investigator)

balcs@bgc.org

http://www.hamilton.edu/news/exp/LARISSA/index.html

Berkeley, California

Supporting Stations: RV/IB Nathaniel B. Palmer

Research Locations: Weddell Sea

## **Project Description:**

The LARsen Ice Shelf System, Antarctica (LARISSA) Project will bring together an international, interdisciplinary team of researchers to address the abrupt environmental change in Antarctica's Larsen Ice Shelf System. Ice core scientists, glaciologists, oceanographers, marine geologists and biologists are collaborating to characterize the affects of the 2002 ice shelf collapse on the marine ecosystem as well as on glacial dynamics and interactions between the ocean, ice, geology and biology. The project also aims to place these changes in the context of past changes in the region occurring on timescales ranging from decadal to the penultimate interglacial (125,000 years before present) when it is thought to have been warmer, and the sea level higher than today.

### Field Season Overview:

The 2010 vessel-based components of the LARISSA project will be staged from the RV Nathaniel B. Palmer, which will sail from Punta Arenas, Chile to



## **Project Indexes**

Find information about current USAP projects using the principal investigator, event number station, and other indexes.



## **Project Web Sites**

Find more information about USAP projects by viewing individual project web sites.

## 2009-2010 Field Season

- Home Page
- Station Schedules
- Air Operations
- Staffed Field Camps
- Event Numbering System

the main research area in the Weddell Sea. Research activities will include: Land-based geomorphology and cosmogenic exposure age dating; sediment sampling; swath mapping of the entire Larsen B Embayment, the Larsen C Ice Shelf trough, and the edge of the ice shelf; physical and biological mooring deployments; Remotely Operated Vehicle (ROV) missions; still and video photography of the ocean floor; sidescan sonar; and conductivity temperature and depth (CTD) casts.

## **Deploying Team Members:**

- Dries Boone
- Stefanie Brachfeld (Co-PI)
- Douglas Fox
- Katrien Heirman
- Scott Ishman (Co-PI)
- Sun Mi Jeong
- Caroline Lavoie
- Amy Leventer (Co-PI)
- Lieven Naudts
- Sarah Park
- Kimberly Roe
- Maria Stenzel
- Julia Wellner (Co-PI)
- Kyu-Chul Yoo

COLLABORATIVE RESEARCH: Testing The Polar Gateway Glaciation Hypothesis: The Kinematic, Sedimentary, Water-Mass, And Ice-Volume Record Of Drake Passage Opening

**Program Manager:** 

Event Number: G-432-E

John Evans

**ASC POC/Implementer:** 

Dr. Vladimir Papitashvili (acting)



The aurora australis and Milky Way over the Elevated Station at Amundsen-Scott South Pole Station. Photo by Patrick Cullis.

Dr. David L. Barbeau (Principal Investigator)

dbarbeau@geol.sc.edu
http://www.geol.sc.edu/barbeau/ipy/index.asp

## **University of South Carolina**

Columbia, South Carolina

Supporting Stations: Special Project

Research Locations: Various Peninsula Area Sites

#### **Project Description:**

Researchers are studying the sedimentary record to gain a better understanding of the evolution of tectonic plates, mountain belts, climate and biogeography. To that end, they will conduct thermochronometry sampling from source metasedimentary rocks and granitoids in the southern Antarctic Peninsula (Palmer Land), and on Rothera & Alexander Islands. They will also conduct some reconnaissance geology of the southern Antarctic Peninsula for future research.

## **Field Season Overview:**

The field team will sail on the AR/SV Laurence M. Gould to various research sites in the southern Antarctic Peninsula. Their project will entail both day trips and multi-day field camps ashore. At the end of the cruise, rock samples will be sent to the home institution.

## **Deploying Team Members:**



## **Project Indexes**

Find information about current USAP projects using the principal investigator, event number station, and other indexes.




## **Project Web Sites**

Find more information about USAP projects by viewing individual project web sites.

## 2009-2010 Field Season

- Home Page
- Station Schedules
- Air Operations
- Staffed Field Camps
- Event Numbering System



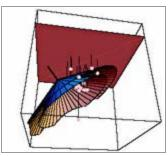
Program Manager: Dr. Vladimir Papitashvili

**Event Number: A-123-S** 

**Chad Naughton** 

**ASC POC/Implementer:** 

## **Neutrino Array Radio Calibration**



Radio Ice Cherenkov Experient (RICE)

Mr. Dave Besson (Principal Investigator)

dzbesson@gmail.com http://heplx3.phsx.ku.edu/~riceuser

## **University of Kansas Lawrence**

Physics (RICE) Lawrence, Kansas

Supporting Stations: South Pole Station

**Research Locations:** Martin A. Pomerantz Observatory (MAPO)

## **Project Description:**

This project is studying the propagation of electromagnetic waves along the surface of a dielectric medium (ice), as predicted in some models. During previous field seasons, researchers have deployed prototypes of RICE-II modules, either in dedicated dry boreholes or in hot-water-drilled holes. The team also has deployed optical fiber in a drill hole to observe the effects of freeze-in on optical fiber performance. Optical fiber attached to a radio-frequency transmitter was also used to test and compare received signals relative to other RICE channels. Researchers have also lowered a passive aluminum reflector into an ice hole to measure transmission through firn ice and as preparation for the possible deployment of surface antennas in conjunction with the buried RICE array.

#### **Field Season Overview:**

Team members will deploy to Amundsen-Scott South Pole Station where they will connect an air shower and above-ice antennas through the current South Pole Station optical fiber grid. They may also re-cable some existing antenna cables, depending on how much damage occurred to equipment during the de-commissioning of the AMANDA telescope. In addition, they will explore the possibility of using a previously drilled NOAA hole that was used in their 2003-04 studies.



## **Project Indexes**

Find information about current USAP projects using the principal investigator, event number station, and other indexes.



## **Project Web Sites**

Find more information about USAP projects by viewing individual project web sites.

- Home Page
- Station Schedules
- Air Operations
- Staffed Field Camps
- Event Numbering System

# Deploying Team Members: Ilya Kravchenko Robert Young Return to Index

## **Cosmic Ray Observations At McMurdo Station**

Program Manager: Dr. Vladimir Papitashvili

Event Number: A-120-M

Leslie Blank

**ASC POC/Implementer:** 



Inside the Cosmic Ray Lab. The neutron monitor is in three sections (white structures on floor) each containing six neutron detector tubes. Photo by L. Shulman.

Dr. John Bieber (Principal Investigator)

jwbieber@bartol.udel.edu http://neutronm.bartol.udel.edu

## **University of Delaware**

Bartol Research Institute Newark, Delaware

Supporting Stations: McMurdo Station Research Locations: Building 84

## **Project Description:**

Installed during the 1959-60 field season, the Cosray lab is the longest continuous-running experiment in the US Antarctic Program. This 52-year data set plays a crucial role in understanding the nature and cause of cosmic ray and solar terrestrial variations occurring over the 11-year sunspot cycle, 22-year Hale cycle, and longer time scales. Neutron-monitoring provides a three-dimensional perspective of the anisotropic flux of cosmic rays that continuously bombard Earth. The data acquired by this research project will advance the understanding of fundamental plasma processes that occur on the Sun and in interplanetary space. Researchers will analyze data acquired on station in concert with data from the "Spaceship Earth" neutron monitor network to understand variations associated with solar energetic particles that occur on time scales of minutes to hours. In a new application made possible by real-time data availability, the observations will also assist space weather forecasting and specification.

## **Field Season Overview:**

In order to keep the active components of this experiment in their present



## **Project Indexes**

Find information about current USAP projects using the principal investigator, event number station, and other indexes.



## **Project Web Sites**

Find more information about USAP projects by viewing individual project web sites.

## 2009-2010 Field Season

- Home Page
- Station Schedules
- Air Operations
- Staffed Field Camps
- Event Numbering System

McMurdo Station location in Building 84, and to reduce the McMurdo energy drain, efforts this season will focus on separately insulating and heating the active components, which will allow the entire building to go cold.



# IPY: Collaborative Research: Ocean-Ice Sheet Interaction In The Amundsen Sea: The Keystone Of West Antarctic Stability

Program Manager:
Dr. Sonia Esperanca

Event Number: C-407-M

Chad Naughton

**ASC POC/Implementer:** 



The aurora australis and Milky Way over the Elevated Station at Amundsen-Scott South Pole Station. Photo by Patrick Cullis.

## Dr. Robert Bindschadler (Principal Investigator)

Robert.A.Bindschadler@nasa.gov http://pigiceshelf.nasa.gov

## **National Aeronautics and Space Administration**

Goddard Space Flight Center Greenbelt, Maryland

Supporting Stations: McMurdo Station Research Locations: Ross Ice Shelf

## **Project Description:**

Rapid changes to the West Antarctic ice sheet (WAIS) where it flows into the Amundsen Sea may be caused by weakening of the floating ice shelf that helps hold the ice sheet in place. Researchers hypothesize that warm water is melting the undersides of these ice shelves decreasing the back pressure, allowing the ice sheet to flow faster and leading to a smaller ice sheet which eventually leads to higher sea levels and slow motion coastal flooding worldwide. Satellite observations can identify ice sheet changes but they cannot reveal conditions under the ice. This fieldwork will make direct observations of the ice beneath the Pine Island Glacier (PIG) including geophysical features of the sub-shelf cavity and cavity bed, water properties within the ice cavity, flow geometry, and visual appearance (using photography). These direct measurements will be fed into advanced computer models of ocean and ice characteristics to shed light on these changes.

## Field Season Overview:



## **Project Indexes**

Find information about current USAP projects using the principal investigator, event number station, and other indexes.



## **Project Web Sites**

Find more information about USAP projects by viewing individual project web sites.

- Home Page
- Station Schedules
- Air Operations
- Staffed Field Camps
- Event Numbering System

On the ice shelf at Windless Bight, researchers will test a new ice drill, deploy a borehole camera, and an ocean profiler. They will also perform maintenance on previously installed Pine Island Glacier instruments. At the end of the field season, the team will return to Byrd Field Camp, and then to McMurdo Station by Twin Otter aircraft.

## **Deploying Team Members:**

- Alberto Behar (Co-PI)
- Jaret Matthews
- Dale Pomraning
- Timothy Stanton (Co-PI)
- James Stockel
- Martin Truffer (Co-PI)



# IPY Research: Investigating The Cryospheric Evolution Of The Central Antarctic Plate (ICECAP)

**Program Manager:** 

Event Number: G-098-M

**ASC POC/Implementer:** 

Dr. Alexandra Isern

Leslie Blank



The aurora australis and Milky Way over the Elevated Station at Amundsen-Scott South Pole Station. Photo by Patrick Cullis.

## Dr. Donald Blankenship (Principal Investigator)

blank@ig.utexas.edu
http://www.ig.utexas.edu/research/projects/icecap

## **University of Texas Austin**

Institute for Geophysics Austin, Texas

Supporting Stations: McMurdo Station

Research Locations: McMurdo, Dumont D'Urville, and Casey stations

## **Project Description:**

The goal of this collaborative International Polar Year (IPY) project is to improve the fundamental understanding of the major subglacial basins of east Antarctica and the boundary conditions of the ice stream catchments that overlie these basins. To that end, researchers will modify and instrument a long range Basler BT-67 aircraft to conduct aerogeophysical surveys over the Wilkes Subglacial Basin and the Aurora Subglacial Basin with the goal of acquiring coherent gravity, magnetic, laser altimetry, and icepenetrating radar data.

#### **Field Season Overview:**

This season researchers will primarily survey out of both McMurdo Station and Casey Station, using a Basler BT-67, C-GJKB aircraft. They will test the aircraft from mid-October to early November. During November, they plan to survey out of McMurdo Station. Once that survey is complete, they will transit the aircraft and seven people to Dumont D'Urville Station for several days, and then on to Casey Station. In early January, the Basler will return to McMurdo to deconfigure and unload cargo. Four science personnel and



## **Project Indexes**

Find information about current USAP projects using the principal investigator, event number station, and other indexes.



## **Project Web Sites**

Find more information about USAP projects by viewing individual project web sites.

- Home Page
- Station Schedules
- Air Operations
- Staffed Field Camps
- Event Numbering System

three air crew (Kenn Borek Air personnel) will accompany the survey aircraft during this phase.

## **Deploying Team Members:**

- Julian Dowdeswell
- Gonzalo Echeverry
- Jamin Greenbaum
- John Holt (Co-PI)
- Scott Kempf
- Thomas Richter
- Dustin Schroeder
- Andrew Wright
- Duncan Young

**Program Manager:**Dr. Vladimir Papitashvili

Event Number: A-369-M

David Nelson

**ASC POC/Implementer:** 

## Southpole (McMurdo) SuperDARN



The aurora australis and Milky Way over the Elevated Station at Amundsen-Scott South Pole Station.

Dr. William Bristow (Principal Investigator)

bill.bristow@gi.alaska.edu http://SuperDARN.jhuapl.edu

Photo by Patrick Cullis.

## **University of Alaska Fairbanks**

Geophysical Institute Fairbanks, Alaska

Supporting Stations: McMurdo Station

**Research Locations:** 

## **Project Description:**

The objective of this project is to construct the Super Dual Auroral Radar Network (SuperDARN) McMurdo radar. The radar will be part of an international network for the study of the upper atmosphere.

## Field Season Overview:

At McMurdo Station, deploying team members will erect the SuperDARN antenna array and install the radar electronics.

## **Deploying Team Members:**

- Richard Parris
- Jeff Spaleta





## **Project Indexes**

Find information about current USAP projects using the principal investigator, event number station, and other indexes.



## **Project Web Sites**

Find more information about USAP projects by viewing individual project web sites.

## 2009-2010 Field Season

- Home Page
- Station Schedules
- Air Operations
- Staffed Field Camps
- Event Numbering System

# WAP-Flux: New Tools To Study The Fate Of Phytoplankton Production In The West Antarctic Peninsula



## **Program Manager:**

Dr. Peter Milne

Event Number: O-288-L/N

## **ASC POC/Implementer:**

Addie Coyac

## Dr. Kenneth O Buesseler (Principal Investigator)

kbuesseler@whoi.edu http://cafethorium.whoi.edu

## **Woods Hole Oceanographic Institution**

Marine Chemistry and Geochemistry Woods Hole, Massachusetts

**Supporting Stations:** ARSV Laurence M. Gould, RV/IB Nathaniel B.

Palmer

Research Locations: LMG/NBP, (NBP Other site - not listed)

## **Project Description:**

The broad goal of this project is to understand the fate of phytoplankton production off the west Antarctic Peninsula (WAP). To reach that goal, researchers will look at time, space and depth resolved variability in the flux and remineralization of sinking particles. That in turn requires multiple tools applied at the same time (some of which are unique to this lab and new to this WAP study area), to better quantify particle fluxes, abundances, source characteristics and rates of remineralization.

#### Field Season Overview:

Researchers propose to work in context of the existing PAL (Palmer Long Term Ecological Research) program, which has overlapping goals and provides the biogeochemical, ecological and physical context for the proposed set of process study measurements and survey of flux and remineralization processes they will conduct as part of this new study.

## **Deploying Team Members:**

Stephanie Owens



## **Project Indexes**

Find information about current USAP projects using the principal investigator, event number station, and other indexes.



## **Project Web Sites**

Find more information about USAP projects by viewing individual project web sites.

- Home Page
- Station Schedules
- Air Operations
- Staffed Field Camps
- Event Numbering System



## **South Pole Monitoring For Climatic Change**

**Program Manager:** 

Event Number: O-257-S

**ASC POC/Implementer:** 

NOAA/NSF Agreement

Dr. Peter Milne

Chad Naughton



National Oceanic and Atmospheric Administration (NOAA)/Global Monitoring Division (GMD) winter staff member Loreen Lock "commutes" to the Atmospheric Research Observatory (ARO) at sunrise September 2003.

Mr. James Butler (Principal Investigator)

john.booth@noaa.gov http://www.esrl.noaa.gov/gmd/

## **National Oceanic and Atmospheric Administration**

Global Monitoring Division (GMD) Boulder, Colorado

**Supporting Stations:** South Pole Station

Research Locations: Atmospheric Research Observatory

## **Project Description:**

At the South Pole, NOAA's Global Monitoring Division (GMD) collects year-round long-term measurements of trace atmospheric constituents that influence climate change. These measurements are part of NOAA's effort to determine and assess the long-term build-up of global pollutants in the atmosphere. The measurements are used for time-series analysis of multi-year data records that focus on stratospheric ozone depletion, trans-Antarctic transport and deposition, interplay of the trace gases and aerosols with solar and terrestrial radiation fluxes on the polar plateau, the magnitude of seasonal and temporal variations in greenhouse gases and the development of polar stratospheric clouds over Antarctica. Other objectives of the research are to determine the rate at which concentrations of these atmospheric constituents change and to examine the sources, sinks, distributions, budgets and trends. The data help climate modelers and diagnosticians determine how the rate of change of these parameters affect climate, particularly when the data are included in climate-model studies.



## **Project Indexes**

Find information about current USAP projects using the principal investigator, event number station, and other indexes.



## **Project Web Sites**

Find more information about USAP projects by viewing individual project web sites.

- Home Page
- Station Schedules
- Air Operations
- Staffed Field Camps
- Event Numbering System

## **Field Season Overview:**

A minimum of two field team members will staff the Atmospheric Research Observatory (ARO) throughout the austral summer and continuing through the winter, while other researchers will deploy for shorter periods. Team members will record meteorological variables and measure carbon dioxide, water vapor, surface and stratospheric ozone, solar and terrestrial radiation, and ozone-depleting compounds and other trace constituents in the atmosphere over South Pole. Field personnel will also perform routine maintenance and upgrades on the instruments. Data will be returned to the home institution for analysis.

## **Deploying Team Members:**

- Patrick Cullis
- Patrick Disterhoft
- Nicholas Morgan
- Mark VandeRiet
- Marc Weekley



## **Cosmological Research With The 10-Meter South Pole** Telescope

**Program Manager:** 

Dr. Vladimir Papitashvili

**Event Number:** A-379-S

NSF/PLR Award 1248097

Chad Naughton

**ASC POC/Implementer:** 



The 10-meter South Pole Telescope with the moon rising behind it. Photo by Keith Vanderlinde.

Dr. John Carlstrom (Principal Investigator)

jc@kicp.uchicago.edu http://pole.uchicago.edu

## **University of Chicago**

Astronomy and Astrophysics Chicago, Illinois

**Supporting Stations:** South Pole Station

Research Locations:

## **Project Description:**

The South Pole Telescope (SPT) project conducts cosmological research by measuring the intensity and polarization anisotropy of the Cosmic Microwave Background (CMB). By surveying 4,000 square degrees of the sky with high sensitivity in three wavelength bands, the telescope can detect galaxy clusters through the spectral distortion they impart on the CMB. Researchers will use the resulting catalog of galaxy clusters to set constraints on the mysterious dark energy that dominates the mass-energy density of the universe and is causing the expansion of the universe to accelerate.

## **Field Season Overview:**

Project researchers will 1) Inspect the telescope backing structure and coverplates, and improve insulation; 2) make a holographic measurement and setting of the primary reflecting surface; 3) measure the far side lobes of the telescope and test methods to reduce them; 4) upgrade the SPT bolometer receiver; 5) service and maintain the telescope components and computer systems; 6) upgrade the vertex of the telescope drive servo system; 7) improve the optical pointing telescopes; 8) upgrade and test the telescope, receiver and observing software; 9) Train winterover personnel; 10) assist SCOARA (A-370) in battery upgrade to Dark Sector Lab/South Pole



## **Project Indexes**

Find information about current USAP projects using the principal investigator, event number station, and other indexes.



## **Project Web Sites**

Find more information about USAP projects by viewing individual project web sites.

- Home Page
- Station Schedules
- Air Operations
- Staffed Field Camps
- Event Numbering System

Telescope load leveler.

## **Deploying Team Members:**

- Ken Aird
- Bradford Benson
- Thomas Crawford
- Abigail Crites
- Elizabeth George
- Barry Hines
- Bill Holzapfel (Co-PI)
- James Hrubes
- Timothy Hughes
- Erik Leitch
- Martin Lueker
- Jeffrey McMahon
- Jared Mehl
- Stephen Padin (Co-PI)
- Tom Plagge
- Erik Shirokoff
- Eric Switzer
- Ross Williamson

# Science Coordination Office For Astrophysical Research In Antarctica (SCOARA-II)

**Program Manager:** 

Dr. Vladimir Papitashvili

**Event Number:** A-370-S

NSF/PLR Award 0750083

Chad Naughton

**ASC POC/Implementer:** 



The aurora australis and Milky Way over the Elevated Station at Amundsen-Scott South Pole Station. Photo by Patrick Cullis.

Dr. John Carlstrom (Principal Investigator)

jc@kicp.uchicago.edu http://astro.uchicago.edu/scoara/

## **University of Chicago**

Astronomy and Astrophysics Chicago, Illinois

Supporting Stations: South Pole Station

Research Locations: Dark Sector

## **Project Description:**

Antarctica's tremendous potential for cosmology and astrophysics can be realized best if the scientists involved understand and participate in the management, planning and oversight of the shared resources and logistical support necessary to conduct research. The Science Coordination Office for Astrophysical Research in Antarctica (SCOARA) is an intellectual partnership composed of and directed by these scientists to ensure that the highest quality astrophysical research is conducted at the South Pole.

## **Field Season Overview:**

Project team members will continue their operational support of astrophysical research at South Pole Station. This will include technical support for the following projects: IceCube, SPT, BiCEP-2, SPUD-Keck, the AMANDA decomission, as well as general MAPO shop and DSL spares resupply. In addition, SCOARA provides general machine shop support for the South Pole station, and performs oversight of test and measurement equipment for astrophysical research, including vacuum pumps, leak checkers, thermal imagers and other supplies.



## **Project Indexes**

Find information about current USAP projects using the principal investigator, event number station, and other indexes.



## **Project Web Sites**

Find more information about USAP projects by viewing individual project web sites.

- Home Page
- Station Schedules
- Air Operations
- Staffed Field Camps
- Event Numbering System

# Deploying Team Members: Derek Aboltins Return to Index

## IPY Collaborative Research: Constraining The Mass Balance Deficit Of The Amundsen Coast's Glaciers



**Program Manager:** 

Dr. Julie Palais

Event Number: I-157-M

**ASC POC/Implementer:** 

Leslie Blank

Kamb Ice Stream. Photo by Ian Joughin.

Dr. Howard Conway (Principal Investigator)

conway@ess.washington.edu http://bigice.apl.washington.edu/projects\_amundsencoast.html

#### **University of Washington**

Earth and Space Sciences Seattle, Washington

Supporting Stations: McMurdo Station

Research Locations: Byrd camp; ground work in the area of WAIS

Divide

#### **Project Description:**

Researchers on this project will: 1) Produce accumulation estimates for Pine Island, Thwaites, Smith, Pope, and Kohler catchments that provide basin-wide multi-decadal estimates of total accumulation; 2) reconcile the previously published, widely varying flux gate and altimetry mass balance estimates for this rapidly thinning region; 3) characterize changes in mass balance over the last three decades to determine how rapidly it is changing and why; 4) analyze these results in conjunction with ice-sheet models to understand how present thinning trends may behave into the future.

#### **Field Season Overview:**

Researchers will collect radar data using the CRESIS airborne radar. They will also perform several shallow coring (sidewinder) and snow pit studies to determine density variations within a few hundred kilometers of the divide. This work will include two, multi-day snowmobile traverses originating from Byrd field camp. They will conduct similar daylong surveys 10-60 km from Byrd camp towards WAIS Divide, and will test their optical borehole logger at shallow coring study sites. Finally, they will conduct GPS surveys of velocities in the upper Thwaites basin, which will be used as control for



#### **Project Indexes**

Find information about current USAP projects using the principal investigator, event number station, and other indexes.



#### **Project Web Sites**

Find more information about USAP projects by viewing individual project web sites.

- Home Page
- Station Schedules
- Air Operations
- Staffed Field Camps
- Event Numbering System

InSAR velocity estimates. Some frozen water samples in bottles will be returned to the researcher's home institution.

#### **Deploying Team Members:**

- Alison Criscitiello
- Cameron Lewis
- Brooke Medley

#### Measurements Of Antarctic Ozone And Polar Stratospheric Cloud Profiles In A Time Of Decreasing Atmospheric Chlorine, Climate Change, And Fluctuations In Polar Vortex Strength

**Program Manager:** 

Event Number: O-131-M

**ASC POC/Implementer:** 

Dr. Peter Milne

John Rand



Releasing an instrument from McMurdo Station to measure polar stratospheric clouds. Photo by Philippe Cocquerez.

Dr. Terry Deshler (Principal Investigator)

deshler@uwyo.edu http://www-das.uwyo.edu/~deshler/

#### **University of Wyoming**

Department of Atmospheric Science Laramie, Wyoming

**Supporting Stations:** McMurdo Station

**Research Locations:** 

#### **Project Description:**

In recent years, stratospheric dynamics have caused the ozone hole to sway between large and stable, to small and unstable. This has caused wide variations in Antarctic ozone loss from year to year, with ozone depletion expected to gradually slow between 2001 and 2017. This project focuses on the development of the Antarctic ozone hole and the characteristics of polar stratospheric clouds (PSCs) by making vertical profile measurements of ozone and PSCs. Researchers will make ozone measurements with balloonborne in situ instruments; and will make PSC measurements with balloonborne in situ instruments and with light detection and ranging (LiDAR).

#### Field Season Overview:

Researchers will work out of McMurdo Station where they will take stratospheric ozone profile measurements approximately every three days. Up to 24 ozone profiles are planned this year. These measurements extend measurements that began in 1986. Researchers will also make



#### **Project Indexes**

Find information about current USAP projects using the principal investigator, event number station, and other indexes.



#### **Project Web Sites**


Find more information about USAP projects by viewing individual project web sites.

#### 2009-2010 Field Season

- Home Page
- Station Schedules
- Air Operations
- Staffed Field Camps
- Event Numbering System

measurments of PSCs using two balloon-borne aerosol counters released from McMurdo between mid-August and late September. LIDAR measurements will be completed under a long-term collaboration with Drs. Marcel Snels and Francesco Cairo, Institute of Atmospheric Sciences and Climate (ISAC) of the National Research Council, Rome. In addition, vertical profiles of the total aerosol concentration will be completed with two condensation nuclei instruments.

- Leslie Baran
- Stephanie Luberda



#### Role Of Resource Legacy On Contemporary Linkages Between Biodiversity And Ecosystem Processes In A Cold Desert Ecosystem: The McMurdo Dry Valley LTER Program

**Program Manager:** 

Event Number: B-426-M

**ASC POC/Implementer:** 

Dr. Roberta Marinelli

**Rob Edwards** 



Making holes in the lake ice on Lake Fryxell to collect samples. Photo by Peter Doran.

Dr. Peter Doran (Principal Investigator)

pdoran@uic.edu http://tigger.uic.edu/~pdoran/home.htm

#### University of Illinois Chicago

Dept of Earth and Environmental Sciences Chicago, Illinois

**Supporting Stations:** McMurdo Station **Research Locations:** Dry Valleys

#### **Project Description:**

This project addresses the central hypothesis that biodiversity and ecosystem structure and function in the McMurdo Dry Valleys are dictated by the interactions of climatic legacies with contemporary biotic and physical processes. Researchers will upgrade and maintain long-term, automated, lake-monitoring equipment in the Dry Valleys; carry out manual hydrologic balance measurements; collect data from a number of long-term environmental sensors in and on the lakes; measure lake-ice movements; collect sediment samples; and survey the bed contact between Lake Hoare and the Canada Glacier to determine the role of glacier movement in Lake Hoare lake-level history.

#### Field Season Overview:

Field team members will travel by helicopter to the established Taylor Valley field camps at Lakes Fryxell, Hoare, and Bonney. At each camp, team members will survey ablation stakes on the ice surface with the assistance of the Univerity NAVSTAR Consortium (UNAVCO). The researchers will also make day trips by helicopter to Wright Valley and Victoria Valley, where they



#### **Project Indexes**

Find information about current USAP projects using the principal investigator, event number station, and other indexes.



#### **Project Web Sites**


Find more information about USAP projects by viewing individual project web sites.

#### 2009-2010 Field Season

- Home Page
- Station Schedules
- Air Operations
- Staffed Field Camps
- Event Numbering System

will carry out further hydrologic balance measurements. Samples will be processed and analyzed at field camps and at the Crary Lab. Some samples will be shipped to the home institution for further analysis.

- Paul Hanson
- Maciej Obryk (Team Leader)
- James Olech



#### Stable Isotope Analyses Of Pygoscelid Penguin Remains From Active And Abandoned Colonies In Antarctica



Program Manager:
Dr. Peter Milne (acting)

Event Number: B-034-F/M

**ASC POC/Implementer:** 

Melissa Rider

An abandoned penguin colony exposed by a retreating ice sheet on Beaufort Island, Ross Sea, in 2005 was excavated to recover organic remains (bone, feathers, eggshell) for radiocarbon and stable isotope analyses. These data help to provide information on past occupation history and diet of Adelie Penguins in this region. Photo by Steven Emslie.

Dr. Steven D Emslie (Principal Investigator)

emslies@uncw.edu http://www.uncw.edu/penguins

Department of Biological Sciences Wilmington, North Carolina

Supporting Stations: Special Project, McMurdo Station

Research Locations: Beaufort Island, Cape Bird, Cape Crozier, Depot

Island, Dunlop Island, Franklin Island, Antarctic Peninsula

#### **Project Description:**

This project involves an international collaboration with Chinese, Spanish, and Polish scientists to investigate the stable isotope record of abandoned and active penguin colonies in Antarctica. The researchers will be working in two major regions of the Antarctic: The Antarctic Peninsula and the Ross Sea. During four field seasons, researchers will collect samples of penguin tissue, e.g., bone, eggshell, feathers; guano from sediments; and prey remains for radiocarbon and stable-isotope analyses. Researchers will use the data to test hypotheses on occupation history, population movements, and diet of Adélie Penguins in relation to climate change over the past



#### **Project Indexes**

Find information about current USAP projects using the principal investigator, event number station, and other indexes.



#### **Project Web Sites**

Find more information about USAP projects by viewing individual project web sites.

2009-2010 Field Season

- Home Page
- Station Schedules
- Air Operations
- Staffed Field Camps
- Event Numbering System

45,000 years in Antarctica.

#### **Field Season Overview:**

In the 2009-10 season, this research will be split into two separate parts: In the first part, three U.S. researchers will rendezvous with Chinese and Polish collaborators at McMurdo Station. From there, they will visit several sites, establishing temporary field camps at two sites: Capes Crozier and Bird. They will also visit Cape Royds on day trips from McMurdo Station. Time permitting, they hope to visit sites on the Scott Coast (e.g., Marble Point, Dunlop Island) as either day trips or camps. Late in January, they plan to travel by icebreaker to Beaufort Island. In the second part of the field season, researchers will deploy to the Antarctic Peninsula. Current plans are for them to travel on the tour ship, National Geographic Explorer. Samples collected will be transferred from the tour ship to Palmer Station during already scheduled station visits. In addition, through existing collaborations, samples will collected at Copacabana Field Station and NOAA's Cape Sherriff field station. These samples will be shipped back to CONUS at the end of the season.

- Larry Coats
- Eva Gruber
- XiaoDong Liu
- William Patterson
- Jerzy Smykla



#### **Unpacking Antarctica**



#### **Program Manager:**

Ms. Jessie Crain

Event Number: W-219-M

#### **ASC POC/Implementer:**

Eric Pohlman

#### Undefined Elise Engler (Principal Investigator)

elise.engler@verizon.net http://eliseengler.com

New York, New York

Supporting Stations: McMurdo Station

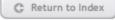
Research Locations: McMurdo area, Dry Valleys

#### **Project Description:**

Ms. Engler's work is often about revealing what is behind the scenes sometimes literally, other times more figuratively. Her work displays an endless and eclectic curiosity and a desire to understand and make connections through the material manifestations of human existence. This project will consist of drawing the objects, scientists and "framed" landscapes connected to the research and daily activity at McMurdo Station and in the field. The completed colored pencil drawings will give the viewer an understanding of what is necessary for specific Antarctic research as well as view of the setting itself.

#### Field Season Overview:

The artist will accompany and observe science project teams working in the field and in the lab. She will draw as opportunities present themselves and take photographs to record scenes and items for later drawing.





#### **Project Indexes**

Find information about current USAP projects using the principal investigator, event number station, and other indexes.



#### **Project Web Sites**

Find more information about USAP projects by viewing individual project web sites.

- Home Page
- Station Schedules
- Air Operations
- Staffed Field Camps
- Event Numbering System

#### **Element Composition Of High-Energy Solar Particles**

**Program Manager:**Dr. Vladimir Papitashvili

**Event Number:** A-118-S

NSF/PLR Award 0838839

Chad Naughton

**ASC POC/Implementer:** 



The neutron monitor at Pole will be relocated and enhanced to make measurements of solar energetic particles complementary to those made by the surface array of the IceCube Neutrino Observatory. Photo by Paul Evenson.

Dr. Paul Evenson (Principal Investigator)

evenson@udel.edu http://neutronm.bartol.udel.edu

#### **University of Delaware**

Physics and Astronomy Newark, Delaware

Supporting Stations: South Pole Station
Research Locations: South Pole science lab

#### **Project Description:**

This project is part of the University of Delaware's Bartol Research Institute neutron monitor program. One of the program's 11 monitors is installed at the South Pole. This season, researchers will focus on enhancing the ability of IceTop—the surface component of the IceCube neutrino observatory—to determine element composition of solar energetic particles in the energy range of 1-10 Giga-electron-Volts (GeV). Using many components of the former South Pole neutron monitor, researchers will construct an enhanced suite of neutron detectors whose response functions (primarily due to hadrons) have a different dependence on energy and element composition from those of IceTop (primarily due to photons and leptons).

#### **Field Season Overview:**

Team members will install particle detectors outside the Amundsen-Scott South Pole Station in a free standing enclosure. Electronics to record the number of particles striking the detectors will be installed in the station.



#### **Project Indexes**

Find information about current USAP projects using the principal investigator, event number station, and other indexes.



#### **Project Web Sites**

Find more information about USAP projects by viewing individual project web sites.

- Home Page
- Station Schedules
- Air Operations
- Staffed Field Camps
- Event Numbering System

#### **IceCube Operations And Maintenance**

Program Manager: Dr. Vladimir Papitashvili

Event Number: A-333-S

Chad Naughton

**ASC POC/Implementer:** 



The two towers of the IceCube Lab guide the cables from optical detectors deep in the ice to the IceCube data acquisition computers housed in the lab. Photo by Jay Sonderup.

Dr. Paul Evenson (Principal Investigator)

evenson@udel.edu http://icecube.wisc.edu

#### **University of Delaware**

Physics and Astronomy Newark, Delaware

Supporting Stations: South Pole Station

Research Locations: Dark Sector, IceCube Lab

#### **Project Description:**

The IceCube neutrino telescope transforms a cubic kilometer of ice into a Cherenkov detector. This long-term project is an international collaboration and the University of Wisconsin-Madison serves as the host institution, providing oversight and staffing. IceCube opens unexplored wavelength bands for astronomy using neutrinos as cosmic messengers.

#### Field Season Overview:

This season researchers plan to install 18-20 strings, and trench and install 14 IceTop stations at Amundsen-Scott South Pole Station. They will replace components of the Enhanced Hot Water Drill (EHWD) system; they will continue inspections and modifications of the MDS units from last season; and will perform sub system tests on electrical and plumbing systems. ICECUBE planners met with RPSC planners on March 25, 2009 in Madison WI, to provide a specific blueprint on how the FY09-10 season should proceed. The product of this meeting was the constuction of a "resource-loaded schedule" specifying the details in scheduling of both heavy



#### **Project Indexes**

Find information about current USAP projects using the principal investigator, event number station, and other indexes.



#### **Project Web Sites**

Find more information about USAP projects by viewing individual project web sites.

#### 2009-2010 Field Season

- Home Page
- Station Schedules
- Air Operations
- Staffed Field Camps
- Event Numbering System

equipment and heavy equipment operators, as well as the scheduling of the general assistants and the ICECUBE personnel. In addition to the above task, attendees at the March 25 meeting also identified a few longer term issues that should be addressed this season, specifically: Drift unloading cargo, delivery and storage of surface cables, surface to DOM Cables, DOMS, and IceTop Tanks in McMurdo and/or the South Pole Station.

- Sarah Amandusson
- Karen Andeen
- Misty Attwood
- Ralf Auer
- Steven Barnet
- Ryan Bay
- Jose Luis Bazo Alba
- Sabrina Bechet
- Benjamin Benischek
- Terry Benson
- David Besson
- Nathan Bowker
- Nicholas Buchinger
- Chad Carpenter
- Freija Descamps
- Dennis Duling
- Christopher Elliott
- Jonas Enander
- Sebastian Euler
- Tom Feusals
- Kirill Filimonov
- Erik Fors
- Dar Gibson
- Christian Gils
- Laura Gladstone
- David Glowacki
- Darren Grant
- Tom Ham
- Darrell Hamilton
- Terry Hannaford
- James Haugen

- Gary Hill
  Rickard Hjelmsten
  Thomas Hutchings
  Aya Ishihara
  John Jacobsen
  Phillip Johnson
- Fabian Kislat

Jonas Kalin

Timo Karg

- Hermann Kolanoski
- David Koskinen
- Mark Krasberg
- Ilya Kravchenko
- Goesta Kroll
- Denise Laitsch
- Andrew Laundrie
- Reina Maruyama
- Terry Matt
- William McCormick
- Paul McGuire
- Curtis Moore
- Timothy Murray
- Matthew Newcomb
- Anders Nilsson
- Christian Nordin
- Casey O'Hara
- Sirin Odrowski
- Camille Parisel
- Michael Patterson
- Thomas Piwowarski
- John Richards
- James Roth
- Perry Sandstrom
- Karthik Soundarapandian
- Erik Strahler
- Mark Thoma
- Graham Tilbury

- Delia Tosi
- Arne VanOverloop
- Erik Verhagen
- Jimmy Vinbladh
- Tilo Waldenmaier
- Kara Waldher
- Kenneth Walker
- Bradley Whelchel
- Nathan Whitehorn
- Richard Wipperfurth
- Terri Wipperfurth
- Paul Wisniewski
- Kurt Woschnagg
- Donald Wray
- James Yeck
- Pavel Zarzhitsky
- Michael Zernick
- Melany Zimmerman

# The Biogeochemical Evolution Of Dissolved Organic Matter In A Fluvial System On The Cotton Glacier, Antarctica



Supraglacial stream on the Cotton Glacier. Photo by Christine Foreman.

#### Program Manager:

Dr. Peter Milne (acting)

Event Number: B-046-M

#### **ASC POC/Implementer:**

Rob Edwards

Dr. Christine Foreman (Principal Investigator)

cforeman@montana.edu
http://www.montana.edu/cforeman

#### Montana State University Bozeman

Land Resources and Environmental Sciences Bozeman, Montana

Supporting Stations: McMurdo Station

Research Locations: Cotton Glacier, Lake Fryxell

#### **Project Description:**

Dissolved organic matter (DOM) is an important component of the global carbon cycle and provides a carbon source for microbial activity. Much of this carbon pool is composed of predominantly recalcitrant organic matter derived from microorganisms (most global DOM is of marine origin) that has been extensively worked over by microbial activity and/or humification. A recent sample of a supraglacial stream formed on the Cotton Glacier in the Transantarctic Mountains indicated the presence of DOM that more closely resembles an assemblage of characterizable precursor organic compounds. Based on the changing spectrum of the samples, researchers hypothesize that the DOM from this water evolved to resemble materials present in marine and many inland surface waters. The interdisciplinary team will study the biogeochemistry of the Cotton Glacier and this progenitor DOM. They will isolate the DOM by reverse-osmosis for purposes of studying its chemical composition. Water samples will also be aged and the DOM isolated over time to determine how the material changes structurally.

#### Field Season Overview:



#### **Project Indexes**

Find information about current USAP projects using the principal investigator, event number station, and other indexes.



#### **Project Web Sites**

Find more information about USAP projects by viewing individual project web sites.

#### 2009-2010 Field Season

- Home Page
- Station Schedules
- Air Operations
- Staffed Field Camps
- Event Numbering System

Researchers will establish a working base field camp at Lake Frxell. From there they can study the streams in the Fryxell basin, specifically Canada Stream and Aiken Creek, in comparison to the Cotton Glacier supraglacial stream. They will make four day trips to the Cotton Glacier from Lake Fryxell, collecting water into 20L carboys and returning these to Lake Fryxell and Crary Lab. Periodically they will send samples back to McMurdo. At the end of the season, some samples will be returned to the home institution.

- Yo Chin (Co-PI)
- Sarah Diers
- James Kilduff
- Heidi Smith
- Collin Ward



#### Role Of Resource Legacy On Contemporary Linkages Between Biodiversity And Ecosystem Processes In A Cold Desert Ecosystem: The McMurdo Dry Valleys LTER Program



#### **Program Manager:**

Dr. Roberta Marinelli

Event Number: B-425-M

#### **ASC POC/Implementer:**

Rob Edwards

The role of resource legacy on contemporary linkages between biodiversity and ecosystem processes in a cold desert ecosystem: The McMurdo Dry Valley LTER program.

Dr. Andrew Fountain (Principal Investigator)

andrew@pdx.edu http://www.mcmlter.org/

#### **Portland State University**

Geology Portland, Oregon

Supporting Stations: McMurdo Station Research Locations: Dry Valleys

#### **Project Description:**

The McMurdo Long Term Ecological Research (LTER) projects will continue to investigate the McMurdo Dry Valleys as an end-member ecosystem and focus on the relative roles of legacy and extant processes on current biodiversity and ecosystem structure and function. This project measures Dry Valley meteorological parameters and the physical properties of Dry Valley glaciers, with special emphasis on LTER core research areas.

#### **Field Season Overview:**

The field team will travel via helicopter to the established field camp at Lake Hoare, which team members will use as their base of operations for the season. The researchers will make day trips via helicopter to the Commonwealth, Howard, Canada, and Taylor glaciers to make mass



#### **Project Indexes**

Find information about current USAP projects using the principal investigator, event number station, and other indexes.



#### **Project Web Sites**


Find more information about USAP projects by viewing individual project web sites.

#### 2009-2010 Field Season

- Home Page
- Station Schedules
- Air Operations
- Staffed Field Camps
- Event Numbering System

balance measurements. Ice, water, and sediment samples will be collected on the Commonwealth, Canada, and Taylor glaciers. Team members will also make day trips to various meteorological stations in the Taylor, Beacon, Wright, and Victoria Valleys, where they will replace sensors and dataloggers. A new AWS meteorological station will be installed in McKelvey Valley. LiDar measurements will continue at Canada Glacier, Don Juan Pond, and Rock Glacier to capture winter ablation and movement.

- Elizabeth Bagshaw
- Hassan Basagic (Team Leader)



#### Palmer Long Term Ecological Research (LTER): Looking Back In Time Through Marine Ecosystem Space, Apex Predator Component



Deploying a satellite transmitter on a nesting Southern Giant Petrel near Palmer Station, Antarctica. Photo by William Fraser.

Dr. Bill Fraser (Principal Investigator)

bfraser@3rivers.net http://pal.lternet.edu/

#### Program Manager:

Dr. Lisa Clough

**Event Number:** B-013-L/P NSF/PLR Award 0823101

#### **ASC POC/Implementer:**

Addie Coyac

#### **Polar Oceans Research Group**

Sheridan, Montana

**Supporting Stations:** ARSV Laurence M. Gould, Palmer Station **Research Locations:** West Antarctic Peninsula, Charcot Island

#### **Project Description:**

The core, long-term data associated with these Long Term Ecological Research (LTER) studies are derived primarily from local populations distributed over approximately 50 square kilometers near Palmer Station. Atsea surveys of abundance and distribution of seabirds over an area of approximately 80,000 square kilometers provide a larger-scale context for these studies. Spanning three decades, this data collection allows researchers to address a broad suite of ecological issues, including interactions between climate migration and community structure, the effects of landscape geomorphology on biological populations, the mechanics of source-sink population dynamics and the establishing of basic conceptual and empirical links between marine and terrestrial ecology.

#### Field Season Overview:

Field research will include work in the vicinity of Palmer Station and aboard the R/V Laurence M. Gould as part of the annual January LTER cruise. While onboard the research vessel, researchers will focus on seabird and marine mammal censuses to determine how oceanographic conditions,



#### **Project Indexes**

Find information about current USAP projects using the principal investigator, event number station, and other indexes.



#### **Project Web Sites**

Find more information about USAP projects by viewing individual project web sites.


2009-2010 Field Season Other Information:

Home Page

- Station Schedules
- Air Operations
- Staffed Field Camps
- Event Numbering System

including sea ice and prey availability, influence their abundance and distribution. Part of this effort will also involve day excursions by Zodiac inflatable boats to Renaud and nearby islands to census and diet sample penguins and other seabirds. They will also spend several days at a field camp on Avian Island to census and map Adélie Penguin colonies, obtain diet samples, and instrument birds with satellite transmitters and dive-depth recorders. Work in the vicinity of Palmer Station will complement that aboard the research vessel but the focus will be on the larger seabird community, especially the three breeding species of Pygoscelid penguins, and will be timed to coincide with the entire October-March breeding season. Although most work will be accomplished using Zodiacs for daily travel to nearby seabird colonies, researchers will also establish multi-day field camps at more remote locations to meet some program objectives. Palmer Station's laboratory facilities will be used to house and process GIS and telemetry data, and to analyze diet samples.

- Jennifer Blum
- Kristin Gorman
- Rick Smaniotto
- Kirstie Yeager



# The Demographic Consequences Of Environmental Variability And Individual Heterogeneity In Life-History Tactics Of A Long-Lived Antarctic Marine Predator



Weddell seal mother and pup at the Big Razorback colony. Photo by Jennifer Mannas.

#### **Program Manager:**

Dr. Diana Nemergut

Event Number: B-009-M

#### **ASC POC/Implementer:**

Addie Coyac

Dr. Robert Garrott (Principal Investigator)

rgarrott@montana.edu

http://www.montana.edu/rgarrott/antarctica/index.htm

#### **Montana State University Bozeman**

Ecology

Bozeman, Montana

**Supporting Stations:** McMurdo Station **Research Locations:** Big Razorback Island

#### **Project Description:**

Since 1968 this group of researchers has studied a breeding population of Weddell seals (a prominent Antarctic apex predator associated with fast ice) in Erebus Bay. Using data synthesis and modeling techniques researchers can evaluate a variety of hypotheses regarding effects of environmental variation on life-history evolution and population dynamics. Researchers are also interested in the influence of physical drivers on ecosystem dynamics from the bottom-up, so their field studies include collecting data on seal body mass – a surrogate for annual variation in marine food resources. The study's broad objective is to evaluate how temporal variation in the marine environment affects a long-lived mammal's population dynamics.

#### **Field Season Overview:**

Field team members will travel by tracked vehicle and snowmobile to their field camp at Big Razorback Island. Teams of researchers will make day trips from camp to tag new pups and census the seals of Erebus Bay. Team members will also photograph and weigh a number of seals. Once the pupping season is over, the researchers will travel by helicopter to survey the study area and search for tagged seals farther afield.



#### **Project Indexes**

Find information about current USAP projects using the principal investigator, event number station, and other indexes.



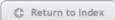
#### **Project Web Sites**

Find more information about USAP projects by viewing individual project web sites.

2009-2010 Field Season

- Home Page
- Station Schedules
- Air Operations
- Staffed Field Camps
- Event Numbering System

- Jessica Farrer
- Shawn Farry
- Jen Mannas (Co-PI)
- Trent Roussin
- Adia Sovie
- Glenn Stauffer



# Center For Remote Sensing Of Ice Sheets (CReSIS) - Ground Radar And Seismic Operations

**Program Manager:** 

Event Number: I-188-M

**ASC POC/Implementer:** 

Dr. Julie Palais

Leslie Blank



The aurora australis and Milky Way over the Elevated Station at Amundsen-Scott South Pole Station.

Dr. Prasad Gogineni (Principal Investigator)

gogineni@cresis.ku.edu https://www.cresis.ku.edu/

Photo by Patrick Cullis.

#### **University of Kansas Lawrence**

Lawrence, Kansas

Supporting Stations: McMurdo Station

Research Locations: West Antarctic Ice Sheet (WAIS)

#### **Project Description:**

The Center for Remote Sensing of Ice Sheets (CReSIS) researchers will measure the melt rate beneath the Ross Ice Shelf at a number of locations using a phase-sensitive ground-based radar system. By accurately measuring the change in thickness of the ice shelf at two or more times (separated by a few weeks), researchers can estimate the basal melt rate, which is important for glacier-flow modeling, ice-sheet stability, and oceanwater circulation beneath ice shelves. In the time between flight periods, researchers will conduct ground-based seismic and radar measurements on and around the main CReSIS camp.

#### **Field Season Overview:**

Field team members will travel by LC-130 aircraft to WAIS Divide camp where they will prepare for their oversnow traverse along Thwaites Glacier. The traverse will be by snowmobiles, which will be towing sleds containing camp and science equipment; and by Tucker Snocats, which will be towing sleds, a shothole drill and compressors. Fuel for the project will be cached at the site in advance. The field site is approximately 350 kilometers from WAIS Divide camp, and team members at the field site will conducted their work



#### **Project Indexes**

Find information about current USAP projects using the principal investigator, event number station, and other indexes.



#### **Project Web Sites**

Find more information about USAP projects by viewing individual project web sites.

- Home Page
- Station Schedules
- Air Operations
- Staffed Field Camps
- Event Numbering System

using snowmobiles and Tuckers. When finished, they will traverse back to the WAIS Divide camp and then return to McMurdo Station by LC-130.

#### **Deploying Team Members:**

- Sridhar Anandakrishnan (Team Leader)
- Rebecca Boon
- Knut Christianson
- Nicolai Mortensen
- Leo Peters
- Don Voigt (Team Leader)
- Lucas Zoet

# Center For Remote Sensing Of Ice Sheets (CReSIS) - Basler Airborne Radar Survey



**Program Manager:**Dr. Julie Palais

Event Number: I-189-M

**ASC POC/Implementer:** Leslie Blank

CReSIS is an NSF-funded Science and Technology Center headquartered at the University of Kansas. Its focus is the potential contribution of the Greenland and Antarctic ice sheets to sea level rise. Graphic courtesy of Prasad Gogenini.

Dr. Prasad Gogineni (Principal Investigator)

gogineni@cresis.ku.edu https://www.cresis.ku.edu/

#### **University of Kansas Lawrence**

Lawrence, Kansas

Supporting Stations: McMurdo Station Research Locations: Byrd Camp

#### **Project Description:**

The Center for Remote Sensing of Ice Sheets (CReSIS) will focus the 2013-14 airborne-radar survey mission on Whillans (B) and Bindschadler (D) ice streams on the Siple Coast of West Antarctica. By flying new lines that cross historical survey lines, the reliability of the historical data can be improved and the effective survey area can therefore be expanded by combining both datasets. Researchers also plan to collect survey data over ice-core drilling sites and sites sounded by their surface-based accumulation radar being used this season by the I-188-M (Gogineni) team, so that internal layers mapped by the different radars can be cross-correlated and validated.

#### Field Season Overview:

The aerial radar survey and data processing teams will spend two weeks at McMurdo outfitting a science platform on a Twin Otter aircraft. They will then travel by Twin Otter to Byrd Camp, where the aerial survey work will



#### **Project Indexes**

Find information about current USAP projects using the principal investigator, event number station, and other indexes.



#### **Project Web Sites**

Find more information about USAP projects by viewing individual project web sites.

- Home Page
- Station Schedules
- Air Operations
- Staffed Field Camps
- Event Numbering System

commence and integrate with the traverse-based work of Ian Joughin (I-157). Team members will return to McMurdo, where they will remove their modifications from the Twin Otter.

#### **Deploying Team Members:**

- Keith Lehigh
- Carlton Leuschen (Co-PI)
- Je'iame Powell
- Fernando Rodriguez-Morales
- Gary Wesche

#### Center For Remote Sensing Of Ice Sheets (CReSIS) - Unmanned Aerial System (UAS) Operations

**Program Manager:** 

Event Number: I-185-M

**ASC POC/Implementer:** 

Dr. Julie Palais

Leslie Blank



The aurora australis and Milky Way over the Elevated Station at Amundsen-Scott South Pole Station. Photo by Patrick Cullis.

Dr. Prasad Gogineni (Principal Investigator)

gogineni@cresis.ku.edu https://www.cresis.ku.edu/

#### **University of Kansas Lawrence**

Lawrence, Kansas

Supporting Stations: McMurdo Station Research Locations: Williams Field

#### **Project Description:**

Fine-resolution, Unmanned Aerial System (UAS) ice-penetrating radar surveys of the Siple Coast ice streams, most notably Whillans (B), are the focus of the Center for Remote Sensing of Ice Sheets (CReSIS) airborne missions in 2013. The goal of these measurements is to improve bed and surface topographic maps, leading to a more accurate assessment of the hydropotential field. Previous airborne-radar surveys from which bed conditions were measured years ago likely have large uncertainties because of the less accurate navigational data available at that time. By flying new lines with closer spacing that also cross these historic survey lines, researchers can examine important bed features in great detail and use the old data to expand our analysis.

#### Field Season Overview:

The eight-person team will work out of McMurdo Station, conducting a three-week flight test program. The program has three major objectives: 1) to conduct basic performance flight tests within line-of-sight (LOS) in order to confirm proper operation of the basic aircraft system; 2) to conduct science payload verification flights (these will also be accomplished within line-of-



#### **Project Indexes**

Find information about current USAP projects using the principal investigator, event number station, and other indexes.



#### **Project Web Sites**

Find more information about USAP projects by viewing individual project web sites.

- Home Page
- Station Schedules
- Air Operations
- Staffed Field Camps
- Event Numbering System

sight and will test the ice penetrating radar); 3) to conduct over-the-horizon (OTH) testing for both the platform and science payload.

#### **Deploying Team Members:**

- Robert Burns
- William Donovan
- Richard Hale (Co-PI)
- Lance Holly
- Shah Keshmiri (Co-PI)
- Andy Pritchard
- David Royer
- Jonathan Tom

#### **Austral High-Latitude Atmospheric Dynamics**

Program Manager: Dr. Vladimir Papitashvili

Event Number: A-110-M/S

**ASC POC/Implementer:** 

Chad Naughton



The aurora australis and Milky Way over the Elevated Station at Amundsen-Scott South Pole Station. Photo by Patrick Cullis.

Dr. Gonzalo Hernandez (Principal Investigator)

hernandez@uw.edu http://cedarweb.hao.ucar.edu/

#### **University of Washington**

Earth and Space Sciences Seattle, Washington

**Supporting Stations:** McMurdo Station, South Pole Station **Research Locations:** Arrival Heights, Atmospheric Research

Observatory

#### **Project Description:**

This project continues long-term observation, characterization, and understanding of high-latitude atmospheric motions, in particular mesospheric motions and thermospheric persistent vertical winds near Arrival Heights and simultaneously with those at South Pole and Mount John, NZ. Wintertime mesospheric kinetic temperature observations have shown the presence of dynamical coupling between the stratosphere and the upper regions of the atmosphere in the Southern Hemisphere. Results indicate that the dynamical processes leading to the stratospheric warming or cooling are already in place during the austral winter and the early mesospheric signals lead to the potential capability to estimate the springtime ozone hole.

#### **Field Season Overview:**

During the austral summer, field team members will deploy first to McMurdo Station to perform calibration and maintenance on equipment currently in place at Arrival Heights. From there they will proceed to Amundsen-Scott South Pole Station to complete the calibration and maintenance of



#### **Project Indexes**

Find information about current USAP projects using the principal investigator, event number station, and other indexes.



#### **Project Web Sites**

Find more information about USAP projects by viewing individual project web sites.

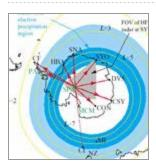
- Home Page
- Station Schedules
- Air Operations
- Staffed Field Camps
- Event Numbering System

equipment currently in place at the Atmospheric Research Observatory. In both locations, they will use high-resolution Fabry-Perot spectrometers to make simultaneous azimuthal observations of the individual line spectra of several upper-atmospheric trace species, specifically the hydroxyl radical and atomic oxygen. The observed Doppler shift of the emission lines provides a direct measure of line-of-sight wind speed; wind field structure can also be derived from these measurements. Simultaneously observed line widths provide a direct measurement of kinetic temperature. The goal is to observe, characterize, and understand high-latitude mesospheric and thermospheric motions, as well as the thermal structure of these regions. During the austral winter, the instruments at both locations operate in 24-hour data acquisition mode. During that time, USAP station technicians perform routine maintenance and monitor operations.

- Stephen Barlow
- Michael McCarthy (Co-PI)
- Bryan Venema



#### A VLF Beacon Transmitter At South Pole



#### **Program Manager:**

Dr. Vladimir Papitashvili

Event Number: A-108-S

#### **ASC POC/Implementer:**

**Chad Naughton** 

#### Dr. Umran Inan (Principal Investigator)

inan@nova.stanford.edu

http://www-star.stanford.edu/~vlf/south\_pole/south%20pole.htm

#### **Stanford University**

Department of Electrical Engineering Stanford, California

**Supporting Stations:** South Pole Station

Research Locations: South Pole science lab (B2)

#### **Project Description:**

This project addresses questions concerning upper atmospheric effects of solar proton pvents and magnetosphere/ionosphere coupling. Researchers plan to continue their measurements of both steady and burst precipitation of relativistic (greater than 300 Kiloelectronvolts (KeV)) electrons from Earth's magnetosphere using a very-low-frequency (VLF) beacon transmitter. In addition, the research team will measure the extent of relativistic electron precipitation by means of associated amplitude and phase variations on various Antarctic stations. The availability of the South Pole VLF beacon transmitter will synergistically enhance other Antarctic Upper Atmospheric research efforts, such as the Automatic Geophysical Observatory (AGO) program.

#### Field Season Overview:

This season, researchers plan to improve the hardware and software of the VLF beacon transmitter, prepare new hardware for the transmitter amplifiers, change out components on the transmission line, and repair the transmitter antenna. Team members will fly to Amundsen-Scott South Pole Station to complete their work, perform system tests, and to make comprehensive diagnostic measurements.

#### **Deploying Team Members:**



#### **Project Indexes**

Find information about current USAP projects using the principal investigator, event number station, and other indexes.



#### **Project Web Sites**

Find more information about USAP projects by viewing individual project web sites.

#### 2009-2010 Field Season

- Home Page
- Station Schedules
- Air Operations
- Staffed Field Camps
- Event Numbering System



#### ELF/VLF Observation Of Whistler-Mode Waves, Lightning Discharge, And Gamma-Ray Events From Palmer Station

Program Manager: Dr. Vladimir Papitashvili

Event Number: A-336-P

Rob Edwards

**ASC POC/Implementer:** 



ELF/VLF observations of lightning discharges, whistler-mode waves and electron precipitation at Palmer Station.

#### Dr. Umran Inan (Principal Investigator)

inan@nova.stanford.edu http://vlf.stanford.edu/research/whistler-mode-wave-studies-palmerstation-antarctica

#### **Stanford University**

Department of Electrical Engineering Stanford, California

**Supporting Stations:** Palmer Station

Research Locations: Terra Lab / Glacier antenna

#### **Project Description:**

Whistler-mode waves play a major role in controlling the dynamic evolution of relativistic electron populations in the Earth's radiation belts. They regularly penetrate the ionosphere and can be detected at ground-based stations. Because of its remoteness from anthropogenic electromagnetic noise sources, Palmer Station remains one of the most electromagnetically quiet ELF/VLF receiving sites in the world, allowing researchers to take full advantage of this extremely sensitive receiver system. The system records broadband data (full waveform data sampled at 100 kHz) as well as narrowband data (the demodulated amplitude and phase of narrowband VLF transmitter signals) 24 hours a day, 365 days a year. The scientific investigations involving these data are focused on magnetospherically generated whistler-mode waves; global lightning and thunderstorm activity; the characteristics of lightning discharges associated with terrestrial gamma ray flashes; and the ionospheric effects of gamma ray



#### **Project Indexes**

Find information about current USAP projects using the principal investigator, event number station, and other indexes.



#### **Project Web Sites**

Find more information about USAP projects by viewing individual project web sites.

- Home Page
- Station Schedules
- Air Operations
- Staffed Field Camps
- Event Numbering System

#### Field Season Overview:

Field Team Members will deploy to Palmer Station where they will perform annual maintenance and calibration of the VLF antenna and receiver. They are also planning to upgrade the portable hard drives to accommodate continuous data recording.



#### **ELF/VLF Observation In The Southern Pacific Ocean**

Program Manager: Dr. Vladimir Papitashvili

Event Number: A-327-N

Patricia Jackson

**ASC POC/Implementer:** 



The aurora australis and Milky Way over the Elevated Station at Amundsen-Scott South Pole Station. Photo by Patrick Cullis.

Dr. Umran Inan (Principal Investigator)

inan@nova.stanford.edu http://www-star.stanford.edu/~vlf/pars/pars.htm

## **Stanford University**

Department of Electrical Engineering Stanford, California

Supporting Stations: RV/IB Nathaniel B. Palmer

**Research Locations:** 

#### **Project Description:**

This research program addresses the need for very-low frequency (VLF) measurements at the geomagnetic conjugate point of the High-Frequency Active Auroral Research Program (HAARP) HF heating facility in Gakona, AK. Observations on the NBP contribute to current on-going studies of magnetospheric wave-injection, wave growth and amplification, and particle-loss mechanisms in the Earth's radiation belts. More specifically, the VLF receiver allows researchers to observe conjugate, ducted, whistler mode signals excited by HAARP and related triggered emissions and particle precipitation. In addition, the regularly scheduled cruises of the NBP provide access to the geomagnetic conjugate point for the central United States, a region of intense lightning activity and lightning-related phenomena.

## **Field Season Overview:**

The researchers plan to continue collecting data while the RVIB Nathaniel B Palmer is underway. USAP vessel technicians will schedule regular data acquisitions and archive the data onto external hard drives. The hard drives will be shipped to the home institution at the end of the cruise.



# **Project Indexes**

Find information about current USAP projects using the principal investigator, event number station, and other indexes.



# **Project Web Sites**

Find more information about USAP projects by viewing individual project web sites.

- Home Page
- Station Schedules
- Air Operations
- Staffed Field Camps
- Event Numbering System

C Return to Index

Program Manager:
Dr. Alexandra Isern

Event Number: T-295-M

NSF/EAR Award 1261833

Chad Naughton

**ASC POC/Implementer:** 

# **UNAVCO GPS Survey Support**



UNAVCO engineer Marianne Okal lays out navigation grid for the ROV SCINI using precision GPS. Photo by Joe Pettit.

Mr. Bjorn Johns (Principal Investigator)

johns@unavco.org http://facility.unavco.org/project\_support/polar/

#### **UNAVCO**

Wellington, Undefined

Supporting Stations: McMurdo Station

**Research Locations:** 

#### **Project Description:**

UNAVCO provides technical support and equipment for precision geodetic observations using GPS and terrestrial LiDAR technologies. Survey grade GPS receivers, terrestrial laser scanners and supporting power and communications systems for both high-precision campaign surveying and continuous data collection are available to project researchers. Infrastructure for this support includes a Real Time Kinematic (RTK) differential GPS broadcasting station covering McMurdo Sound, a repeater on Mt Erebus for GPS data retrieval from the Transantarctic Mountains and an Iridium satellite communications hub in Colorado. Technical support is provided for the Palmer Station GPS surveying system. Operation and maintenance is provided as needed for the NASA IGS stations MCM4 and PALM, the POLENET (ANET) remote GPS stations and GPS reference stations at WAIS Divide and South Pole Station.

#### **Field Season Overview:**

The field team will work out of the Crary Lab to provide sub-centimeter GPS support to science projects. Field team members will occasionally travel to field locations as support requirements dictate. They are also planning a brief visit to the Major Research Infrastructure (MRI) site at South Pole Station to perform maintenance on the Continuous GPS (CGPS) testbed site. In



# **Project Indexes**

Find information about current USAP projects using the principal investigator, event number station, and other indexes.



# **Project Web Sites**

Find more information about USAP projects by viewing individual project web sites.

- Home Page
- Station Schedules
- Air Operations
- Staffed Field Camps
- Event Numbering System

addition, UNAVCO will work closely with POLENET (G-079-M) at Byrd Field
Camp this season for the GPS portion of the POLENET network sites.

Deploying Team Members:

- Marianne Okal
- Joe Pettit

C Return to Index

# A Graduate Training Program In Antarctica: Integrative Biology And Adaptation Of Antarctic Marine Organisms

**Program Manager:** 

Event Number: B-301-M

**ASC POC/Implementer:** 

Dr. Roberta Marinelli

Addie Coyac



2008 course participants outside Scott's 1902 Discovery Hut at McMurdo Station. Photo by Deneb Karentz.

Dr. Deneb Karentz (Principal Investigator)

karentzd@usfca.edu http://antarctica.usc.edu/

#### **University of San Francisco**

Department of Biology San Francisco, California

Supporting Stations: McMurdo Station

Research Locations: Dry Valleys and McMurdo local area

#### **Project Description:**

This project is an international, advanced level, graduate training course that will be taught at McMurdo Station for one month during the austral summer. The goals of the course are to introduce students to the diversity of biological organisms in Antarctica, to study unique aspects of biology that permit life in extreme environments, and to provide the opportunitiy for scientists new to Antarctica to learn about and appreciate the logistical possibilities and constraints of working there.

#### **Field Season Overview:**

This is a large project with most participants new to Antarctic field research. The course provides special training sessions for laboratory and field safety. Students will take trips by helicopter to Cape Evans, some sea ice locations, and to the ice edge.

# **Deploying Team Members:**

Judith Connor



# **Project Indexes**

Find information about current USAP projects using the principal investigator, event number station, and other indexes.




# **Project Web Sites**

Find more information about USAP projects by viewing individual project web sites.

- Home Page
- Station Schedules
- Air Operations
- Staffed Field Camps
- Event Numbering System

- Vincent Denef
- Mark Denny
- William Dowd
- David Ginsberg
- Jimmy Lee
- James Leichter
- Alison Murray
- George Somero
- Blaire Steven



**Program Manager:** 

Event Number: G-078-M

**ASC POC/Implementer:** 

NSF/PLR-DoD MOA

Dr. Mark Kurz

John Rand

# **Dry Valley Seismic Project**



Ray Himmelsbach, Kevin Filiatrault and Will Burk installing a new seismic data digitizing system in a borehole close to Bull Pass in the Wright Valley. Photo by Jimmy Jackson.

Dr. Robert Kemerait (Principal Investigator)

kemerait@tt.aftac.gov http://www.afisr.af.mil/units/aftac/index.asp

#### **United States Air Force**

**AFTAC** 

Patrick AFB, Florida

**Supporting Stations:** McMurdo Station **Research Locations:** Dry Valleys

#### **Project Description:**

The Dry Valleys seismic project monitors regional and global seismicity. The Dry Valleys stations are part of the Air Force Technical Applications Center's (AFTAC) southern network, which accumulates near-real-time data from nine locations in the southern hemisphere. The data is telemetered to the National Data Center in Florida and made available to the international scientific community.

#### **Field Season Overview:**

The field team initially will make a day trip by helicopter to Bull Pass and Mount Newall to refuel diesel generators, and to perform annual engine, electrical, and technical, maintenance and inspections. Afterward, the team members will travel again by helicopter to establish temporary field camps at each station, where they will refuel the diesel generators and perform battery checks and general maintenance. When the work is finished, the team members will strike camp and return to McMurdo by helicopter.



# **Project Indexes**

Find information about current USAP projects using the principal investigator, event number station, and other indexes.



# **Project Web Sites**

Find more information about USAP projects by viewing individual project web sites.

- Home Page
- Station Schedules
- Air Operations
- Staffed Field Camps
- Event Numbering System

# Deploying Team Members: Mark Boris (Team Leader) Michael Brunk Brian Fox Damien Leppo Michael Stolp

C Return to Index

# Temporal Variability In Natural And Anthropogenic Disturbance Of McMurdo Station

**Program Manager:** 

Event Number: B-518-M

**ASC POC/Implementer:** 

Dr. Polly Penhale

Addie Coyac



The terrestrial sampling team (from left to right) Terry Palmer, Steve Sweet, Andrew Klein, and April Gossman. Photo by Ann Linsley.

Dr. Mahlon Kennicutt (Principal Investigator)

m-kennicutt@tamu.edu http://antarctica.geog.tamu.edu

#### **Texas A & M University**

Oceanography
College Station, Texas

Supporting Stations: McMurdo Station

Research Locations: On station and local sea ice

#### **Project Description:**

Antarctica represents perhaps one of the most carefully tended and strictly monitored habitats on Earth. Aside from the manifest desire to protect the flora, fauna and the atmosphere of a relatively pristine environment, there is the value the extreme southern latitudes provide as a virtual baseline barometer of global pollution. The Antarctic Treaty's Protocol on Environmental Protection, supplemented by the policies and practices of the nations who work and do science there, have combined to focus scrutiny on any anthropogenic impacts that can be foreseen or detected. This project collects a system of observations that should enable scientists to be more aware of any such impacts on both marine and terrestrial habitats in and around McMurdo Station. The observations are located precisely and tracked over time. Researchers use geographic information systems (GIS) techniques and geostatistical methods to organize these diverse data sets into a coherent, coordinated framework. The results should provide additional fundamental scientific information for developing a long-term strategy to document and minimize the impacts of future science and support operations on Antarctic resources and values.



# **Project Indexes**

Find information about current USAP projects using the principal investigator, event number station, and other indexes.



## **Project Web Sites**

Find more information about USAP projects by viewing individual project web sites.

- Home Page
- Station Schedules
- Air Operations
- Staffed Field Camps
- Event Numbering System

## **Field Season Overview:**

Project team members plan to continue their environmental monitoring program. McMurdo Station will serve as their base of operations for the season. Team members will travel by Piston Bully to dive sites where they will collect marine sediment samples. They will travel by pickup truck to collect terrestrial samples in the McMurdo Station vicinity. Samples will be processed and analyzed in the Crary Lab, and some samples may be shipped to the home institution for further analysis.

# **Deploying Team Members:**

- Larry Hyde
- Hae-Chol Kim
- Andrew Klein (Co-PI)
- Terence Palmer
- Stephen Sweet

C Return to Index

# Development Of A Remotely Operated Vehicle For Under-Ice Research In Polar Environments

**Program Manager:** 

Event Number: B-174-M

**ASC POC/Implementer:** 

Dr. Roberta Marinelli

John Rand



Bob Zook and Francois Cazenave launch the remotely operated vehicle SCINI through a 20 cm hole in the sea ice. The control center is set up in the Pisten Bully passenger compartment. Photo by Stacy Kim.

Dr. Stacy Kim (Principal Investigator) skim@mlml.calstate.edu http://scini.mlml.calstate.edu/

## San Jose State University

Moss Landing Marine Laboratories Moss Landing, California

**Supporting Stations:** McMurdo Station

Research Locations: Explorers Cove, Hut Point, Turtle Rock

#### **Project Description:**

In marine habitats worldwide, the zone between scuba-diving depths (to 40 meters) and surge-free depths (below 200 meters) is poorly studied. Remotely Operated Vehicles (ROVs) are often limited to deeper depths by wave surge that hampers the ability to maintain a fixed station. Under ice-covered seas, wave motion ranges from minimal to nonexistent. Sea ice also provides a stable platform from which to deploy and operate the ROV. ROVs previously needed a one-meter-diameter ice hole, requiring substantial logistical support. This project will deploy a ROV that fits through a 15-centimeter hole drilled with a hand-held power head, providing access to sites previously inaccessible to divers or standard ROVs. Using the ROV, researchers hope to map and measure historical, submerged structures; survey and photograph two deep, benthic communities; and to conduct general sonar mapping.

#### Field Season Overview:



# **Project Indexes**

Find information about current USAP projects using the principal investigator, event number station, and other indexes.



# **Project Web Sites**

Find more information about USAP projects by viewing individual project web sites.

- Home Page
- Station Schedules
- Air Operations
- Staffed Field Camps
- Event Numbering System

Researchers will be based out of McMurdo Station-- a three person engineering team going in at WinFly joined later by a three person science team. A PolarTREC teacher will join the team for six weeks. Some team members will redeploy during the austral winter. Researchers will establish one 2-week field camp near White Island, one 2-week field camp at Bay of Sails, an overnight at New Harbor, a day trip to Granite Harbor, helicopter recconaissance flights over the sea ice and Ross Ice Shelf to scope out locations for day trips in the vicinity of Heald Island, Bratina Island, Dailey Islands, and any other sea-ice crack areas. They will conduct local sea ice work at Cape Armitage (south and north sides, and offshore), the Jetty, WQB, Hut Point, Cinder Cones, Cape Evans, Turtle Rock, the Erebus Glacier Tongue, Turks Head, the Razorbacks, Tent Island, Inaccessible Island, Cape Royds, and several areas directly in front of the station including the sewer outfall. The team will dive with scuba and surface supply to test and observe the performance of the ROV. Team members will travel by Pisten Bully and snowmobile to and from outlying locations. They will use Crary Lab facilities, including the aquarium, refrigerators, freezers, hoods, tool and staging areas to assemble, test and modify the ROV, and to process science payloads.

- Isabelle Brissac
- Dustin Carroll
- Francois Cazenave
- Michele Cross
- Marco Flagg
- Kamille Hammerstrom
- David McPike
- Bob Zook (Co-PI)



# Collaborative Research: BICEP2 And SPUD - A Search For Inflation With Degree-Scale Polarimetry From The South Pole

Program Manager: Dr. Vladimir Papitashvili

Event Number: A-039-S

Chad Naughton

**ASC POC/Implementer:** 



The aurora australis and Milky Way over the Elevated Station at Amundsen-Scott South Pole Station. Photo by Patrick Cullis.

**Dr. John Kovac** (Principal Investigator)

jmkovac@cfa.harvard.edu http://www.cfa.harvard.edu/CMB/bicep2/

# **Harvard University**

Cambridge, Massachusetts

Supporting Stations: South Pole Station Research Locations: Dark Sector Lab

#### **Project Description:**

The Cosmic Gravitational-wave Background (CGB) imprints a signature in the polarization of the Cosmic Microwave Background (CMB). Detecting that signature is arguably the most important goal in cosmology today. BICEP is the first CMB polarimeter specifically designed to search for the signature of the CGB. Since 2006, BICEP has mapped about 2% of the sky that is uniquely free of galactic confusion. SPUD (Pryke A-149-S, aka "The Keck Array") is an array of receivers similar to BICEP2 and together they provide a further increase in mapping speed and the possibility of multiple frequencies. These receivers are more compact, use pulse tube cryogenic refrigerators rather than liquid helium, and share the former DASI mount near MAPO. This work comprises two projects: Clem Pryke's SPUD/Keck Array component (A-149), and John Kovac's BICEP2 component (A-039).

#### **Field Season Overview:**

Some of the Background Imaging of Cosmic Extragalactic Polarization (BICEP2) team will fly to Amundsen-Scott South Pole Station in mid-November to prepare Dark Sector Lab (DSL) space for the assembly and



# **Project Indexes**

Find information about current USAP projects using the principal investigator, event number station, and other indexes.



## **Project Web Sites**

Find more information about USAP projects by viewing individual project web sites.

- Home Page
- Station Schedules
- Air Operations
- Staffed Field Camps
- Event Numbering System

testing of the BICEP2 receiver, scheduled to arrive later that month, with additional team members. While preparations for the receiver are being made, parallel tasking will include installation of upgraded computers for BICEP control and data acquisition, and mechanical upgrades and maintenance to the BICEP telescope mount and brush seals. In late November, The BICEP2 receiver will be unpacked and brought into this DSL workspace where it can be opened for removal of shipping restraints and preparations for initial cooldown, to begin in the first week of December. Each cooldown requires 150 L of liguid nitrogen, 300 L of liquid helium, and seven to eight days. The receiver will be closed, cooled, and tested in the BICEP lab area by mid-December, and shortly thereafter will be installed on the BICEP telescope mount. The integrated BICEP2 telescope will then be tested for mechanical, cryogenic, and electronic noise performance in simulated observing conditions. This will be followed by calibrations using sources mounted on the rooftop mast of DSL and astronomical sources.

- Randol Aikin
- Jamie Bock
- Justus Brevik
- Charles Dowell
- Jonathan Kaufman
- Walter Ogburn
- Angiola Orlando
- Steffen Richter
- Chris Sheehy
- Rashmi Sudiwala
- Philip Wilson



# **Collaborative Research: Exploring A 2 Million-Year-Plus** Ice Climate Archive-Allan Hills Blue Ice Area (2MBIA)

**Program Manager:** 

Event Number: I-349-M

**ASC POC/Implementer:** 

Dr. Julie Palais

John Rand



Leigh Stearns mapping the Allan Hills Blue Ice Area in February 2004. Photo by Andrei Kurbatov.

# Dr. Andrei Kurbatov (Principal Investigator)

akurbatov@maine.edu http://cci.um.maine.edu/2MBIA/

## The University of Maine

Orono, Maine

Supporting Stations: McMurdo Station Research Locations: Allan Hills

#### **Project Description:**

Using a multidisciplinary team, researchers propose to develop new methods that will allow them to sample the record of polar climate change and greenhouse gas concentrations back to 2.5 million years ago, +/- 500,000 years, at the Allan Hills blue ice area. The objective is to extend the record of Antarctic climate and atmospheric greenhouse gas concentrations to include two important climate periods predating the deep ice-core records. Ideally, researchers hope to obtain detailed climate records for three time intervals: 1) The Termination 2 that occurred at the beginning of the Eemian period, i.e., marine isotope stage 5, ranging from 110 - 140 thousand years ago, in order to match the authoritative deep ice-core records from Antarctica; 2) approximately 100,000 year interval which covers the glacial – interglacial cycle within ice dated with flow models about one million years ago; and 3) the oldest known ice in the Allan Hills field, dated back about 2.5 million years ago.

#### **Field Season Overview:**

Researchers will travel from McMurdo Station to their field camp site by Twin Otter aircraft. Field work will be focused on the collection of three 100+ meter cores and sampling of ice along several horizontal trenches that



# **Project Indexes**

Find information about current USAP projects using the principal investigator, event number station, and other indexes.




# **Project Web Sites**

Find more information about USAP projects by viewing individual project web sites.

- Home Page
- Station Schedules
- Air Operations
- Staffed Field Camps
- Event Numbering System

provide surface expression of the core material. The first core will be taken from a site of presumed 110-140 ka ice. The second will target 1.0 Ma old ice. The third will be near the location of a 2.5 Ma meteorite layer. Researchers will also collect an array of twelve ice cores, 15 m long, along the ice flow line, and will resurvey GPS stakes from previous seasons. At the end of their season they will return to McMurdo Station with their collected samples, which will then be transported to their home institution.

- John Higgins
- Kristin Schild
- Nicole Spaulding
- Michael Waszkiewicz



# Mount Erebus Volcano Observatory III (MEVO III): Conduit Processes And Surveillance

**Program Manager:** 

Event Number: G-081-M

**ASC POC/Implementer:** 

Dr. Alexandra Isern

John Rand



Seismologist Pnina Miller from New Mexico Tech services a seismometer near the summit of the active volcano, Mount Erebus. Photo by Philip Kyle.

Dr. Phillip Kyle (Principal Investigator)

kyle@nmt.edu http://erebus.nmt.edu

# **New Mexico Institute of Mining and Technology**

Department of Earth & Environmental Science Socorro, New Mexico

Supporting Stations: McMurdo Station Research Locations: Mount Erebus

#### **Project Description:**

Mount Erebus—the southernmost active volcano in the world—has been the subject of NSF-sponsored research since the early 1970s. It is one of only a handful of volcanoes worldwide with a long-lived convecting lava lake. Access to this remote site made possible by McMurdo Station-based resources and the nature of the small Strombolian eruptions has made Mount. Erebus a model for volcanologists and their students. This project continues long-term surveillance using geophysical, geodetic and geochemical observatories to measure the seismicity, infrasound, gas emissions and deformation of the volcano. Researchers also continue investigations of the origin and nature of the ice cave systems on Mount. Erebus as an analog for possible cave systems on Mars. Ground-based LIDAR observations have recently been added to the project's suite of tools and techniques, enabling three-dimensional mapping of the crater, ice caves, and ice towers.

#### Field Season Overview:



# **Project Indexes**

Find information about current USAP projects using the principal investigator, event number station, and other indexes.




# **Project Web Sites**

Find more information about USAP projects by viewing individual project web sites.

- Home Page
- Station Schedules
- Air Operations
- Staffed Field Camps
- Event Numbering System

Team members will be transported by helicopter to an acclimitization camp at Fang Glacier. A few days later they will travel by snowmobile or helicopter to occupy their base of operations at the Lower Erebus Hut. During the austral summer months, field-based observations will include measuring emission rates of various gas species including CO2, SO2, radionuclides, trace gases and metals. These data will be used to evaluate the potential impact of gas emission from Erebus on the snow chemistry on the Antarctic Ice Sheets. Researchers will re-occupy a GPS network on the flanks and summit to examine any deformation that may have occurred. They will also use ground-based light detection and ranging (LIDAR) observations to map the interior of the crater, and to look at the dynamics of the lava lake.

- Marie Boichu
- Aaron Curtis
- Jedediah Frechette
- Christopher Harrison
- Laura Jones
- Melissa Kammerer
- Harry Keys
- Clive Oppenheimer



# **Collaborative Research: Multi-Instrument Studies Of Auroral Plasma Radiation**

**Program Manager:** 

Dr. Vladimir Papitashvili

**Event Number: A-128-S** 

Chad Naughton

**ASC POC/Implementer:** 



Direction-finding measurements of LF/MF/HF auroral radio emissions at South Pole.

Dr. James LaBelle (Principal Investigator)

jlabelle@einstein.dartmouth.edu http://www.dartmouth.edu/~spacephy/

#### **Dartmouth College**

Department of Physics & Astronomy Hanover, New Hampshire

Supporting Stations: South Pole Station

Research Locations: B2/V8 vault

#### **Project Description:**

The low-, mid-, and high-frequency (LF, MF, and HF) receiver installed at South Pole measures radio emissions of auroral origin in the frequency range of 50 to 5000 kHz. This includes the upper part of the whistler mode range and several critical ionospheric frequencies such as the plasma frequency, upper-hybrid frequency, electron gyrofrequency, and harmonics. Several types of natural auroral radio emissions occur in this range. For many of these auroral emissions, the generation mechanism and the cause of the observed wave structure remain mysteries. The South Pole is an ideal location for observing these signals because of the low level of man-made background noise.

#### **Field Season Overview:**

This season, researchers will perform routine maintenance on existing antennas by raising them above the accumulating snow and then updating the software on all computers. They will focus on collecting data from two of the receivers; the imaging receiver, and the swept programmable receiver. They will upgrade the direction finding receiver system to enable it to take on the function of the VIEW receiver and more extended capabilities. This



# **Project Indexes**

Find information about current USAP projects using the principal investigator, event number station, and other indexes.



# **Project Web Sites**


Find more information about USAP projects by viewing individual project web sites.

- Home Page
- Station Schedules
- Air Operations
- Staffed Field Camps
- Event Numbering System

upgrade will involve: 1) installation of a new antenna with coaxial cables leading from it to the science vault; 2) replacement of the direction finding receiver computer in the science vault; and 3) addition of disk capacity to the VIEW computer in the B2 science lab. The instruments will continue to operate year-round, and data will be sent to the home institution for analysis.

# **Deploying Team Members:**

Nicholas Bunch



# Collaborative Research: Antarctic Automatic Weather Station Program (AWS), 2007-2010

**Program Manager:** 

Event Number: O-283-M/S

**ASC POC/Implementer:** 

Dr. Peter Milne

John Rand



Margaret Automatic Weather Station installed on the Ross Ice Shelf, 79.99 degrees South 165.00 degrees West at 67.5 meters elevation. Photo by Jonathan Thom.

**Dr. Matt Lazzara** (Principal Investigator)

mattl@ssec.wisc.edu http://amrc.ssec.wisc.edu/aws.html

#### **University of Wisconsin Madison**

Space Science and Engineering Center/AMRC Madison, Wisconsin

**Supporting Stations:** McMurdo Station, South Pole Station **Research Locations:** McMurdo Station, South Pole Station, WSD

## **Project Description:**

This continuing project has established a network of automatic weather stations (AWS) on the antarctic continent and several surrounding islands. These facilities measure surface wind, pressure, temperature, and humidity. Some also track other atmospheric variables, such as snow accumulation and incident solar radiation. The data are transmitted by satellite to a number of ground stations and used for weather forecasting, climatology, general research, and support of the USAP, especially the Long Term Ecological Research programs at McMurdo and Palmer stations. The AWS network has grown from a small-scale program in 1980 into a significant and reliable data collection and retrieval system that is now indispensable for forecasting and research.

#### **Field Season Overview:**

Field team members will travel by helicopter and Twin Otter to install new and service existing weather stations on the Ross Ice Shelf and in West Antarctica. At the South Pole they will install a prototype AWS and service



#### **Project Indexes**

Find information about current USAP projects using the principal investigator, event number station, and other indexes.




# **Project Web Sites**

Find more information about USAP projects by viewing individual project web sites.

- Home Page
- Station Schedules
- Air Operations
- Staffed Field Camps
- Event Numbering System

existing AWS in the area. If resources are available, and depending on discussions with other researchers and with the NSF, team members will place new AWS on the East Antarctic Plateau, including along the International Trans Antarctic Scientific Expedition route. This group also works with the French, Japanese, Chinese, and British antarctic programs to install and service AWSs at sites around the continent. The data are made available to weather forecasters, Antarctic researchers, and climatologists worldwide.

- Nicole Schroeder
- George Weidner (Co-PI)
- Lee Welhouse



# Role Of Dehydration And Photoperiodism In Preparing An Antarctic Insect For The Polar Night

**Program Manager:** 

Dr. Peter Milne (acting)

Event Number: B-256-P

Rob Edwards

**ASC POC/Implementer:** 



Rick Lee, Luke Sandro, Dave Denlinger, Joe Rinehart, and Scott Hayward on the bow of the ARSV Laurence M. Gould, January 1, 2005. Photo courtesy of Rick Lee.

Dr. Richard Lee (Principal Investigator)

leere@muohio.edu

http://www.units.muohio.edu/cryolab/education/antarctic.htm

#### **Miami University**

Oxford, Ohio

Supporting Stations: Palmer Station

Research Locations: Palmer local islands

#### **Project Description:**

On the Antarctic Peninsula, climatic warming and glacial retreat have exacerbated both thermal and hydric stresses for terrestrial communities of plants and microarthropods. Winter survival for many polar organisms depends on a coordinated transition from feeding, growth, and reproduction during short summers, to an energy-conserving dormancy coupled with enhanced resistance to environmental extremes during winter. Many temperate species rely on photoperiodic cues to trigger physiologic retooling in advance of winter. However, few studies specifically address the role of photoperiodic timers in polar animals.

The midge, Belgica antarctica, is the southernmost free-living terrestrial insect. This extremophilic species and its location on the Antarctic Peninsula provide an excellent model system for investigating mechanisms of stress tolerance and the role of extreme photoperiodic changes in coordinating these seasonal adaptations. Researchers will use genomic and proteomic approaches to investigate the seasonal role of dehydration and photoperiodic cues in preparing a polar insect for winter survival. Specifically,



# **Project Indexes**

Find information about current USAP projects using the principal investigator, event number station, and other indexes.



# **Project Web Sites**

Find more information about USAP projects by viewing individual project web sites.

- Home Page
- Station Schedules
- Air Operations
- Staffed Field Camps
- Event Numbering System

they will study: 1. The role of aquaporins, dehydrins and cryoprotective dehydration in seasonal survival; and 2. the role of photoperiodism in preparing for winter.

#### **Field Season Overview:**

In this, the first of three field seasons, researchers will deploy to Palmer Station on the ARSV Laurence M. Gould. On island near stattion they will collect and conduct experimentation on larvae of the locally abundant midge species, the Belgica antarctica. At the end of their season, researchers will return to their home laboratories to begin cloning and sequencing of larval aquaporins, dehydrins and clock genes that will provide them with tools necessary for extended field studies during subsequent reseache seasons.

- Juanita Constible
- David Denlinger (Co-PI)
- Yuta Kawarasaki
- Nicholas Teets



**Program Manager:** 

Event Number: W-218-M

**ASC POC/Implementer:** 

Mr. Peter West

Eric Pohlman

# **Raptor Of The South**



Chris LInder. Photo by Mike Carlowicz.

Mr. Chris Linder (Principal Investigator)

chris@chrislinder.com http://www.chrislinder.com

Seattle, Washington

Supporting Stations: McMurdo Station Research Locations: Cape Crozier

#### **Project Description:**

This project seeks to increase public awareness and understanding of a historically misunderstood Antarctic bird, the South Polar Skua (Catharacta maccormicki). South Polar Skuas are powerful, stocky, gull-like seabirds. Although they spend most of their lives at sea, during the brief austral summer they raise their young on Antarctica's rocky shores. Some skuas nest near Adélie penguin colonies to take advantage of the abundant supply of penguin eggs and chicks from November to mid January. These skuas often use elaborate cooperative tactics to outsmart the nesting penguins. This predatory behavior, and the skuas' reputation for aggressively defending their own nests, has earned them the nickname "raptor of the south."

#### Field Season Overview:

Although countless popular books and movies have been devoted to penguins, the complete story of the South Polar Skua is relatively unknown to the public. This project will use still photographs and audio recordings to document the natural history of the birds nesting at several locations near McMurdo Station. Cape Bird is regarded as the classic location to study penguin-skua interactions, and researchers from NSF and Antarctica New Zealand (ANZ) have recently initiated a new study of how South Polar skua predation can limit the size of penguin subcolonies. Chris will spend several weeks in field camps with scientists studying this species.



#### **Project Indexes**

Find information about current USAP projects using the principal investigator, event number station, and other indexes.



## **Project Web Sites**

Find more information about USAP projects by viewing individual project web sites.

- Home Page
- Station Schedules
- Air Operations
- Staffed Field Camps
- Event Numbering System

C Return to Index

# Role Of Resource Legacy On Contemporary Linkages Between Biodiversity And Ecosystem Processes In A Cold Desert Ecosystem: The McMurdo Dry Valleys LTER Program

**Program Manager:** 

Event Number: B-420-M

**ASC POC/Implementer:** 

Dr. Roberta Marinelli

Rob Edwards



Kelly Deuerling collects a sample of wind-blown material in the Wright Valley. Photo by Kathy Welch.

#### Dr. W. Berry Lyons (Principal Investigator)

lyons.142@osu.edu http://www.mcmlter.org

## **Ohio State University**

Byrd Polar Research Center Columbus, Ohio

Supporting Stations: McMurdo Station Research Locations: Dry Valleys

#### **Project Description:**

The McMurdo Long Term Ecological Research (LTER) project will continue to investigate the McMurdo Dry Valleys as an end-member ecosystem and focus on the relative roles of legacy and extant processes on current biodiversity and ecosystem structure and function. Researchers from this project will monitor the inorganic geochemistry of waters collected from the glaciers, streams, ponds, and lakes of the Dry Valleys; study upland seeps and ponds to gain a better understanding of their hydrologic and geochemical controls; and continue to work with co-Pls conducting lake, stream, and glacier sampling programs.

#### **Field Season Overview:**

During the upcoming LTER field season researchers will travel to various sites within the Dry Valleys to collect water, snow, and sediment samples. They will travel by foot, or will make day trips by helicopter from McMurdo Station or Lake Hoare to the sampling sites. In addition to their routine sample collections, they will work in the moats of Lakes Fryxell and Hoare to



# **Project Indexes**

Find information about current USAP projects using the principal investigator, event number station, and other indexes.




## **Project Web Sites**

Find more information about USAP projects by viewing individual project web sites.

- Home Page
- Station Schedules
- Air Operations
- Staffed Field Camps
- Event Numbering System

study the movement of water under the ice cover, and lake surface circulation. At Lakes Hoare, Bonney, Fryxell and F6 they will collaborate with the limno and stream teams. In addition, they will travel to upland pond sites within the Dry Valleys to collect additional water samples. The chemical analysis of lake, stream, glacier, and other samples will be done at the Crary Lab using the Dionex IC and Shimadzu instruments. After processing, samples will be stored at Crary Lab until they are either disposed of or returned to researchers home institutions in the U.S. Most samples and equipment will be shipped back to the U.S. on the resupply vessel.

- Devin Castendyk
- Luigi Michaud
- Fred Ogden
- Kathy Welch (Team Leader)



# Palmer Long Term Ecological Research (LTER): Looking Back In Time Through Marine Ecosystem Space, Physical Oceanography Component

**Program Manager:** 

Event Number: B-021-L NSF/PLR Award 0823101

**ASC POC/Implementer:** 

Dr. Lisa Clough

Addie Coyac



The aurora australis and Milky Way over the Elevated Station at Amundsen-Scott South Pole Station. Photo by Patrick Cullis.

Dr. Doug Martinson (Principal Investigator)

dgm@ldeo.columbia.edu http://www.lternet.edu/sites/pal/

#### **Columbia University**

Lamont-Doherty Earth Observatory Palisades. New York

Supporting Stations: ARSV Laurence M. Gould

Research Locations: West Antarctic Peninsula, Charcot Island

#### **Project Description:**

This LTER component takes responsibility for processing and analyzing hydrographic data. The data are used to describe the hydrography and circulation in the Palmer area in particular, and the western Antarctic Peninsula region in general, with a focus on developing circulation and coupled physical-biological models. The Antarctic shelf regions are influenced by circumpolar deep waters and the circulation pattern in the region shows large-scale flows influenced by topography.

#### **Field Season Overview:**

The ARSV Laurence M. Gould will serve as the platform for the austral summer LTER cruise. Gould science support technicians will assist science team members with the deployment of nets, trawls, acoustic samplers, and hydrographic gear, including XBTs, XCTDs. In addition, five physical oceanographic moorings will be serviced on the cruise. Samples and data will be returned to the home institution for analysis.



# **Project Indexes**


Find information about current USAP projects using the principal investigator, event number station, and other indexes.



# **Project Web Sites**

Find more information about USAP projects by viewing individual project web sites.

- Home Page
- Station Schedules
- Air Operations
- Staffed Field Camps
- Event Numbering System



# Ice Cores, Translucent Truths From The Antarctic Ice Sheet

**Program Manager:** 

Event Number: W-217-M

**ASC POC/Implementer:** 

Mr. Peter West

Eric Pohlman



Anna McKee printing in her studio. Photo courtesy of Paul McKee.

Ms. Anna McKee (Principal Investigator)

annak@drizzle.com http://www.annamckee.com

Seattle, Washington

**Supporting Stations:** McMurdo Station

Research Locations: WAIS Divide Field Camp

#### **Project Description:**

The artist will observe the land and glacier environment, the camp infrastructure, and the science and coring operations at the USAP field camp supporting the WAIS Divide ice core project. She will collect source materials to create a suite of etchings and multi-media prints back home in her studio. The artwork will be exhibited, documented in a catalog, and shared with the public and middle school classrooms through a series of artist talks and presentations.

#### **Field Season Overview:**

Anna will travel from McMurdo Station to the WAIS Divide field camp. While there she will sketch and take photographs and video footage as weather allows. She plans to take a three kilomtere walk from the camp to mark the length of the ice core, which she will document through photos and video. She will interview science and support personnel and will participate in field experiments.



# **Project Indexes**

Find information about current USAP projects using the principal investigator, event number station, and other indexes.



# **Project Web Sites**

Find more information about USAP projects by viewing individual project web sites.

- Home Page
- Station Schedules
- Air Operations
- Staffed Field Camps
- Event Numbering System

C Return to Index

Program Manager: Dr. Vladimir Papitashvili

Event Number: A-104-S

Chad Naughton

**ASC POC/Implementer:** 

# **Antarctic Auroral Imaging**



Dayside auroral imaging at South Pole. Photo by Charles Kaminski.

Dr. Stephen Mende (Principal Investigator)

mende@ssl.berkeley.edu http://sprg.ssl.berkeley.edu:80/atmos/

#### **University of California Berkeley**

Space Sciences Laboratory Berkeley, California

Supporting Stations: South Pole Station


**Research Locations:** 

#### **Project Description:**

More information about the electrodynamics of the polar cap region and the region's role in coupling the solar wind with the Earth's magnetosphere, ionosphere, and thermosphere is necessary to understand the Sun's influence on the structure and dynamics of Earth's upper atmosphere. The following measurements are central to this understanding: electric field convection pattern across the polar cap; and knowledge of the atmospheric response to high-latitude wave and particle energy inputs during both geomagnetically quiet and disturbed situations. To study the coupling of the solar wind to ionospheric and magnetospheric processes, the Automatic Geophysical Observatory (AGO) network uses instruments at six polar-plateau locations as well as optical and radio-wave auroral imagers, magnetometers, and narrow- and wide-band radio receivers.

#### Field Season Overview:

A USAP research associate will monitor and maintain the instrument during the winter. Data are transmitted daily to the home institution for analysis.





# **Project Indexes**

Find information about current USAP projects using the principal investigator, event number station, and other indexes.



# **Project Web Sites**

Find more information about USAP projects by viewing individual project web sites.

2009-2010 Field Season

Other Information:

- Home Page
- Station Schedules
- Air Operations
- Staffed Field Camps
- Event Numbering System

# **Balloon Array For RBSP Relativistic Electron Losses** (BARREL)

**Program Manager:** 

Dr. Vladimir Papitashvili

**Event Number:** A-144-M

Addie Coyac

**ASC POC/Implementer:** 



Hand launch of small balloon payload at SANAE in January 2005. Photo by John Sample.

Dr. Robyn Millan (Principal Investigator) robyn.millan@dartmouth.edu

http://www.dartmouth.edu/~barrel

# **Dartmouth College**

Physics and Astronomy Hanover, New Hampshire

Supporting Stations: McMurdo Station Research Locations: Williams Field

#### **Project Description:**

Balloon Array for RBSP Relativistic Electron Losses (BARREL) is a multipleballoon investigation that will study electron losses from Earth's Van Allen Radiation Belts. Atmospheric losses of relativistic electrons play an important role in radiation belt dynamics. Precipitation into the atmosphere may even completely deplete the radiation belts during the main phase of some geomagnetic storms. BARREL is the first "Living with a Star Geospace Mission of Opportunity" and will support NASA's Radiation Belt Storm Probes (RBSP) mission. Researchers will address the following science objectives: (1) Determine the total electron loss rate by simultaneously measuring relativistic electron precipitation over a range of local times; (2) Directly test models of wave-particle interactions by combining precipitation measurements with simultaneous RBSP in situ wave and energetic particle measurements; (3) Determine the relative importance of different classes of precipitation and their associated precipitation mechanisms for different magnetic activity levels; and (4) Determine the spatial extent and spatial structure of precipitation.

#### Field Season Overview:



# **Project Indexes**

Find information about current USAP projects using the principal investigator, event number station, and other indexes.




# **Project Web Sites**

Find more information about USAP projects by viewing individual project web sites.

- Home Page
- Station Schedules
- Air Operations
- Staffed Field Camps
- Event Numbering System

The project team will be housed at McMurdo and commute to the Williams Field launch facility. With support from Nasa's launch contractor (CSBF, Columbia Scientific Balloon Facility, A-145), they will conduct a test campaign launching five small balloon payloads to demonstrate the instrument design, operations and launch procedures.

- Brett Anderson
- Max Comess
- Xinqing Liang
- Michael McCarthy (Co-PI)
- David McGaw
- Amanda Robison
- Karl Yando



# **Balloon-Borne Experiment With A Superconducting Spectrometer (BESS)**

**Program Manager:** 

Dr. Vladimir Papitashvili

Event Number: A-140-M

Addie Coyac

**ASC POC/Implementer:** 



Shrouded in solar panels, the BESS payload dangles from the "Boss" launch vehicle. The balloon is being filled in the background. Photo courtesy of John Mitchell.

Dr. John Mitchell (Principal Investigator)

john.w.mitchell@nasa.gov http://lheawww.gsfc.nasa.gov/docs/gamcosray/hecr/BESS/BESS.html

### **National Aeronautics and Space Administration**

Goddard Space Flight Center Greenbelt, Maryland

Supporting Stations: McMurdo Station

Research Locations: Long Duration Balloon Facility, Williams Field

### **Project Description:**

BESS is a joint Japanese-U.S. project to search for antimatter in cosmic radiation. BESS measures the energy spectra of cosmic-ray antiprotons, searches for anti-nuclei, and provides fundamental data on light cosmic-ray elements and isotopes. The antimatter search may provide answers to questions of cosmological significance regarding the nature of the Universe. BESS-Polar I flew for 8.5 days in 2004. BESS-Polar II flew for 30 days in 2007-08 and returned its primary science data for 24.5 days with the superconducting magnet energized. Cosmic-ray antiprotons will be measured more precisely than during the previous solar minimum, and the search for cosmic antimatter will be three times more sensitive.

### **Field Season Overview:**

This season, researchers and Nasa launch contractor CSBF (Columbia Scientific Ballooning Facility, A-145) will attempt to recover the BESS-Polar II. Its flight in 2007-08 was terminated over the West Antarctic Ice Sheet (WAIS). The descent was tracked from balloon termination to landing. The



### **Project Indexes**

Find information about current USAP projects using the principal investigator, event number station, and other indexes.




### **Project Web Sites**

Find more information about USAP projects by viewing individual project web sites.

- Home Page
- Station Schedules
- Air Operations
- Staffed Field Camps
- Event Numbering System

instrument landed upright with very little lateral motion, evidence of low surface winds, and the parachute released automatically. The chase plane made two passes over the landing site to obtain the exact location and to facilitate photographs of the site and payload. Project team members will accompany CSBF and RPSC field camp staff to the WAIS Divide camp where recovery efforts will be staged.

- Thomas Hams
- Yasuhiro Makida
- Koji Yoshimura (Co-PI)



# The Antarctic Geospatial Information Center: Collecting, Creating, Delivering And Archiving For The Community

**Program Manager:** 

Event Number: T-434-M

**ASC POC/Implementer:** 

Dr. Alexandra Isern

Chad Naughton



The aurora australis and Milky Way over the Elevated Station at Amundsen-Scott South Pole Station. Photo by Patrick Cullis.

Mr. Paul Morin (Principal Investigator)
Ipaul@umn.edu
http://www.agic.umn.edu

### **University of Minnesota**

Geology & Geophysics St. Paul, Minnesota

Supporting Stations: McMurdo Station Research Locations: Taylor Valley

### **Project Description:**

The Antarctic Geospatial Information Center (AGIC) team will collect highresolution GPS points for use in georeferencing existing air photography in the McMurdo Dry Valleys. The resulting photos will be used to create a mosaic and support science and operations activities.

### **Field Season Overview:**

A geographic information system (GIS) student will arrive at McMurdo Station in mid-December to provide GIS support to science and operations activities. A GIS analyst will arrive later that month to assist the student and to prepare for field work. Other team members will arrive at McMurdo in early January. They will break into thee teams of two people. Each team will spend about ten days at the fixed field camps in Taylor Valley, traveling by helocopter to locations around the southern Dry Valleys to collect ground control. Team members will also spend about five days making day trips around Ross Island collecting GPS ground control points.

### **Deploying Team Members:**



### **Project Indexes**

Find information about current USAP projects using the principal investigator, event number station, and other indexes.



### **Project Web Sites**

Find more information about USAP projects by viewing individual project web sites.

- Home Page
- Station Schedules
- Air Operations
- Staffed Field Camps
- Event Numbering System

- Bradley Herried
- Michelle LaRue
- Ziggy Malolepszy
- Brent Pellinen
- Claire Porter

C Return to Index

### IPY: Improving The Public's Understanding Of Polar Research Through Hands-On Fellowships For Science Journalists In The Arctic And Antarctic

Program Manager:
Ms. Valentine Kass

Event Number: Y-609-P

Rob Edwards

**ASC POC/Implementer:** 



The aurora australis and Milky Way over the Elevated Station at Amundsen-Scott South Pole Station. Photo by Patrick Cullis.

Dr. Christopher Neill (Principal Investigator)

cneill@mbl.edu http://www.mbl.edu/sjp

### Marine Biological Laboratory (MBL)

The Ecosystems Center Woods Hole, Massachusetts

**Supporting Stations:** Palmer Station **Research Locations:** Antarctic Peninsula

### **Project Description:**

Each year, three science-journalism fellows from the Marine Biological Laboratory (MBL) in Woods Hole, Mass. are selected to travel to the Palmer Station Long-Term Ecological Research (LTER) site in Antarctica to spend two-to-four weeks participating in Antarctic research. This effort provides a small but highly selective and skilled group of journalists an unmatched opportunity to experience, compare, contrast, and ultimately report on the research conducted at both poles.

### **Field Season Overview:**

Field team members will travel on the ARSV Laurence M.Gould to Palmer Station for a period of two to four weeks during the austral summer. They will work with LTER scientists studying the effects of climate change and ecosystem function on the Antarctic Peninsula. Team members will participate in censuses and other studies of breeding penguins, and in sampling of plankton and water column optical, chemical and physical properties with marine ecologists working at Palmer Station. In the lab, they



### **Project Indexes**

Find information about current USAP projects using the principal investigator, event number station, and other indexes.




### **Project Web Sites**

Find more information about USAP projects by viewing individual project web sites.

- Home Page
- Station Schedules
- Air Operations
- Staffed Field Camps
- Event Numbering System

will assist scientists and students with analyses of samples for properties such as bacterial abundance, chlorophyll, nutrients and zooplankton.

- Scott Canon
- Jason Orfanon
- Angela Posada-Swafford



### Collaborative Research: The Ecological Role Of A Poorly Studied Antarctic Krill Predator, The Humpback Whale (Megaptera Novaeangliae)

Program Manager:
Dr. Roberta Marinelli

Event Number: B-249-N

John Evans

**ASC POC/Implementer:** 



The aurora australis and Milky Way over the Elevated Station at Amundsen-Scott South Pole Station.

### Dr. Douglas P Nowacek (Principal Investigator)

dpn3@duke.edu http://www.nicholas.duke.edu/antarctica/

### **Duke University**

Photo by Patrick Cullis.

Duke University Marine Laboratory Beaufort, North Carolina

Supporting Stations: RV/IB Nathaniel B. Palmer

Research Locations: Bransfield Strait, Dallman Bay, Gerlache Strait,

Neumayer Channel, Vernadsky and Argentine Islands

### **Project Description:**

The near extirpation of baleen whales from Antarctic waters during much the 20th century led to increased availability of krill for other predators in the Antarctic marine ecosystem. Several krill-dependant seal and penguin populations increased dramatically as a result. Over the past decade however, overall krill abundance has decreased significantly in the Peninsula, Krill predators are especially vulnerable to variability in prey populations and have been shown to alter their demography in response to changes in prey availability. How these changes cascade to other ecosystem components such as apex predators remain poorly understood. This project will use novel non-invasive tagging technology combined with traditional fisheries acoustics methods to quantify the types and frequency of prey consumed and daily consumption rates of a poorly understood yet ecologically integral and recovering krill predator in the Antarctic, the humpback whale.



### **Project Indexes**

Find information about current USAP projects using the principal investigator, event number station, and other indexes.



### **Project Web Sites**

Find more information about USAP projects by viewing individual project web sites.

- Home Page
- Station Schedules
- Air Operations
- Staffed Field Camps
- Event Numbering System

### Field Season Overview:

Researchers will travel on the ARSV Laurence M. Gould (LMG) where they will conduct ship-based surveys to find humpback whales in the nearshore waters off the Western Antarctic Peninsula. During the day, five teams will be organized: one team will conduct whale visual observations from bridge of the LMG; a second team will conduct hydrographic and krill patch surveys using the Acoustic Doppler Current Profiler (ADCP), the Multiple Open/Closing Net and Environmental Sampling System (MOCNESS) and the Conductivity Temperature Depth (CTD) rosette. The other three teams will use Zodiac inflatable boats to conduct DTag deployment and retrieval, photo identification, and focal follows of humpback whales. In addition they will conduct fine-scale acoustic krill patch studies using towed hydro-acoustic gear, and will use multi-beam echosounders to measure the size and shape of krill patches At night a survey team will continue surveys of currents, hydrography and krill patches; and will continue to track any tagged whales via the VHF beacon.

- Alessandro Bocconcelli
- Ari Friedlaender (Co-PI)
- Patrick Halpin (Co-PI)
- Elliott Hazen
- Lindsey Peavey
- Andrew Read
- Alison Stimpert
- Reny Tyson
- Selina Vaage
- Danielle Waples
- Colin Ware
- Andrew Westgate
- Meng Zhou (Co-PI)
- Yiwu Zhu



### Collaborative Research: A Broadband Seismic Experiment To Image The Lithosphere Beneath The Gamburtsev Mountains, East Antarctica

**Program Manager:**Dr. Vladimir Papitashvili

Event Number: G-055-M

Leslie Blank

**ASC POC/Implementer:** 



The aurora australis and Milky Way over the Elevated Station at Amundsen-Scott South Pole Station. Photo by Patrick Cullis.

### Dr. Andy Nyblade (Principal Investigator)

andy@geosc.psu.edu http://epsc.wustl.edu/seismology/GAMSEIS/index.html

### **Pennsylvania State University**

Dept. of Geosciences University Park, Pennsylvania

Supporting Stations: McMurdo Station

Research Locations: Acclimitization (ACK) camp, AGAP South

### **Project Description:**

This project seeks to collect detailed, passive seismic data on the Gamburtsev Mountains. Analysis of the data is expected to clarify the seismic constraints on crustal and upper mantle structure beneath and surrounding these mountains, processes that support the high elevation of this region, regional distribution of heat flow, and the tectonic framework of the interior of the East Antarctic shield. The information will help address four, fundamental geophysical questions regarding this region: 1) How have the Gamburtsev Mountains formed at an intraplate location, without a straightforward plate-tectonic mechanism? 2) What is the role of topography and heat flow in the formation of continental ice sheets in East Antarctica? 3) What is the geologic and tectonic history of the East Antarctic craton? 4) How do tectonics and regional heat flow control the formation, distribution, and stability of subglacial lakes in East Antarctica?

### **Field Season Overview:**

Field work began during the 2007-08 season with the deployment of ten



### **Project Indexes**

Find information about current USAP projects using the principal investigator, event number station, and other indexes.



### **Project Web Sites**

Find more information about USAP projects by viewing individual project web sites.

- Home Page
- Station Schedules
- Air Operations
- Staffed Field Camps
- Event Numbering System

stations, and continued during the 2008-09 season with the servicing of these stations and the deployment of 16 additional stations including two seismic stations (GM06 and GM07) operated by Nippon Institute of Polar Research (NIPR). This season researchers plan to: 1) Service six USAP stations (P061, P090, N140, N215, GM05, AGO1); 2) service the two NIPR stations (GM06, GM07); 3) move two USAP stations to new locations (AGO3 and N100); and 4) demobilize 16 stations. These last 16 stations, and all ancillary equipment, will need to be transported to BYRD camp prior to their being used for the POLENET (G-079) project.

- Samantha Hansen
- Masaki Kanao
- Andrew Lloyd
- Amanda Lough
- Glenn Osburn
- Atsushi Watanabe



### **IRIS/PASSCAL Seismic Support**



The aurora australis and Milky Way over the Elevated Station at Amundsen-Scott South Pole Station. Photo by Patrick Cullis.

### **Program Manager:**

Dr. Alexandra Isern

**Event Number:** T-299-M NSF/EAR Award 1261681

**ASC POC/Implementer:** Chad Naughton

### Undefined Timothy Parker (Principal Investigator)

tparker@passcal.nmt.edu http://www.passcal.nmt.edu/content/polar

Socorro, New Mexico

**Supporting Stations:** McMurdo Station

Research Locations: Varies with science projects this group assists

### **Project Description:**

The IRIS Program for Array Seismic Studies of the Continental Lithosphere (PASSCAL) Instrument Center and EarthScope USArray Array Operations Facility (AOF) at New Mexico Institute of Mining and Technology support cutting-edge seismological research into Earth's fundamental geological structure and processes. The facility provides instrumentation to NSF-funded seismological projects in Antarctica and elsewhere. Antarctic and arctic projects comprise five to ten percent of all the projects PASSCAL supports worldwide.

### **Field Season Overview:**

This year, PASSCAL field team members will support Andy Nyblade's East Antarctica project (G-055), Prasad Gogineni's two projects on the West Antarctic Ice Sheet (I-188, I-189), the vessel-based LARISSA project (Ted Scambos C-514, Maria Vernet C-246, and Gene Domack C-515), Terry Wilson's POLENET project (G-079) based at Byrd Field Camp, as well as other events that request support.

### **Deploying Team Members:**

Pnina Miller



### **Project Indexes**

Find information about current USAP projects using the principal investigator, event number station, and other indexes.



### **Project Web Sites**

Find more information about USAP projects by viewing individual project web sites.

- Home Page
- Station Schedules
- Air Operations
- Staffed Field Camps
- Event Numbering System

C Return to Index

# Collaborative Research In IPY: Abrupt Environmental Change In The Larsen Ice Shelf System, A Multi-Disciplinary Approach -- Cryosphere And Oceans (LARISSA)

**Program Manager:** 

Event Number: C-514-E/N

**ASC POC/Implementer:** 

Adam Jenkins / Melissa Rider

Dr. Sonia Esperanca



Mapple Glacier flowing into the Larssen B embayment, an area formerly covered by a thick shelf of ice that disintegrated in 2002. Photo

Dr. Erin Pettit (Principal Investigator)
pettit@gi.alaska.edu
http://iceshelf.wordpress.com/

### **University of Alaska Fairbanks**

Fairbanks, Alaska

by Ted Scambos.

Supporting Stations: Special Project, RV/IB Nathaniel B. Palmer

Research Locations: Bruce Plateau, Antarctic Peninsula

### **Project Description:**

The LARsen Ice Shelf System, Antarctica (LARISSA) project will bring an international, interdisciplinary team together to address a significant regional problem with global change implications, the abrupt environmental change in Antarctica's Larsen Ice Shelf System. The goals of the Cryosphere and Oceans project under the LARISSA multi-disciplinary effort are: 1) the understanding of glacier response after ice shelf loss; 2) ice-ocean interaction in a warming climate system; and 3) long-term climate history from the ice core record in the northern Peninsula region. The study region, the Larsen B Ice Shelf embayment, has seen dramatic changes in the past decade, including the loss of much of the ice shelf in early 2002. Since then, glaciers in the area of shelf-ice loss have accelerated significantly, and lost part of their mass to the ocean. However, a section of the ice shelf remains in the south; and glaciers in this area have shown almost no changes as yet. Researchers on the field camp segment of the LARISSA project will conduct an ice-penetrating radar and GPS survey of a potential deep ice core site on



### **Project Indexes**

Find information about current USAP projects using the principal investigator, event number station, and other indexes.



### **Project Web Sites**

Find more information about USAP projects by viewing individual project web sites.

### 2009-2010 Field Season

Other Information:

- Home Page
- Station Schedules
- Air Operations
- Staffed Field Camps
- Event Numbering System

the Antarctic Peninsula in order to measure ice thickness, topography, and accumulation variations across a ~8 km x 8 km site. The data acquired will provide information to the ice core researchers on the best sites to drill for high-quality ice core.

### **Field Season Overview:**

C-514-N Researchers plan to instrument glaciers in both sections of the Larsen B embayment, and the remnant shelf, to observe ongoing, continuing responses. A series of ocean buoy installations will track the interaction of ocean currents and the ice shelf and glacial fronts, and will examine changes in temperature and salinity in the continental shelf regions distal from the Larsen B. Lastly, researcherw will obtain an ice core at the ice ridge above the Larsen B and C shelves for an analysis of the past several millennia of climate change, and for comparison of past responses of the ice shelf (from Marine Geology) with past climate events recorded in the ice core.

C-514-E In phase one, a three-person team will depart from Port Stanley, Falkland Islands, aboard a Dash-7 aircraft to Rothera Station. There, they will collect their equipment, delivered earlier by the R/V Nathaniel B. Palmer (NBP), and will travel by Twin Otter to their field site on the Bruce Plateau. They will establish a field camp with Scott Tents, a small generator, one snowmobile and a nansen sled. They plan to conduct ~30 km of detailed radio-echo sounding, ground penetrating radar, and GPS surveys, and set up a bamboo stake system to guide the ice core camp personnel to the best drill site(s). They will return to Rothera by Twin Otter, and will subsequently fly to Punta Arenas, Chile. In phase two, a separate five-person ice core drilling team will depart from Punta Arenas, Chile, aboard a Dash-7 aircraft to Rothera Station. There, this team will consolidate equipment also delivered by the NBP, and will travel to the Bruce Plateau field site by Twin Otter. This group will establish a field camp which will focus around a geodesic dome housing an ice core drill. The team will retrieve up to 500 meters of ice core from this location then close the camp and return all equiment to Rothera Station. The team will depart Antarctica via Port Stanley, Falkland Islands, aboard Dash-7 aircraft.

- Roberto Filippi
- Terence Haran
- Vladimir Mikhalenko
- Ronald Ross
- Ellen Thompson
- Lonnie Thompson
- Debra Tillinger
- Martin Truffer (Co-PI)
- Victor Zagorodnov

### The Role Of Resource Legacy On Contemporary Linkages Between Biodiversity And Ecosystem Processes In A Cold Desert Ecosystem: The McMurdo Dry Valley LTER Program

**Program Manager:** 

Dr. Peter Milne (acting)

**Rob Edwards** 

Event Number: B-422-M

**ASC POC/Implementer:** 



Helicopter putting in the field team at Lake Vida when the temperature was -48 C.

Dr. John Priscu (Principal Investigator)

jpriscu@montana.edu http://www.homepage.montana.edu/~lkbonney/

### **Montana State University Bozeman**

Land Resources and Environmental Sciences Bozeman, Montana

Supporting Stations: McMurdo Station

Research Locations: McMurdo Station, Dry Valleys

### **Project Description:**

The McMurdo Long Term Ecological Research (LTER) projects will continue to investigate the McMurdo Dry Valleys as an end-member ecosystem and focus on the relative roles of legacy and extant processes on current biodiversity and ecosystem structure and function. This project will continue long-term measurements of the biological, chemical, and physical properties of McMurdo Dry Valley lakes and lake ice, with special emphasis on LTER core-research areas.

### Field Season Overview:

The field team members will begin operations in the Crary Laboratory. After an initial set-up period, the team will travel via helicopter to the McMurdo Dry Valleys, where they will periodically occupy the field camps at Lakes Fryxell, Hoare, and Bonney. The team's field season will consist of two sampling rotations between these camps. The first rotation will begin at Lake Fryxell in early November, move via helicopter to Lake Hoare the third week of November, and again via helicopter to Lake Bonney the fourth week of November. The second round of sampling will follow the same lake rotation.



### **Project Indexes**

Find information about current USAP projects using the principal investigator, event number station, and other indexes.



### **Project Web Sites**

Find more information about USAP projects by viewing individual project web sites.

### 2009-2010 Field Season

Other Information:

- Home Page
- Station Schedules
- Air Operations
- Staffed Field Camps
- Event Numbering System

Members of the field team will travel on foot or take day trips via helicopter from their field camps to other sampling sites in the Dry Valleys, including Lake Vanda and Don Juan Pond to collect water samples, the Canada Stream to collect water and particulate matter samples, and the ice edge to calibrate a Seabird CTD instrument. Samples will be processed and analyzed at the field camps and at the Crary Laboratory at the end of the field season. Some samples will be shipped to the home institution for further analysis.

- Amy Chiuchiolo (Team Leader)
- Alexander Michaud
- Loralee Ryan
- Trista Vick



### **Cosmic Ray Energetics And Mass (CREAM)**



**Program Manager:**Dr. Vladimir Papitashvili

Event Number: A-137-M

**ASC POC/Implementer:** 

Addie Coyac

The CREAM team with the ballooncraft while the balloon is being inflated for the launch in December 2007. Photo by Eun-Suk Seo.

Dr. Eun-Suk Seo (Principal Investigator)

seo@umd.edu

http://cosmicray.umd.edu/cream/

### **University of Maryland**

Institute for Physical Science and Technology College Park, Maryland

Supporting Stations: McMurdo Station Research Locations: Williams Field

### **Project Description:**

CREAM (Cosmic Ray Energetics and Mass) is a balloon-borne science payload designed to study the origins of cosmic rays. The instrument is configured with state-of-the-art particle detectors to measure cosmic-ray composition from protons to iron nuclei over the energy range of approximately 10 Teraelectronvolts (TeV) to 10 Petaelectronvolts (PeV). The goal is to observe cosmic-ray spectral features and/or abundance changes as a function of energy that might signify a limit to supernova acceleration. A command data module developed by the NASA/Wallops Flight Facility accompanies the science payload.

### Field Season Overview:

The CREAM project will be based out of McMurdo Station and will stage operations at Willy Field. Following a successful flight, researchers hope to recover all or part of the ballooncraft.

### **Deploying Team Members:**



### **Project Indexes**

Find information about current USAP projects using the principal investigator, event number station, and other indexes.



### **Project Web Sites**

Find more information about USAP projects by viewing individual project web sites.

- Home Page
- Station Schedules
- Air Operations
- Staffed Field Camps
- Event Numbering System

- Hoseok Ahn
- Moo Hyun Lee
- Sang Eun Lee
- Alexandre Malinine
- John Mitchell
- Jean-Pierre Scordilis
- Jong Mann Yang

C Return to Index

### Observation Of Upper-Atmospheric Energetics, Dynamics, And Long-Term Variations Over South Pole Station

**Program Manager:**Dr. Vladimir Papitashvili

Event Number: A-129-S

Chad Naughton

**ASC POC/Implementer:** 



Effects of enhanced solar disturbances during the 2000-2002 solar-max period on the antarctic Mesosphere-Lower-Thermosphere (MLT) and F regions composition, thermodynamics and dynamics.

Dr. Gulamabas Sivjee (Principal Investigator)

sivjee@erau.edu http://www.sprl.db.erau.edu/

### **Embry Riddle Aeronautical University**

Space Physics Research Laboratory Daytona Beach, Florida

Supporting Stations: South Pole Station

**Research Locations:** Atmospheric Research Observatory

### **Project Description:**

This project investigates solar-terrestrial interactions involving atomic, molecular, and plasma processes in the upper atmosphere over South Pole Station. The work involves measuring the effects of solar disturbances on the composition, dynamics, and thermodynamics of the Antarctic thermosphere, mesosphere, and stratosphere. In particular, the researchers seek to understand these five processes: 1) The source(s) and propagation of Antarctic F-region patches; 2) Variations in the Antarctic E-region O/N2 ratio; 3) Antarctic middle-atmosphere disturbances generated by stratospheric warming events (SWE); 4) Antarctic thermospheric response to Solar Magnetic Cloud/Coronal Mass Ejection (SMC/CME) events; and 5) Antarctic upper-atmosphere response to solar variability.

### Field Season Overview:

Deploying field team members will troubleshoot equipment, modify the current mounting and pointing of research instruments, and make regular data transfer to their home institution. A trained, winter-over science



### **Project Indexes**

Find information about current USAP projects using the principal investigator, event number station, and other indexes.



### **Project Web Sites**

Find more information about USAP projects by viewing individual project web sites.

- Home Page
- Station Schedules
- Air Operations
- Staffed Field Camps
- Event Numbering System

technician will operate the researcher's facility at South Pole Station during the austral winter.

Deploying Team Members:

- S. Azeem (Co-PI)
- Donald McEwen

C Return to Index

### The Drake Passage High-Density XBT/XCTD Program

**Program Manager:** 

Event Number: O-260-L

**ASC POC/Implementer:** 

Dr. Peter Milne

Patricia Jackson



Marine projects coordinator Skip
Owen replaces an XBT probe on the
back of the ARSV Laurence M
Gould while crossing the Drake
Passage. Photo by Kristan
Hutchison, USAP Photo Library.

Dr. Janet Sprintall (Principal Investigator)

jsprintall@ucsd.edu http://www-hrx.ucsd.edu

### **Scripps Institution of Oceanography**

Physical Oceanography Research Division La Jolla, California

Supporting Stations: ARSV Laurence M. Gould

Research Locations: Drake Passage

### **Project Description:**

The objective of the XBT/XCTD program is to measure the seasonal to interannual variability of upper ocean temperature and geostrophic transport through Drake Passage. Closely spaced XBT (temperature) and XCTD (salinity) measurements are collected underway on six to eight L.M. Gould crossings per year. The project has been ongoing since 1996. With the multi-year time series we have observed substantial variability in circulation, transport and water properties on time scales from seasonal to interannual, and spatial scales from mesoscale eddies to the Antarctic Circumpolar Current cores.

### Field Season Overview:

Contractor (RPSC) marine support personnel will deploy approximately 70 XBTs (expendable bathythermographs) and 11 XCTDs (expendable conductivity-temperature-depth probes) on selected southbound cruises of the ARSV Laurence M Gould. The XBTs are loaded and launched using an automatic launcher and associated software that automatically collects the



### **Project Indexes**

Find information about current USAP projects using the principal investigator, event number station, and other indexes.



### **Project Web Sites**

Find more information about USAP projects by viewing individual project web sites.

# 2009-2010 Field Season Other Information:

Home Page

- Station Schedules
- Air Operations
- Staffed Field Camps
- Event Numbering System

profile data. The system drops an XBT probe at pre-specified locations, as prompted by the GPS location. RPSC personnel will also collect salinity samples for each XCTD deployment. At the end of each cruise, XBT and XCTD data, salinity samples, meteorological information, and data from the underway thermosalinograph will be sent to the principal investigator for processing and analysis.



C Return to Index

# IPY: Stability Of Larsen C Ice Shelf In A Warming Climate



Larsen C ice shelf at sunset in November 2008. Photo by Konrad Steffen.

### Program Manager:

Dr. Julie Palais

**Event Number: I-077-E** 

### **ASC POC/Implementer:**

Melissa Rider

Dr. Konrad Steffen (Principal Investigator)

konrad.steffen@colorado.edu http://cires.colorado.edu/science/groups/steffen/larsenC/index.html

### **University of Colorado Boulder**

**CIRES** 

Boulder, Colorado

Supporting Stations: Special Project

Research Locations: East Antarctic Peninsula

### **Project Description:**

Following the collapse of the Larsen A ice shelf in 1995 and the Larsen B ice shelf in 2002, it has been demonstrated that the much larger Larsen C ice shelf is thinning, and various data suggest that it will break up as well. The goal of this project is to determine the state and stability of the Larsen C shelf. To that end, the researchers will combine existing data with new measurements to assess what physical processes are controlling the weakening of the ice shelf and whether a break up is likely. This work will provide baseline data to quantify the consequences of a breakup.

### **Field Season Overview:**

Field team members will travel Punta Arenas, Chile, by DASH-7 aircraft to Rothera Station (U.K.). From there, they will travel by Twin Otter aircraft to three previously installed Automatic Weather Station (AWS) sites on Larsen C ice shelf, and will spend approximately one week at each location. They will service instruments (GPS and climate) that were installed by British Antarctic Survey (BAS) field assistants, and will download the acquired data. They will also conduct ground penetrating radar (GPR) profiles, and collect several shallow firn cores (10-15m). At the camp sites, they will retrieve 10m



### **Project Indexes**

Find information about current USAP projects using the principal investigator, event number station, and other indexes.




### **Project Web Sites**

Find more information about USAP projects by viewing individual project web sites.

- Home Page
- Station Schedules
- Air Operations
- Staffed Field Camps
- Event Numbering System

firn cores to analyze the density and precipitation rate on site. Firn cores will be analyzed in the field; no cores will be flown out.

- Gino Casassa
- José Rodríguez Lagos



### Palmer Long Term Ecological Research (LTER): Looking Back In Time Through Marine Ecosystem Space, Zooplankton Component

**Program Manager:** 

Event Number: B-020-L/P NSF/PLR Award 0823101

**ASC POC/Implementer:** 

Dr. Lisa Clough

Addie Coyac



The aurora australis and Milky Way over the Elevated Station at Amundsen-Scott South Pole Station. Photo by Patrick Cullis.

**Dr. Deborah Steinberg** (Principal Investigator)

debbies@vims.edu http://pal.lternet.edu/

### **Virginia Institute of Marine Sciences**

Department of Biological Sciences Gloucester Point, Virginia

**Supporting Stations:** ARSV Laurence M. Gould, Palmer Station **Research Locations:** West Antarctic Peninsula, Charcot Island

### **Project Description:**

Zooplankton and micro-nekton provides the main trophic link between primary producers and apex predators in the Southern Ocean. Researchers will focus on: (1) Trophic cascading and food selectivity experiments; (2) Determining the target strength and backscattering cross section of krill in response to the Acoustic Doppler Current Profiler (ADCP) that will be used on the bio-acoustic Slocum Webb Glider; (3) Characterizing the microzooplankton community present in local waters to better understand their grazing impact on primary producers; and (4) Characterizing the quality and quantity of total lipids and fatty acids in zooplankton in the region.

### **Field Season Overview:**

Laurence M. Gould All work for the zooplankton component of the LTER will take place on the ARSV Laurence M. Gould. Researchers will use a net depth sensor to aid in a variety of net fishing, and will keep the live zooplankton in tanks in the Aquarium Room for further research. On-deck incubators will enable microzooplankton grazing experiments. They will use



### **Project Indexes**

Find information about current USAP projects using the principal investigator, event number station, and other indexes.



### **Project Web Sites**


Find more information about USAP projects by viewing individual project web sites.

- Home Page
- Station Schedules
- Air Operations
- Staffed Field Camps
- Event Numbering System

the 1 meter MOCNESS (Multiple Opening/Closing Net and Environmental Sampling System) to sample discrete depth horizons at the process study stations, and possibly a few of the regular grid stations.

Palmer Station The Palmer Station component of this project will involve field collection of benthic and planktonic amphipods, maintenance of amphipods in aquaria, and electrophysiological recording of amphipod visual systems in the laboratory. Researchers will use a small-boat to regularly deploy and retrieve benthic amphipod traps, and to conduct plankton tows with a 0.5M net of 200 microns to a depth of ~100 m. They hope to access Gamage Point in order to anchor some traps on land. On-station aquarium space will be used to keep live amphipods for experimentation.

- Kim Bernard
- Jonathan Cohen
- Sarah Giltz
- Lori Price
- Kate Ruck
- Beth Simmons



### NASA Long Duration Balloon (LDB) Support Program

**Program Manager:** Dr. Vladimir Papitashvili

Event Number: A-145-M

**ASC POC/Implementer:** 

NSF/NASA Agreement

Addie Coyac



The CSBF crew launches a long duration balloon.

Mr. Bill Stepp (Principal Investigator)

http://www.csbf.nasa.gov

### Bill.Stepp@csbf.nasa.gov

### **Columbia Scientific Balloon Facility**

Palestine, Texas

Supporting Stations: McMurdo Station Research Locations: Williams Field

### **Project Description:**

This austral summer, the Columbia Scientific Balloon Facility (CSBF) will launch three stratospheric balloons as part of NASA's Long Duration Balloon (LDB) program. The balloons measure 400 feet in diameter, expand to a volume of 40 million cubic feet, and ascend at a rate of about 900 feet per minute to a float altitude of 125,000 feet. The payloads are composed of scientific instruments, command and control systems, and solar and/or battery-powered units. The bulk of the data collected is stored on onboard hard drives, with a small amount sent by radio telemetry to the United States. Because of the Antarctic wind pattern that starts in early December, the balloons will circumnavigate Antarctica between 70 and 80 degrees south latitude.

### **Field Season Overview:**

This year CSBF will support two science projects, Eun-Suk Seo's CREAM (Cosmic Ray Energy And Mass, A-137), and Robyn Millan's BARREL (Balloon Array for RBSP Relativistic Electron Losses, A-144-M). The project team will be housed at McMurdo and commute to the Williams Field launch facility. The launch window usually opens in early December and balloons are launched as weather permits. Upon termination of the flight, recovery teams use fixed-wing and/or helicopter support to retrieve the instrument and its parachute. An RPSC camp manager, equipment operator, cook and



### **Project Indexes**

Find information about current USAP projects using the principal investigator, event number station, and other indexes.



### **Project Web Sites**

Find more information about USAP projects by viewing individual project web sites.

- Home Page
- Station Schedules
- Air Operations
- Staffed Field Camps
- Event Numbering System

GA are assigned to the facility.

CSBF will also attempt to recover the BESS-Polar II payload (John Mitchell, A-140). Its flight in 2007-08 was terminated over the West Antarctic Ice Sheet (WAIS). The descent was tracked from balloon termination to landing. The instrument landed upright with very little lateral motion, evidence of low surface winds, and the parachute released automatically. The chase plane made two passes over the landing site to obtain the exact location and to facilitate photographs of the site and payload. Project team members will accompany CSBF and RPSC field camp staff to the WAIS Divide camp where recovery efforts will be staged.

- Alexander Beange
- Michael Benham
- Paul Brasfield
- Malcolm Bunt
- Henry Cathey, Jr.
- Debora Fairbrother
- Chris Field
- Curtis Frazier
- Gerald Gregg
- Jack Hays
- Jim Humphrey
- Otto Masters
- Nathan McCabe
- Juan Perez Lara
- Fritz Stapf
- Thomas Thomas



# Processes Driving Spatial And Temporal Variability Of Surface PCO2 In The Drake Passage

**Program Manager:** 

Event Number: O-214-L

**ASC POC/Implementer:** 

Dr. Peter Milne

Patricia Jackson



The aurora australis and Milky Way over the Elevated Station at Amundsen-Scott South Pole Station. Photo by Patrick Cullis.

Dr. Colm Sweeney (Principal Investigator)

colm.sweeney@noaa.gov http://www.ldeo.columbia.edu/CO2

### **National Oceanic and Atmospheric Administration**

Global Monitoring Division (GMD)

Boulder, Colorado

Supporting Stations: ARSV Laurence M. Gould

Research Locations: Drake Passage

### **Project Description:**

This project seeks to broaden and extend the existing time series of the hydrography of the Drake Passage from surface to bottom. This expansion will include the addition of an oxygen probe to the underway pCO2 system and will include adding discrete surface nutrient and Carbon-13 measurements to the eight to ten XBT (eXpendable BathyThermographs) tracks. Two short cruises (four to five days in length) will be dedicated to making Carbon, nutrient, Oxygen and Carbon-13 measurements throughout the water column in the Drake Passage

### **Field Season Overview:**

Onboard technicians will continue to collect surface measurements of the partial pressure of CO2 (pCO2), temperature, nutrients and salinity during each voyage of the ARSV Laurence M. Gould (LMG) and RV/IB Nathaniel B. Palmer. This year, science field team members will also sail on the LMG where they will conduct full ocean depth profiles of pCO2, total CO2, dissolved oxygen, temperature, salinity, carbon isotopes and nutrients.



### **Project Indexes**

Find information about current USAP projects using the principal investigator, event number station, and other indexes.



### **Project Web Sites**

Find more information about USAP projects by viewing individual project web sites.

- Home Page
- Station Schedules
- Air Operations
- Staffed Field Camps
- Event Numbering System

# Deploying Team Members: Thomas Conway Harriet Mankoff Matney Tim Newberger Mike Rhodes Mark Slovak Sonja Wolter

# Operation And Maintenance Of A CTBT Class Infrasound Array At Windless Bight



### **Program Manager:**

Mr. Pat Smith

Event Number: T-396-M

NSF/CTBT MOA

### **ASC POC/Implementer:**

John Rand

### Dr. Curt Szuberla (Principal Investigator)

cas@gi.alaska.edu http://www.gi.alaska.edu/infrasound/

### **University of Alaska Fairbanks**

Geophysical Institute Fairbanks, Alaska

Supporting Stations: McMurdo Station Research Locations: Windless Bight

### **Project Description:**

This project operates, maintains, upgrades, calibrates, and services the joint U.S. Comprehensive Nuclear Test Ban Treaty (CTBT) station at Windless Bight. Windless Bight's location on the Ross Ice Shelf is unique for its very low wind levels, which makes infrasound detection possible. Infrasound can detect volcano eruptions, winds over distant mountain ranges, large storms at sea, auroral and meteor events, earthquakes, avalanches, and humancaused events, such as very large explosions.

### **Field Season Overview:**

Field team members will travel by Pisten Bully and MatTrack to the location of their equipment at Windless Bight. There they will establish a small field camp.

### **Deploying Team Members:**

- Don Byrd
- Clint Coon
- Kathleen Lawson (Team Leader)
- Duncan Marriott



### **Project Indexes**

Find information about current USAP projects using the principal investigator, event number station, and other indexes.



### **Project Web Sites**

Find more information about USAP projects by viewing individual project web sites.

- Home Page
- Station Schedules
- Air Operations
- Staffed Field Camps
- Event Numbering System



# Investigation Of Climate, Ice Dynamics, And Biology Using A Deep Ice Core From The West Antarctic Ice Sheet


**Program Manager:** 

Event Number: I-477-M

Matthew Kippenhan

**ASC POC/Implementer:** 

Dr. Julie Palais



A one meter section of the 3,450 meter WAIS Divide ice core is examined by Rebbecca Anderson. Photo by Kendrick Taylor.

Dr. Kendrick Taylor (Principal Investigator)

kendrick@dri.edu http://www.waisdivide.unh.edu

### **Desert Research Institute**

Division of Hydrological Science Reno, Nevada

Supporting Stations: McMurdo Station

Research Locations: West Antarctic Ice Sheet (WAIS) Divide camp

### **Project Description:**

This project, part of a five-year collaborative effort of several research teams, will collect a 3,400-meter-deep ice core in West Antarctica. The main objectives are to: 1) develop the most detailed record of greenhouse gases possible for the last 100,000 years; 2) determine if the climate changes that occurred during the last 100,000 years were initiated by changes in the northern or southern hemisphere; 3) investigate the past and future stability of the West Antarctic Ice sheet; and 4) investigate the biology of deep ice.

### **Field Season Overview:**

Field team members will pack the brittle ice collected last season and prepare it for transport back to McMurdo where it will be stored until it is shipped north on the resupply vessel. Once this is completed the field team will conduct the third year of deep ice-core drilling operations using a deep ice sheet coring drill.

### **Deploying Team Members:**



### **Project Indexes**

Find information about current USAP projects using the principal investigator, event number station, and other indexes.



### **Project Web Sites**

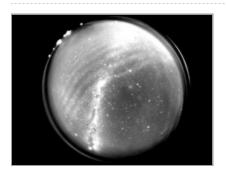
Find more information about USAP projects by viewing individual project web sites.

- Home Page
- Station Schedules
- Air Operations
- Staffed Field Camps
- Event Numbering System

- Maria Banks
- John Banta
- Thomas Bauska
- Thomas Cox
- Kathleen Huybers
- Bess Koffman (Team Leader)
- Peter Neff
- Anais Orsi (Team Leader)
- Heidi Roop
- Joseph Souney Jr.
- Bruce Vaughn (Team Leader)
- Bo Vinther

C Return to Index

### Investigating Wave-Driven Mesospheric Dynamics Over South Pole Using An Advanced Mesospheric Temperature Mapper



**Program Manager:**Dr. Vladimir Papitashvili

Event Number: A-119-S

**ASC POC/Implementer:** Chad Naughton

All-sky image of an unusual "mesospheric bore" wave event imaged from Halley Station as part of a collaborative research program between Utah State University and British Antarctic Survey (British Antarctic Survey). Photo courtesy of K. Nielsen, M. J. Taylor and M. Jarvis, Geophysical Research Letters, 2006.

Dr. Michael Taylor (Principal Investigator)

mike.taylor@usu.edu http://ail.usu.edu/Data/Data.html

### **Utah State University**

Center for Atmospheric and Space Sciences Logan, Utah

**Supporting Stations:** South Pole Station

Research Locations: South Pole science lab B2

### **Project Description:**

The novel infrared Advanced Mesospheric Temperature Mapper (AMTM), operated at the South Pole Station over last few years, has advanced scientific exploration capabilities by enabling scientists to measure gravity waves in the high-latitude Antarctic Mesosphere and Lower Thermosphere (MLT, ~80-100 km altitude) region in a new spectral range that is not dominated by aurora, and with a much higher temporal resolution than was previously possible. This research will contribute to a greater understanding of the diversity and variability of gravity waves over the Antarctic continent and their associated momentum transport in the MLT region, and acquire new knowledge of the gravity waves most copious sources at the high-



### **Project Indexes**

Find information about current USAP projects using the principal investigator, event number station, and other indexes.



### **Project Web Sites**

Find more information about USAP projects by viewing individual project web sites.

- Home Page
- Station Schedules
- Air Operations
- Staffed Field Camps
- Event Numbering System

latitudes. These data will contribute significantly to the ANtarctic Gravity Wave Imaging Network (ANGWIN) program that brings together multi-instrument measurements from eight key sites around the Antarctic continent, including South Pole.

#### Field Season Overview:

Project team members will fly to Amundsen-Scott South Pole Station in January and remain on station for two weeks. For optical observations during the Austral Winter 2010 they will deploy a full telecentric optical system with six-position filter wheel coupled to a thermoelectrically cooled InGaAS camera. The camera will be installed in the new B2 facility where the current test camera is operating. The new camera will operate automatically during the Austral Winter and data will be stored on the computer hard drive. Measurements will initiate in mid-April 2009 and continue until the end of August 2010.

#### **Deploying Team Members:**

Pierre-Dominique Pautet



# Collaborative Research: Possible Climate-Induced Change In The Distribution Of Pleuragramma Antarcticum On The Western Antarctic Peninsula Shelf



#### **Program Manager:**

Dr. Roberta Marinelli

Event Number: B-258-N

#### **ASC POC/Implementer:**

Patricia Jackson

Dr. Joseph J Torres (Principal Investigator)

jtorres@marine.usf.edu http://www.marine.usf.edu/bio/physiolab

#### **University of South Florida**

Department of Marine Science St. Petersburg, Florida

Supporting Stations: RV/IB Nathaniel B. Palmer

Research Locations: Joinville Island, Croker Passage, Palmer Basin,

Renaud Island, Crystal Sound, Marguerite Bay, Charcot Island

#### **Project Description:**

Objectives of this project include: 1) Sampling Pleuragramma antarcticum over the West Antarctci Peninsula shelf to compare present with past abundances and distributions; 2) describing the diel vertical distribution of Pleuragramma in fine detail, particularly within the upper 200 meters of the water column; and 3) obtaining diet samples of Adélie penguins for species composition and mass analyses

#### Field Season Overview:

Researchers will be occupy five penguin population centers for about five days each, and two previously sampled locations for comparison with present conditions.

Activities on board the Laurence M. Gould will consist of ~ six tows with a ten meter Multiple Opening/Closing Net and Environmental Sensing System (MOCNESS) per station location, and three tows with the one meter MOCNESS per station. In addition to the data acquired by the suite of midwater trawls, researchers will conduct a grid of Conductivity Temperature Depth (CTD) casts at each of the study sites to characterize the



#### **Project Indexes**

Find information about current USAP projects using the principal investigator, event number station, and other indexes.



#### **Project Web Sites**

Find more information about USAP projects by viewing individual project web sites.

- Home Page
- Station Schedules
- Air Operations
- Staffed Field Camps
- Event Numbering System

hydrography. They will also use the ship's fluorometry system to provide background data on ambient fluorescence for estimating highs and lows in chorophyll biomass within the study area.

From station, team members will use Mark III or F470 Zodiac inflatable boats to access penguin rookeries for the purpose of capturing and lavaging penguins. Forty Adelie penguins will be captured at each of five known population centers. Captured birds will be lavaged using water off-loading methods and will be released unharmed. Diet samples will be processed in accordance with long established procedures to ensure compatibility between contemporary and historical data.

#### **Deploying Team Members:**

- Julian Ashford (Co-PI)
- Erica Bortolotto
- Heather Broadbent
- Scott Burghart
- Christine Cass
- Art DeVries
- NIcole Dunham
- Jason Ferguson
- Bill Fraser (Co-PI)
- Kristin Gorman
- Lara Henry
- Eileen Hofmann
- Erica Hudson
- Mark Lefens
- Eloy Martinez
- Michael Menze
- Christin Murphy
- Melanie Parker
- Brett Pickering
- Gianfranco Santovito
- Paul Suprenand



#### Title: Collaborative Research In IPY: Abrupt Environmental Change In The Larsen Ice Shelf System, A Multidisciplinary Approach-Marine Ecosystems

**Program Manager:** 

Event Number: C-246-N

**ASC POC/Implementer:** 

Dr. Lisa Clough

Adam Jenkins



The aurora australis and Milky Way over the Elevated Station at Amundsen-Scott South Pole Station. Photo by Patrick Cullis.

**Dr. Maria Vernet** (Principal Investigator)

mvernet@ucsd.edu
http://www.hamilton.edu/news/exp/LARISSA/index.html,
http://uhmanoa?antarctic?research.blogspot.com/,

#### **Scripps Institution of Oceanography**

La Jolla, California

Supporting Stations: RV/IB Nathaniel B. Palmer

Research Locations: Weddell Sea

#### **Project Description:**

The LARsen Ice Shelf System, Antarctica (LARISSA) project will bring an international, interdisciplinary team together to address a significant regional problem with global change implications, the abrupt environmental change in Antarctica's Larsen Ice Shelf System. The research objectives for the LARISSA Ecosystems group are focused on understanding the main processes that shape ecological communities in the western Weddell Sea before and after the recent retreat of ice shelves. Researchers will conduct extensive sampling in order to: 1) characterize the physical, sedimentological, geophysical and biological properties; and the location, composition and function of the first Antarctic seep community, with emphasis on bacteria, macro and megafauna and sedimenting materia; 2) evaluate the composition, biomass and productivity of the newly open waters of the former Larsen B ice shelf; 3) estimate the contribution of sedimenting material from (phyto)plankton to benthic communities; and, 4) test the timing and composition of the invasion of benthic macro- and megafauna in the newly open areas. Researchers will conduct sampling in collaboration with



#### **Project Indexes**

Find information about current USAP projects using the principal investigator, event number station, and other indexes.



#### **Project Web Sites**

Find more information about USAP projects by viewing individual project web sites.

- Home Page
- Station Schedules
- Air Operations
- Staffed Field Camps
- Event Numbering System


all groups on the Larissa project, Domack (C-515-N), Scambos/Huber (C-514-E/N) et al.

#### **Field Season Overview:**

Researchers will sail on the R/V Nathaniel B. Palmer and will collect data at six benthic stations. Sampling techniques employed during the cruise will include a combination of water column and sediment collection, as well as mooring deployments. Instruments used for sampling will include a benthic camera, video from a remotely operated vehicle (ROV), Blake and Otter trawls, and conductivity temperature depth (CTD) casts using a CTD rosette. Coring methods will include box, mega, and Kasten corers. Data will also be collected from cold-seep clam beds and bacterial mats located near the margins of the Larsen A, B, and C ice shelves. Samples will be analyzed on board the vessel; some samples will be shipped to the home institution at the end of the cruise.

#### **Deploying Team Members:**

- Mattias Cape
- Laura Grange
- David Honig
- Michael McCormick (Co-PI)
- Craig Smith (Co-PI)



#### Role Of Resource Legacy On Contemporary Linkages Between Biodiversity And Ecosystem Processes In A Cold Desert Ecosystem: The McMurdo Dry Valley LTER Program

**Program Manager:** 

Event Number: B-423-M

**ASC POC/Implementer:** 

Dr. Roberta Marinelli

**Rob Edwards** 



Measuring soil carbon dioxide flux in experimental nutrient-addition plots near Lake Bonney in Taylor Valley. In the background, student Katie Moerlein preps the next plot. Photo by Becky Ball.

#### Dr. Ross Virginia (Principal Investigator)

ross.a.virginia@dartmouth.edu http://mcmlter.org

#### **Dartmouth College**

Environmental Studies Program Hanover, New Hampshire

Supporting Stations: McMurdo Station Research Locations: Dry Valleys

#### **Project Description:**

The McMurdo Long Term Ecological Research (LTER) projects will continue to investigate the McMurdo Dry Valleys as an end-member ecosystem and focus on the relative roles of legacy and extant processes on current biodiversity and ecosystem structure and function. This project samples and maintains core LTER soil experiments, in conjunction with the B-424-M group, that measure the response of soil biota to substrate additions and climate change. Researchers will study relationships between soil biodiversity and ecosystem function by measuring in-situ carbon dioxide, nitrogen, and phosphorus flux through a combination of gas-flux, buried-bag, and resin-exchange-membrane techniques.

#### **Field Season Overview:**

In close collaboration with Wall (B-424), the field team will make one- to



#### **Project Indexes**

Find information about current USAP projects using the principal investigator, event number station, and other indexes.



#### **Project Web Sites**

Find more information about USAP projects by viewing individual project web sites.

#### 2009-2010 Field Season


Other Information:

- Home Page
- Station Schedules
- Air Operations
- Staffed Field Camps
- Event Numbering System

seven-day trips via helicopter to study sites in the Taylor, Wright, Victoria, and Beacon Valleys to monitor long-term experiments and collect soil samples. Samples will be returned to the Crary Lab for processing, incubation, and analysis. Some samples will be shipped to the home institution for further analysis.

#### **Deploying Team Members:**

- Jennifer Bailard
- Rebecca Ball (Team Leader)
- Julia Bradley-Cook



#### Role Of Resource Legacy On Contemporary Linkages Between Biodiversity And Ecosystem Processes In A Cold Desert Ecosystem: The McMurdo Dry Valley LTER Program



Program Manager:

Dr. Roberta Marinelli

Event Number: B-424-M

**ASC POC/Implementer:** 

**Rob Edwards** 

Soil respiration being measured in situ to assess the impact of nutrient addition on below ground activity. Photo by Uffe N. Nielsen.

Dr. Diana Wall (Principal Investigator)

diana.wall@colostate.edu

http://www.nrel.colostate.edu/projects/soil/MCM/index.html

#### **Colorado State University**

Natural Resource Ecology Laboratory Fort Collins, Colorado

Supporting Stations: McMurdo Station Research Locations: Dry Valleys

#### **Project Description:**

The McMurdo Long Term Ecological Research (LTER) projects will continue to investigate the McMurdo Dry Valleys as an end-member ecosystem and focus on the relative roles of legacy and extant processes on current biodiversity and ecosystem structure and function. This project continues a long-term study of the impact of climate and other global changes on the abundance, distribution, and diversity of soil biota in the McMurdo Dry Valleys. Researchers maintain, monitor, and sample soils in various long-term experimental plots throughout Taylor Valley, in collaboration with the B-423-M research group. These experiments reveal relationships between biodiversity and Dry Valley carbon, nitrogen, and hydrologic cycles.

#### Field Season Overview:

Field team members will make day trips by helicopter from McMurdo Station to study sites in the Taylor, Wright and Victoria Valleys. They may also make



#### **Project Indexes**

Find information about current USAP projects using the principal investigator, event number station, and other indexes.



#### **Project Web Sites**

Find more information about USAP projects by viewing individual project web sites.

#### 2009-2010 Field Season

Other Information:

- Home Page
- Station Schedules
- Air Operations
- Staffed Field Camps
- Event Numbering System

multi-day trips to established field camps in Taylor Valley. The researchers will monitor long-term experimental plots and collect soil samples to look for relationships between biodiversity and carbon, nitrogen, and hydrological cycles; and they will study the phylogeny of soil fauna (nematodes, tardigrades, and rotifers). The field team will set up processing and soil and sediment sampling operations in the Crary Lab. Some samples will be shipped to the home institution for further analysis.

#### **Deploying Team Members:**

- Byron Adams
- Uffe Neilsen
- Zachary Sylvain



# South American Meridional B-Field Array (SAMBA): An American-Chilean Chain

**Program Manager:** 

Dr. Vladimir Papitashvili

Event Number: A-357-M

Rob Edwards

**ASC POC/Implementer:** 



The aurora australis and Milky Way over the Elevated Station at Amundsen-Scott South Pole Station. Photo by Patrick Cullis.

Dr. Eftyhia Zesta (Principal Investigator)

Eftyhia.Zesta@hanscom.af.mil http://samba.atmos.ucla.edu

#### **University of California Los Angeles**

Los Angeles, California

Supporting Stations: McMurdo Station

Research Locations: West Antarctic Ice Sheet (WAIS) Divide

#### **Project Description:**

Through remote sensing, the South American Meridional B-field Array (SAMBA) studies ultra-low frequency (ULF) waves and mass density in the inner magnetosphere during geomagnetically active periods. Science objectives for SAMBA are: 1. Determining the effect solar wind dynamic pressure enhancements have on the asymmetric ring current; 2. Determining field-line resonances (FLR); 3. Investigating constraints on models used to derive equatorial mass density from FLRs; 4. Monitoring inner magnetospheric mass density during storms, in conjunction with the Time History of Events and Macroscale Interactions during Substorms (THEMIS) satellite mission; and 5. Making auroral conjugate observations of substorms, also in conjunction with THEMIS.

#### Field Season Overview:

Researchers will travel to WAIS Divide where they will install the repaired SAMBA system and make day trips by snowmobile to and from the magnetometer site.

#### **Deploying Team Members:**



#### **Project Indexes**

Find information about current USAP projects using the principal investigator, event number station, and other indexes.



#### **Project Web Sites**

Find more information about USAP projects by viewing individual project web sites.

- Home Page
- Station Schedules
- Air Operations
- Staffed Field Camps
- Event Numbering System



C Return to Index

#### **TDRSS And NAILS**



#### **Program Manager:**

Mr. Pat Smith

Event Number: T-966-M

#### **ASC POC/Implementer:**

Julie Bonneau

Photo by Mike Comberiate.

Mr. Mike Comberiate (Principal Investigator)

michael.a.comberiate@nasa.gov

#### National Aeronautics and Space Administration

Goddard Space Flight Center Greenbelt, Maryland

Supporting Stations: McMurdo Station Research Locations: On station

#### **Project Description:**

Black Island hosts an uplink station to the Tracking and Data Relay Satellite System (TDRSS). TDRSS is a communication signal relay system that provides tracking and data acquisition services between low-earth orbiting spacecraft and the stateside control and data processing facilities of NASA and NOAA. The orange-and-white radome at T-Site above McMurdo hosts the NASA Antarctic Interactive Launch Support (NAILS) two-meter satellite tracking station. This technical project maintains and upgrades these systems.

#### Field Season Overview:

Project representatives will Install two new RF Transmitters, as well as upgraded, remote control software for the NAILS satellite ground station. They will then test the new equipment with NOAA polar-orbiting satellites. In addition, they will configure a new system for autonomous operations, and will train a winter-over care taker. Additional RF equipment will be added to the NAILS satellite Ground station at the T-Site, along with routine maintenance and live testing with orbiting satellites.

#### **Deploying Team Members:**

- Walter Asplund
- Greg Heckler



#### **Project Indexes**

Find information about current USAP projects using the principal investigator, event number station, and other indexes.



#### **Project Web Sites**

Find more information about USAP projects by viewing individual project web sites.

- Home Page
- Station Schedules
- Air Operations
- Staffed Field Camps
- Event Numbering System



C Return to Index

#### **Science Program Indexes: 2009-2010**

#### **USAP Program Index:**

Ocean and Atmospheric Sciences

© Return to Index		
Principal Investigator ▼	Event No.	Project Title
Buesseler, Kenneth	O-288-L/N	WAP-flux: New Tools to Study the Fate of Phytoplankton Production in the West Antarctic Peninsula
Butler, James	O-257-S	South Pole monitoring for climatic change
Cassano, John	O-400-M	Collaborative Research: Atmosphere-Ocean-Ice Interaction in a Coastal Polynya
Cohn, Stephen	O-363-M	IPY: NCAR facility support, scientific contributions and collaborative research to understand environmental change in Antarctica through participation in the international CONCORDIASI project
Deshler, Terry	O-131-M	Measurements of Antarctic ozone and polar stratospheric cloud profiles in a time of decreasing atmospheric chlorine, climate change, and fluctuations in polar vortex strength
Lazzara, Matt	O-283-M/S	Collaborative research: Antarctic Automatic Weather Station Program (AWS), 2007-2010
Martinson, Doug	O-241-L	SASSI Mooring Array in the Western Antarctic Peninsula
Orsi, Alejandro	O-403-O	Collaborative Research: Atmosphere-Ice-Ocean Interactions in the Eastern Ross Sea
Sprintall, Janet	O-260-L	The Drake Passage high-density XBT/XCTD program
Sweeney, Colm	O-214-L	Processes driving spatial and temporal variability of surface pCO2 in the Drake Passage



### Project Indexes

Find information about current USAP projects using the principal investigator, event number station, and other indexes.



#### **Project Web Sites**

Find more information about USAP projects by viewing individual project web sites.

- Home Page
- Station Schedules
- Air Operations
- Staffed Field Camps
- Event Numbering System

#### **Science Program Indexes: 2009-2010**

#### **USAP Program Index:**

Technical Event




Operation and maintenance of a

CTBT class infrasound array at

Windless Bight

T-396-M



Szuberla, Curt



#### **Project Indexes**

Find information about current USAP projects using the principal investigator, event number station, and other indexes.



#### **Project Web Sites**

Find more information about USAP projects by viewing individual project web sites.

#### 2009-2010 Field Season

Other Information:

- Home Page
- Station Schedules
- Air Operations
- Staffed Field Camps
- Event Numbering System

#### Collaborative Research: Limits And Drivers Of Metazoan Distributions In The TAM (A Small Grants For Exploratory Research Proposal)

Program Manager:
Dr. Roberta Marinelli

Event Number: B-321-M

John Rand

**ASC POC/Implementer:** 



The aurora australis and Milky Way over the Elevated Station at Amundsen-Scott South Pole Station.

Dr. Byron J Adams (Principal Investigator)

bjadams@byu.edu

Photo by Patrick Cullis.

#### **Brigham Young University**

Provo, Utah

Supporting Stations: McMurdo Station
Research Locations: Beardmore Glacier

#### **Project Description:**

Researchers will sample the diversity of soils at three locations in the Beardmore region of the Transantarctic Mountains in order to get a preliminary estimate of animal biodiversity, abundance and community structure as it varies across soil provenance, and other geophysical gradients.

#### **Field Season Overview:**

The proposed sampling design is for four team members to collect diverse soils from three locations in the Beardmore Glacier region: Near Mount Kyffin, the Cloudmaker, and in the Meyer Desert. Team members will travel to the sampling sites by Twin Otter and Basler aircraft, and will venture to outlying sites by foot.

#### **Deploying Team Members:**

Ian Hogg



#### **Project Indexes**

Find information about current USAP projects using the principal investigator, event number station, and other indexes.



#### **Project Web Sites**

Find more information about USAP projects by viewing individual project web sites.

- Home Page
- Station Schedules
- Air Operations
- Staffed Field Camps
- Event Numbering System

C Return to Index

# **Collaborative Research: Physical Properties Of The WAIS Divide Deep Core**


**Program Manager:** 

Event Number: I-168-M

Matthew Kippenhan

**ASC POC/Implementer:** 

Dr. Julie Palais



Thin section of ice, 120 m depth, WAIS Divide ice core, viewed between crossed polarizing filters.

Photo by Joan J. Fitzpatrick.

Dr. Richard Alley (Principal Investigator)

ralley@essc.psu.edu

#### **Pennsylvania State University**

Dept. of Geosciences & Earth System Science Center University Park, Pennsylvania

Supporting Stations: McMurdo Station

Research Locations: West Antarctic Ice Sheet (WAIS) Divide

#### **Project Description:**

As part of the West Antarctic Ice Sheet (WAIS) Divide deep ice-coring program, this project seeks to acquire a high-resolution climate record from WAIS that will be commensurate in scope to the record provided from the Greenland Ice Sheet Project 2 (GISP2) ice core. Researchers will catalog ice core visible stratigraphy, the depth evolution of ice grain size and orientation, bubble sizes, and the size distributions and characteristics of specific, verified event depths such as the onset of enclathratization and the climate transition from the end of the last glacial period into the Holocene.

#### **Field Season Overview:**

Two team members will travel to WAIS Divide. Once there, one team member will work on processing and preparing core samples, the other will work on preparing samples from the backlog of stored core. A third team member will join this WAIS Divide coring crew in January and will assist in closing out the drilling project for the season. Samples will be returned to the National Ice Core Laboratory and the home institution for further analysis.

#### **Deploying Team Members:**



#### **Project Indexes**

Find information about current USAP projects using the principal investigator, event number station, and other indexes.



#### **Project Web Sites**

Find more information about USAP projects by viewing individual project web sites.

- Home Page
- Station Schedules
- Air Operations
- Staffed Field Camps
- Event Numbering System



Don Voigt (Team Leader)



#### **Lake Joyce Microbialites Resubmittal**

Program Manager: Dr. Vladimir Papitashvili

Event Number: G-441-M

Addie Coyac

**ASC POC/Implementer:** 



The aurora australis and Milky Way over the Elevated Station at Amundsen-Scott South Pole Station.

Dr. Dale Andersen (Principal Investigator)

dandersen@seti.org

Photo by Patrick Cullis.

**SETI Institute, Center for the Study of Life in the Universe** Lake Placid, New York

**Supporting Stations:** McMurdo Station

Research Locations: Lakes Vanda and Joyce

#### **Project Description:**

This project, part of NASA's Exobiology Program, will support a robust, interdisciplinary scientific effort that will investigate the benthic microbial ecosystem in Lake Joyce, a perennially ice-covered lake in the McMurdo Dry Valleys. In 1997, while conducting exploratory dives in Lake Joyce, researchers discovered carbonate structures (microbialites) forming at the 20-meter depth contour of the lake. Researchers' main objective is to understand why those structures are forming so deep, and to determine the mechanism of their formation. The microbialites resemble communities of microorganisms that were abundant between 2.5 and three billion years ago. Researchers will compare modern communities with what is contained in the fossil record. They will measure basic limnetic properties of the lake, map the locations and sample the benthic mats and sediments, and take light measurements under the ice. In addition, they will collect extensive in situ (by SCUBA diving) measurements of the primary production of these mats in Lake Joyce. The results will be extended to investigating the roles of microbial behaviors in shaping mat morphology in guiet-water, lowsedimentation environments with low grazing pressure. They will also provide new insights into interpreting microbial community processes from ancient microbialites.



#### **Project Indexes**

Find information about current USAP projects using the principal investigator, event number station, and other indexes.



#### **Project Web Sites**

Find more information about USAP projects by viewing individual project web sites.

#### 2009-2010 Field Season

Other Information:

- Home Page
- Station Schedules
- Air Operations
- Staffed Field Camps
- Event Numbering System

#### Field Season Overview:

Upon arrival at McMurdo Station, field team members will begin preparing for field work. They will attend safety trainings and make checkout dives in McMurdo Sound to ensure that divers, dive gear and science equipment are ready. All heavy/bulky items such as dive gear, hole melter, fuel etc. will be taken to Marble Poin, or other staging areas, on the other side of McMurdo Sound by traverse, then transported to the field site by helicopter. Field team members will be transported to the Dry Valley lakes Vanda and Joyce by helicopter and will establish a field camp. Once their field work is complete, they will be transported back to McMurdo by helicopter.

#### **Deploying Team Members:**

- Alfonso Davila
- Ian Hawes (Co-PI)
- Dawn Sumner (Co-PI)



# History Of, And Mechanisms Leading To, Post-LGM Retreat Of The West Antarctic Ice Sheet

**Program Manager:** 

Event Number: G-083-O

Addie Coyac

**ASC POC/Implementer:** 

Dr. Vladimir Papitashvili (acting)



The aurora australis and Milky Way over the Elevated Station at Amundsen-Scott South Pole Station. Photo by Patrick Cullis.

Dr. John B. Anderson (Principal Investigator)

johna@rice.edu

#### **Rice University**

Earth Science Department Houston, Texas

Supporting Stations: Icebreaker Oden

**Research Locations:** 

#### **Project Description:**

Researchers will investigate mechanisms that led to the retreat of the ice sheet from the West Antarctic continental shelf since the Last Glacial Maximum (LGM). These mechanisms include sea-level rise, thinning due to rapid ice stream discharge, subglacial meltwater under-penning, and undermelting by warm deep water. Their ultimate goal is to construct maps that show grounding line positions through time for each of the major drainage outlets from Marguerite Bay to the Ross Sea, to constrain the age of these grounding lines, and to summarize these results and their implications.

#### **Field Season Overview:**

Field team members will sail on the Swedish Icebreaker Oden from McMurdo Station to Punta Arenas, Chile. They will conduct swath bathymetry and will collect gravity (Kasten) cores in areas where radiocarbon ages are needed to help constrain grounding line retreat.

#### **Deploying Team Members:**

Rodrigo Fernandez



#### **Project Indexes**


Find information about current USAP projects using the principal investigator, event number station, and other indexes.



#### **Project Web Sites**

Find more information about USAP projects by viewing individual project web sites.

- Home Page
- Station Schedules
- Air Operations
- Staffed Field Camps
- Event Numbering System



# **Dust Logging At Dome C For Abrupt Climate Changes, Large Volcanic Eruptions And Bolide Impacts**

**Program Manager:** 

Event Number: I-347-M

**ASC POC/Implementer:** 

Dr. Julie Palais

Samina Ouda



The aurora australis and Milky Way over the Elevated Station at Amundsen-Scott South Pole Station. Photo by Patrick Cullis.

**Dr. Ryan Bay** (Principal Investigator) bay@berkeley.edu

#### **University of California Berkeley**

**Physics** 

Berkeley, California

Supporting Stations: McMurdo Station Research Locations: Dome C II (AWS)

#### **Project Description:**

This project will use an advanced version optical logging instrument (dust logger) to obtain a depth profile of dust and volcanic ash down to bedrock in the borehole at Dome C. A major goal will be to extend previous studies with European Project for Ice Coring in Antarctica (EPICA) collaborators in looking for evidence of a causal relationship between volcanic eruptions and abrupt climate change.

#### **Field Season Overview:**

Field team members will travel by Twin Otter aircraft from McMurdo Station to Concordia Station (France/Italy), where they will be provided with housing, meals, transportation to and from the field site, generators and power, and all mechanical equipment for logging the borehole including a winch. Concordia Station will refuel the Twin Otters for the field team's return flight to McMurdo Station.



#### **Project Indexes**

Find information about current USAP projects using the principal investigator, event number station, and other indexes.



#### **Project Web Sites**

Find more information about USAP projects by viewing individual project web sites.

- Home Page
- Station Schedules
- Air Operations
- Staffed Field Camps
- Event Numbering System

# Collaborative Research: Dating And Paleoenvironmental Studies On Ancient Ice In The Dry Valleys, Antarctica

Program Manager: Dr. Vladimir Papitashvili

Event Number: G-070-M

Chad Naughton

**ASC POC/Implementer:** 



The aurora australis and Milky Way over the Elevated Station at Amundsen-Scott South Pole Station. Photo by Patrick Cullis.

Dr. Michael Bender (Principal Investigator)

bender@princeton.edu

#### **Princeton University**

Department of Geosciences Princeton, New Jersey

Supporting Stations: McMurdo Station

Research Locations: Beacon and Mullins Valleys

#### **Project Description:**

The Mullins Valley debris-covered glacier forms at the headwall of Mullins Valley, Dry Valleys region of Antarctica. As it flows down this small valley, it enters a region of net ablation, and mass loss leads to the surface exposure of dirt and rocks that fell in at the headwall. The dirt/rock layer, which eventually reaches a thickness of about 1 m, insulates the ice and causes evaporation to be very slow. In addition, glacial flow alleviates thinning due to ablation, so that glacial ice is foreshortened laterally, rather than vertically. The consequence of these two features is that very old ice is preserved: 40Ar/39Ar ages of volcanic ashes found in the rock layer progressively increase down the length of the glacier, and reach nearly 10 Ma at the outer limit.

#### **Field Season Overview:**

Field team members will establish three separate field camps in Beacon and Mullins Valleys. They will use pre-existing campsite locations and pre-existing helicopter pads wherever possible. Throughout the field season, they will assist G-440 with sample collection and geomorphological



#### **Project Indexes**

Find information about current USAP projects using the principal investigator, event number station, and other indexes.



#### **Project Web Sites**

Find more information about USAP projects by viewing individual project web sites.

- Home Page
- Station Schedules
- Air Operations
- Staffed Field Camps
- Event Numbering System

interpretation, and may initiate one or two personnel exchanges between groups. Researchers plan to drill and collect ice cores (each as much as 20-30 m deep) at five localities along the debris-covered glacier to determine the age of the ice by dating trapped gases held within. This will help reconstruct aspects of atmospheric greenhouse gas concentrations and regional climate in the past. Ice cores will be periodically retrograded to McMurdo Station and will be returned to CONUS at the end of the season.

#### **Deploying Team Members:**

- Brandon Boldt
- Doug Kowalewski
- Jennifer Lamp
- Gareth Morgan
- Gareth Morgan



#### Collaborative Research: Biogeochemistry Of Cyanobacterial Mats And Hyporheic Zone Microbes In McMurdo Dry Valley Glacial Meltwater Streams

Program Manager:
Dr. Roberta Marinelli

Event Number: B-305-M

Rob Edwards

**ASC POC/Implementer:** 



The aurora australis and Milky Way over the Elevated Station at Amundsen-Scott South Pole Station.

#### Dr. Edward Carpenter (Principal Investigator)

ecarpent@sfsu.edu

Photo by Patrick Cullis.

#### San Francisco State University

Romberg Tiburon Center Tiburon, California

**Supporting Stations:** McMurdo Station **Research Locations:** Miers Valley

#### **Project Description:**

Researchers will study the microbial ecology of the hyporheic (wetted) zone of dry-valley glacial melt-water streams. They will determine how carbon and nitrogen, fixed by cyanobacteria in microbial mats, affect bacterial activity, dissolved organic carbon, and dissolved organic nitrogen in these zones.

#### **Field Season Overview:**

Researchers plan to conduct their research in early December, when melt-water streams are most active. Their focus will be on a stream in Miers Valley. They will be flown by helicopter from McMurdo Station to the research site where they will establish a field camp and remain for 14-15 days. They will erect a tented lab to initially process groundwater and other microbial samples. They also plan a stream diversion expirement.

#### **Deploying Team Members:**

- Troy Gunderson
- Thomas Niederberger



#### **Project Indexes**

Find information about current USAP projects using the principal investigator, event number station, and other indexes.



#### **Project Web Sites**

Find more information about USAP projects by viewing individual project web sites.

- Home Page
- Station Schedules
- Air Operations
- Staffed Field Camps
- Event Numbering System



# Collaborative Research: Atmosphere-Ocean-Ice Interaction In A Coastal Polynya

**Program Manager:** 

Event Number: O-400-M

**ASC POC/Implementer:** 

Dr. Peter Milne

John Rand



Aerosonde Unmanned Aircraft System flying over sea ice at Barrow, AK. Photo by Aerosonde Pty. Ltd.

Dr. John Cassano (Principal Investigator)

john.cassano@colorado.edu

#### **University of Colorado Boulder**

**CIRES** 

Boulder, Colorado

**Supporting Stations:** McMurdo Station **Research Locations:** Terra Nova Bay

#### **Project Description:**

Researchers with this project will make in-situ oceanic and atmospheric measurements of the oceanic response to mesoscale atmospheric circulatuions in Terra Nova Bay.

#### Field Season Overview:

Field team members will conduct Aerosonde flights to make measurements over Terra Nova Bay and in vicinity of McMurdo Station and the Pegasus ice runway.

#### **Deploying Team Members:**

- Paul Herrmann
- David Hobby
- Peter Kernebone
- Nickolas Logan
- Nickolas Logan



#### **Project Indexes**

Find information about current USAP projects using the principal investigator, event number station, and other indexes.



#### **Project Web Sites**

Find more information about USAP projects by viewing individual project web sites.

# 2009-2010 Field Season Other Information:

Home Page

- Station Schedules
- Air Operations
- Staffed Field Camps
- Event Numbering System



# IPY: NCAR Facility Support, Scientific Contributions And Collaborative Research To Understand Environmental Change In Antarctica Through Participation In The International CONCORDIASI Project

**Program Manager:** 

Event Number: O-363-M

**ASC POC/Implementer:** 

Dr. Peter Milne

John Rand



The launch of a driftsonde from Zinder, Niger, during the AMMA (African Monsoon Multidisciplinary Analyses) field project in 2006.

Dr. Stephen Cohn (Principal Investigator)

cohn@ucar.edu

Photo by Terry Hock.

# University Corporation for Atmospheric Research, UCAR/NCAR

Boulder, Colorado

**Supporting Stations:** McMurdo Station

Research Locations: McMurdo Station Sea ice

#### **Project Description:**

This project will provide driftsonde gondolas, each capable of carrying up to 60 GPS dropsondes, to be launched on demand from the Concordiasi balloons. These driftsondes produce a high-resolution vertical profile of temperature, humidity, winds, and pressure from the flight level to the surface.

#### **Field Season Overview:**

Field team member will arrive at McMurdo Station during the first flights of Winfly. They will be based on station and will be transported daily to and from the balloon launch site.

#### **Deploying Team Members:**

Nicholas Potts



#### **Project Indexes**

Find information about current USAP projects using the principal investigator, event number station, and other indexes.



#### **Project Web Sites**

Find more information about USAP projects by viewing individual project web sites.

#### 2009-2010 Field Season

Other Information:

- Home Page
- Station Schedules
- Air Operations
- Staffed Field Camps
- Event Numbering System

C Return to Index

# **Collaborative Research: Weddell Seals As Autonomous Sensors Of The Winter Oceanography Of The Ross Sea**

**Program Manager:** 

Event Number: B-232-M

**ASC POC/Implementer:** 

Dr. Diana Nemergut

Leslie Blank



A group of southern elephant seals. Photo by Birgitte McDonald.

Dr. Daniel Costa (Principal Investigator)

costa@biology.ucsc.edu

#### **University of California Santa Cruz**

Long Marine Lab Santa Cruz, California

**Supporting Stations:** McMurdo Station

Research Locations: McMurdo sea ice, Terra Nova Bay

#### **Project Description:**

Recent advances in satellite-linked data logging have made it possible to correlate foraging behavior with environmental variables. These technological advances also enable marine mammals to be used as costeffective platforms from which to collect detailed oceanographic data on a scale not possible with conventional methods. This project will address two complementary themes: (1) The winter foraging behavior and habitat utilization of the Weddell seal, and (2) the use of oceanographic data collected by the seals to better understand the dynamics of the upper water column of Ross Sea. Using these technologies over two years, researchers will measure animal physiological condition in the austral spring and fall. They can then correlate diving patterns with aerobic capacity and patterns of mass and body condition change.

#### **Field Season Overview:**

Field team members will be based out of McMurdo Station and will work at various locations on the sea ice. They will capture and tag molted adult Weddell seals with conductivity-temperature-depth, satellite relay data logger (CTD-SRDL) tags. They also hope to collaborate with Italian colleagues to tag seals at Terra Nova Bay.



#### **Project Indexes**

Find information about current USAP projects using the principal investigator, event number station, and other indexes.



#### **Project Web Sites**

Find more information about USAP projects by viewing individual project web sites.

- Home Page
- Station Schedules
- Air Operations
- Staffed Field Camps
- Event Numbering System

# Deploying Team Members: Jennifer Burns (Co-PI) Kim Goetz Linnea Pearson Patrick Robinson

#### **Collaborative Research: Hunting In Darkness: Behavioral And Energetic Strategies Of Weddell Seals** In Winter

**Program Manager:** Dr. Roberta Marinelli

Event Number: B-017-M

John Rand

**ASC POC/Implementer:** 



Weddell seal with video and data

recorder. Photo by Terrie Williams.

Dr. Randall Davis (Principal Investigator)

davisr@tamug.edu

#### Texas A & M University

Dept. of Marine Biology Galveston, Texas

Supporting Stations: McMurdo Station

Research Locations: McMurdo Sound, Crary Lab

#### **Project Description:**

Weddell seals locate and capture sparsely distributed and mobile prey under shore-fast ice throughout the year. They accomplish this under the physiological constraints associated with holding their breath and intermittent oxygen loading due to limited access to breathing holes. Consequently, this is one of the most challenging environments occupied by an aquatic mammalian predator, and it presents unique opportunities to test hypotheses concerning behavioral strategies and physiological adaptations for foraging; sensory modalities used for prey capture; and the distribution of prey under permanent ice. Researcher's primary objectives include: 1) Determining how Weddell seals locate and capture prey and then relocate breathing holes in the ice under low, ambient-light levels; and 2) determining how behavioral and physiological metabolic responses to minimal low ambient-light level and seasonality influence energetic costs, benefits, and efficiency of foraging.

#### Field Season Overview:

Team members will live and work at McMurdo Station, and will access sea ice in a Piston Bully and skidoos. They will construct a Jamesway or a portable, inflatable dome as a shelter on the sea ice (with a hole beneath the structure) for weighing, sedating and instrumenting seals. Adult Weddell



#### **Project Indexes**

Find information about current USAP projects using the principal investigator, event number station, and other indexes.



#### **Project Web Sites**

Find more information about USAP projects by viewing individual project web sites.

- Home Page
- Station Schedules
- Air Operations
- Staffed Field Camps
- Event Numbering System

seals will be captured with a purse-string net and transported to the Jamesway in a specially designed seal sled. Once morphological and resting metabolic measurements are completed, the video and data recorders will be attached, and the seals released for ca. two weeks. Researchers will use satellite transmitters and VHF radio transmitters glued to the seal's fur to track animals at the surface. When an instrumented seal hauls out on the ice, researchers will receive satellite-based locations (latitude and longitude) by email from Service Argos within 90 minutes. From those coordinates, they will determine the animal's location. Seals will be recaptured to recover the video and data recorder, or to exchange it for one with fresh batteries and full memory capacity. Once work is completed on a seal, the animal will be recaptured and all of the equipment and the attachment system will be removed.

#### **Deploying Team Members:**

- Willem Buitendyk
- Georgina Davis
- Edward Farrell
- Lee Fuiman (Co-PI)
- Beau Richter
- David Williams
- Terrie Williams (Co-PI)



Radar Measurements Of Large- And Small-Scale
Dynamics Of The MLT On The Antarctic Peninsula With
An Existing MF Radar And A New Generation Meteor
Radar At British And Brazilian Bases

**Program Manager:** 

Dr. Vladimir Papitashvili

**Event Number:** A-113-E

Melissa Rider

**ASC POC/Implementer:** 



The aurora australis and Milky Way over the Elevated Station at Amundsen-Scott South Pole Station. Photo by Patrick Cullis.

Dr. David Fritts (Principal Investigator)

dave@cora.nwra.com

#### Northwest Research Associates, Inc.

Boulder, Colorado

Supporting Stations: Special Project

Research Locations: Comandante Ferraz (Brazilian Antarctic Base)

#### **Project Description:**

This project addresses the large? and small?scale dynamics of the Antarctic and Arctic mesosphere and lower thermosphere (MLT) through three correlative measurement and analysis programs, employing a new state-ofthe art meteor radar system installed in March, 2010 at the Brazilian Base Ferraz on King George Island.. The three research components are: 1) Correlative studies using the medium \_frequency (MF) radar, the Fe temperature lidar, and the OH airglow imager at Ferraz addressing tidal and planetary wave (PW) structure and variability and their correlations with gravity wave activity at higher frequencies and smaller scales, 2) Correlative studies employing the longitude chain of MF radars at Ferraz, Syowa, and Davis, the Digisonde at Halley, and the meteor radar at South Pole that address the character, zonal structure, and variability of the tidal and PW activity in the Antarctic MLT and the seasonal and interannual variability of the large?scale circulation, and 3) Correlative studies employing the Antarctic MF radar chain and additional radars at conjugate northern latitudes (Poker Flat and ALOMAR at 65 and 69 degrees N) to address inter?hemispheric variability of the MLT.



#### **Project Indexes**

Find information about current USAP projects using the principal investigator, event number station, and other indexes.



#### **Project Web Sites**

Find more information about USAP projects by viewing individual project web sites.

#### 2009-2010 Field Season

Other Information:


- Home Page
- Station Schedules
- Air Operations
- Staffed Field Camps
- Event Numbering System

#### Field Season Overview:

Researchers will not need to rely on the U.S. Antarctic program for anything except transport of the radar hardware to Brazil and/or Punta Arenas, and transport of personnel to Punta Arenas to meet a Brazilian flight to King George Island.

#### **Deploying Team Members:**

- Anna Hocking
- Wayne Hocking
- Diego Janches (Co-PI)



# **Dynamics Of Aeolian Processes In The McMurdo Dry Valleys, Antarctica**

**Program Manager:** 

Event Number: G-167-M

**ASC POC/Implementer:** 

Dr. Alexandra Isern

Leslie Blank



Victoria Valley measurement site, January 2009. Photo by Bill Nickling.

Dr. John Gillies (Principal Investigator)

jackg@dri.edu

#### **Desert Research Institute**

Reno, Nevada

**Supporting Stations:** McMurdo Station

Research Locations: Lake Fryxell; Taylor, Victoria and Wright valleys

#### **Project Description:**

The spatial and temporal patterns of aeolian transport in the McMurdo Dry Valleys are not well understood. In particular, the magnitude and frequency of sediment transport events, the differences between the summer and winter transport regimes, and the flux rates of wind-blown sand are not established. In addition, it is unknown whether the aeolian gravel ripple bedforms in the Dry Valleys are current or relict forms. This project will conduct two, process-based experiments and accompanying morphometric analyses to answer these questions. Researchers will establish sediment-transport measurement systems at four locations in the Victoria, Taylor, and Wright valleys to quantify sediment transport frequency and magnitude. The research team will begin a study designed to quantify the movement rate and form change of very coarse gravel megaripples in the Wright Valley.

#### **Field Season Overview:**

This season researchers will: 1) download the collected data and collect the sediment in the traps at each sediment transport measurement site; 2) remove instrumentation at each of the four sites and retrograde instruments and supporting hardware back to the U.S.; 3) map the tracer movements at the coarse gravel megaripples; and 4) collect sediment and then remove traction load samplers.



#### **Project Indexes**

Find information about current USAP projects using the principal investigator, event number station, and other indexes.



#### **Project Web Sites**

Find more information about USAP projects by viewing individual project web sites.

- Home Page
- Station Schedules
- Air Operations
- Staffed Field Camps
- Event Numbering System

# Deploying Team Members: William Nickling (Co-PI) Return to Index

#### **Photographs Of The IceCube Neutrino Observatory**



#### **Program Manager:**

Mr. Peter West

Event Number: W-220-S

#### **ASC POC/Implementer:**

Eric Pohlman

#### Mr. Stanley Greenberg (Principal Investigator)

greenbergphoto@gmail.com

Brooklyn, New York

Supporting Stations: South Pole Station

Research Locations: IceCube Neutrino Observatory

#### **Project Description:**

The purpose of this project is to photograph the IceCube Neutrino
Observatory, the South Pole Telescope, the Degree Angular Scale
Interferometer, and other astronomical and physics experiments as part of a larger project about high energy physics.

#### Field Season Overview:

The artist will live on station at the South Pole while photographing the infrastructure of the station and its scientific equipment.





#### **Project Indexes**

Find information about current USAP projects using the principal investigator, event number station, and other indexes.



#### **Project Web Sites**

Find more information about USAP projects by viewing individual project web sites.

#### 2009-2010 Field Season

Other Information:

- Home Page
- Station Schedules
- Air Operations
- Staffed Field Camps
- Event Numbering System

Program Manager:
Ms. Valentine Kass

Event Number: Y-602-M/S

**ASC POC/Implementer:** 

Rob Edwards

#### **Frozen Planet**



The aurora australis and Milky Way over the Elevated Station at Amundsen-Scott South Pole Station. Photo by Patrick Cullis.

Mr. Carlos Gutierrez (Principal Investigator)

carlos\_gutierrez@discovery.com

Silver Spring, Maryland

**Supporting Stations:** McMurdo Station, South Pole Station **Research Locations:** McMurdo Station; Capes Crozier, Evans, Washington; Dry Valleys; Mount Erebus; WAIS Divide; South Pole Station

#### **Project Description:**

Field team members with this project will film the lives of people living and working in Antarctica, documenting some of their ongoing scientific activities for the Discovery Channel/BBC series 'Frozen Planet'.

#### Field Season Overview:

Team 1 plans to film the early season arrival of adelie penguins at Cape Crozier, as well as conduct some underwater filming during the early season when the water clarity is best.

Team 2 will be land and air-based and will film on Mount Erebus, in the Dry Valleys, and at the sea-ice edge.

Team 3 will film various human activities at McMurdo Station (including tracked vehicle convoy and kite skiing), Cape Evans, WAIS Divide and South Pole.

Team 4 will film the Emperor Penguin colony, both topside and underwater, at Cape Washington.

Team 5 will be based in McMurdo, and will make daily trips over the sea ice to multiple underwater filming locations.



#### **Project Indexes**

Find information about current USAP projects using the principal investigator, event number station, and other indexes.



#### **Project Web Sites**

Find more information about USAP projects by viewing individual project web sites.

- Home Page
- Station Schedules
- Air Operations
- Staffed Field Camps
- Event Numbering System

#### **Deploying Team Members:**

- John Aitchison
- Douglas Allan
- Doug Anderson
- Sir David Attenborough
- Vanessa Berlowitz
- Chadden Hunter (Team Leader)
- Kathryn Jeffs
- Michael Kelem
- Mark Linfield
- Hugh Miller
- Dan Rees (Team Leader)
- Mark Smith
- Jeffery Wilson (Team Leader)

C Return to Index


#### Development Of Quantitative Weathering Indicators In Proximal Alluvial Sediments To Assess Glacial Activity In The Rock Record

**Program Manager:**Dr. Vladimir Papitashvili

Event Number: G-082-M

Leslie Blank

**ASC POC/Implementer:** 



South wall of Victoria Valley, Dry Valleys. Photo by Brenda Hall.

Dr. Brenda Hall (Principal Investigator)

brendah@maine.edu

#### The University of Maine

Inst for Quat./Climate Stud. and Dept of Geol Sci Orono, Maine

**Supporting Stations:** McMurdo Station **Research Locations:** Dry Valleys

#### **Project Description:**

This Dry Valleys project is part of a larger project aimed at assessing weathering in proximal alluvial systems across a variety of climates. Researchers will collect sediment samples and compare them to parent rock compositions to determine the effects of weathering within a cold arid climate system on the bulk chemistry of siliclastic sediments. They will also collect limited water samples to supplement their weathering studies.

#### **Field Season Overview:**

Field team members will travel by helicopter to a camp in Wright Valley. There, they will sample from the proximal Onyx River draining Wright glacier, and from the fans draining both Clark and Denton glaciers. They also plan to visit the established Taylor Valley field camp and make day trips from there to the fan draining Goldman Glacier in Taylor Valley.

#### **Deploying Team Members:**

- Kristen Marra
- Allison Stumpf



#### **Project Indexes**

Find information about current USAP projects using the principal investigator, event number station, and other indexes.



#### **Project Web Sites**

Find more information about USAP projects by viewing individual project web sites.

- Home Page
- Station Schedules
- Air Operations
- Staffed Field Camps
- Event Numbering System

C Return to Index

# National Ice Core Laboratory (NICL) Core-Handling And Data Recording

**Program Manager:** 

Event Number: I-478-M

Matthew Kippenhan

**ASC POC/Implementer:** 

Dr. Julie Palais



The aurora australis and Milky Way over the Elevated Station at Amundsen-Scott South Pole Station. Photo by Patrick Cullis.

Mr. Geoffrey Hargreaves (Principal Investigator)

hargreavesmg@gmail.com

#### **United States Geological Survey**

National Ice Core Laboratory Denver, Colorado

Supporting Stations: McMurdo Station

Research Locations: West Antarctic Ice Sheet (WAIS) Divide

#### **Project Description:**

Project personnel from the US National Ice Core Laboratory (NICL) will deploy to Antarctica in collaboration with the WAIS Divide drilling program. The overall program objective is to reconstruct a paleoclimate record from a deep ice core recovered from this site. NICL personnel will provide a corehandling and data-recording system, quality assurance and oversight, assistance with core-processing operations and will ensure safe transit for the core from Antarctica to the NICL laboratory in Denver, Colorado.

#### Field Season Overview:

Two NICL personnel will fly to WAIS Divide camp where they will re-install the components of the ice core processing equipment that were removed for winter. They will test all the systems in collaboration with the Ice Drilling Design and Operations group (IDDO), will provide training and quality assurance for the core handling team, and will assist with core processing operations.

#### **Deploying Team Members:**



#### **Project Indexes**

Find information about current USAP projects using the principal investigator, event number station, and other indexes.



#### **Project Web Sites**

Find more information about USAP projects by viewing individual project web sites.

- Home Page
- Station Schedules
- Air Operations
- Staffed Field Camps
- Event Numbering System



#### Byrd Glacier: Evidence For Plateau Collapse

Program Manager: Dr. Vladimir Papitashvili

Event Number: G-437-M

Chad Naughton

**ASC POC/Implementer:** 



Project team members traverse on foot to collect rock samples. Photo by Audrey Huerta.

Dr. Audrey Huerta (Principal Investigator)

ahuerta@cwu.edu

Department of Geological Sciences Ellensburg, Washington

Supporting Stations: McMurdo Station Research Locations: Byrd Glacier

#### **Project Description:**

Early theories on the formation of the Byrd outlet were based on the idea that the outlet developed during glacial times by the incision of ice over-topping the Trans-Antarctic Mountains (TAM). However, recent thermochronologic results indicate that the Byrd outlet was formed during the Cretaceous period by fluvial incision as streams flowed from West Antarctica to East Antarctica. These results are consistent with geodynamic models that predict a high-elevation plateau in West Antarctica during the Cretaceous. This project will collect rock samples for an in-depth, thermochronologic study along five vertical transects to further refine the thermal evolution of the region. These results will be used to constrain geodynamic models testing the hypothesis that the TAM are the abandoned margin of a collapsed Mesozoic West Antarctic Plateau.

#### **Field Season Overview:**

Field team members will travel with two Field Safety Training Program (FSTP) mountaineers by helicopter from McMurdo to Byrd Glacier. They will be dropped off for the day in three teams (two members per team) at the three sampling traverses along the margin of Byrd Glacier. They will traverse on foot, collecting rock samples, and be picked up approximately 12 hours later for a return flight to McMurdo. Samples will be returned to the home institution on the cargo vessel.



#### **Project Indexes**

Find information about current USAP projects using the principal investigator, event number station, and other indexes.



#### **Project Web Sites**

Find more information about USAP projects by viewing individual project web sites.

#### 2009-2010 Field Season

Other Information:

- Home Page
- Station Schedules
- Air Operations
- Staffed Field Camps
- Event Numbering System

# Deploying Team Members: • Forrest McCarthy • Michael Roberts C Return to Index

Collaborative Research: Upper Cretaceous-Lower Paleocene Strata From The James Ross Island Region: Chemo-, Magneto-, And Biomarker Tests Of Intercontinental Correlation And Extinction Hypotheses

**Program Manager:** 

Event Number: G-436-E

John Evans

**ASC POC/Implementer:** 

Dr. Vladimir Papitashvili (acting)



Dr. Kirschvink points to the Cretaceous/ Tertiary boundary marked by an aluminum stake. Photo by Ross Mitchell.

#### Dr. Joseph Kirschvink (Principal Investigator)

kirschvink@caltech.edu

#### **California Institute of Technology**

Geological and Planetary Sciences Pasadena, California

**Supporting Stations:** Special Project

Research Locations: James Ross Island, Seymour Island

#### **Project Description:**

Researchers will address the causes of mass extinction based on evidence from stratigraphic sections of late Cretaceous age in Antarctica. While it is known that a sudden extinction occurred at the end of the Cretaceous, it has become increasingly clear that pre-Cretaceous Tertiary (KT) diversity decrease had already occurred in Antarctica. This indicates that significant cooling may have occurred in the Southern Hemisphere high latitudes during this period of time. However, at the same time flood basalts in India were exhaling large amounts of carbon dioxide into the atmosphere, a process that is also associated with mass extinction, and one that might provide an alternate explanation. Tests of these hypotheses on mass extinction have been conducted at sites in the Northern Hemisphere, but understanding of these events must also take into account effects in the Southern Hemisphere.

Researchers will seek to answer the questions of what biotic, climatic and tectonic events and trends occurred in the Southern Hemisphere during the late Cretaceous. They hope to determine if these events and trends can be



#### **Project Indexes**

Find information about current USAP projects using the principal investigator, event number station, and other indexes.



#### **Project Web Sites**

Find more information about USAP projects by viewing individual project web sites.

#### 2009-2010 Field Season

Other Information:

- Home Page
- Station Schedules
- Air Operations
- Staffed Field Camps
- Event Numbering System

matched to those already known to have occurred in the Northern Hemisphere.

#### Field Season Overview:

Researchers will study and sample Upper Cretaceous to lower Paleocene strata on James Ross Island and Seymour Island. The field team will transit to and from their study sites on the ARSV Laurence M. Gould. Their work will entail both day trips and multi-day field camps ashore.

#### **Deploying Team Members:**

- Magali Bonifacie
- Tomaso Bontognali
- James Haggart
- Shane Schoepfer
- David Smith
- Thomas Tobin
- Peter Ward (Co-PI)

C Return to Index

# Collaborative Research: Polar Experiment Network For Geospace Upper Atmosphere Investigations (PENGUIn) - Advancing The Vision For Global Studies

Program Manager: Dr. Vladimir Papitashvili

Event Number: A-105-M

Julie Bonneau

**ASC POC/Implementer:** 



The aurora australis and Milky Way over the Elevated Station at Amundsen-Scott South Pole Station. Photo by Patrick Cullis.

Dr. Marc Lessard (Principal Investigator)

marc.lessard@unh.edu

#### **University of New Hampshire**

Space Science Center

Durham, New Hampshire

Supporting Stations: McMurdo Station

Research Locations: Williams Field, WAIS Divide

#### **Project Description:**

The Polar Experiment Network for Geospace Upper-atmosphere Investigations (PENGUIn) uses Automatic Geophysical Observatories (AGOs) to study upper-atmospheric phenomena, including substorms, polar cap physics, cusp phenomena, and radiation belt particle precipitation. The project seeks to increase ground-based observations in Antarctica to coincide with a number of important satellite missions. Researchers also maximize scientific return by placing observatories in the auroral zone, extending to the outer radiation belt regions, as well as along the magnetic meridian that maps to the west coast of Greenland, where a conjugate chain already exists.

#### Field Season Overview:

A new and improved Autonomous Remote Real-time Observatory (ARRO) system is currently being tested at Williams Field. A team of four people will deploy during the 2009-2010 season and install the ARRO at WAIS Divide.

#### **Deploying Team Members:**



#### **Project Indexes**

Find information about current USAP projects using the principal investigator, event number station, and other indexes.




#### **Project Web Sites**

Find more information about USAP projects by viewing individual project web sites.

- Home Page
- Station Schedules
- Air Operations
- Staffed Field Camps
- Event Numbering System



- James Gealy
- Allison Jaynes



# **Vertebrate Paleontology Of Livingston Island, South Shetlands, Antarctica**

**Program Manager:** 

Event Number: G-170-E

John Evans

**ASC POC/Implementer:** 

Dr. Vladimir Papitashvili (acting)



The aurora australis and Milky Way over the Elevated Station at Amundsen-Scott South Pole Station. Photo by Patrick Cullis.

**Dr. Ross MacPhee** (Principal Investigator)

macphee@amnh.org

American Museum of Natural History New York, New York

Supporting Stations: Special Project

Research Locations: ARSV Laurence M. Gould, Seymour Island

#### **Project Description:**

The Antarctic Peninsula and islands in the Scotia Arc are tectonically related. Until about 40 million years ago (Ma), these terranes formed a closely-packed array, joining West Antarctica with southernmost South America. An intriguing possibility is that this array of terranes may have acted as a land bridge over which land vertebrates dispersed. If so, one would expect to see their fossils in appropriately aged deposits on the islands. Project researchers will search for late Mesozoic vertebrate fossils on Livingston Island in the South Shetland group, in deposits ranging in age from 112 Ma to about 84 Ma. Anticipated discoveries include reptiles (dinosaurs, mosasaurs, plesiosaurs), birds, and possibly mammals. The team will collect rock samples to analyze for stable isotopes of oxygen, carbon, and hydrogen to shed light on late Mesozoic climatic conditions in the South Shetlands area and to improve correlations with other areas.

#### Field Season Overview:

The field team members will be transported via the ARSV Laurence M. Gould (LMG09-11) to Seymour Island, where they will establish a temporary field camp. From there, the researchers will travel on foot to collect rock samples and search for late Mesozoic vertebrate fossils. The field team will



#### **Project Indexes**

Find information about current USAP projects using the principal investigator, event number station, and other indexes.



#### **Project Web Sites**


Find more information about USAP projects by viewing individual project web sites.

- Home Page
- Station Schedules
- Air Operations
- Staffed Field Camps
- Event Numbering System

be retrieved by the LMG. Fossils and other samples will be returned to the home institution for classification and analysis.

#### **Deploying Team Members:**

- Matthew Lamanna
- Marcelo Reguero
- Christopher Strganac
- Nicholas Swanson-Hysell



# SASSI Mooring Array In The Western Antarctic Peninsula



**Program Manager:**Dr. Peter Milne

Event Number: O-241-L

ASC POC/Implementer:

Adam Jenkins

The aurora australis and Milky Way over the Elevated Station at Amundsen-Scott South Pole Station. Photo by Patrick Cullis.

Dr. Doug Martinson (Principal Investigator)

dgm@ldeo.columbia.edu

#### **Columbia University**

Lamont-Doherty Earth Observatory Palisades, New York


**Supporting Stations:** ARSV Laurence M. Gould **Research Locations:** Peninsula Area LTER grid

#### **Project Description:**

The overall objective of this International Polar Year (IPY) project is to deploy a mooring array (four moorings) on standard Long Term Ecological Research (LTER) summer cruise stations. The purpose is to monitor flooding of the West Antarctic Peninsula (WAP) continental shelf by the Antarctic Circumpolar Current in order to determine the role of the ocean heat flux on WAP climate change.

#### Field Season Overview:

Four moorings will be recovered, serviced and redeployed by RPSC technicians aboard the annual LTER cruise in January 2010 with the assistance of LTER science personnel. A CTD cast will be performed at each station, which will coincide with regular LTER sampling.





#### **Project Indexes**

Find information about current USAP projects using the principal investigator, event number station, and other indexes.



#### **Project Web Sites**

Find more information about USAP projects by viewing individual project web sites.

- Home Page
- Station Schedules
- Air Operations
- Staffed Field Camps
- Event Numbering System

# **Cross-Shelf Troughs As Indicators Of Ice Sheet Dynamics Along The West Antarctic Continental Margin**



Icebergs in front of Pine Island Ice Shelf. Photo by Frank Nitsche.

### Event Number: G-059-O

**ASC POC/Implementer:** 

**Program Manager:** 

Dr. Vladimir Papitashvili

Addie Coyac

Dr. Frank-Oliver Nitsche (Principal Investigator)

fnitsche@ldeo.columbia.edu

#### **Columbia University**

Lamont-Doherty Earth Observatory Palisades, New York

Supporting Stations: Icebreaker Oden

Research Locations: West Antarctic Continental Margin

#### **Project Description:**

The goal of this project is to map and analyze the distribution of cross-shelf troughs to aid in the understanding of paleo ice flow and related processes.

#### **Field Season Overview:**

One researcher will sail on the Icebreaker Oden from McMurdo Station to Punta Arenas, Chile. During this transect cruise he will collect swath bathymetry data along the West Antarctic continental margin.





#### **Project Indexes**

Find information about current USAP projects using the principal investigator, event number station, and other indexes.



#### **Project Web Sites**

Find more information about USAP projects by viewing individual project web sites.

- Home Page
- Station Schedules
- Air Operations
- Staffed Field Camps
- Event Numbering System

# Collaborative Research: Atmosphere-Ice-Ocean Interactions In The Eastern Ross Sea



#### **Program Manager:**

Dr. Peter Milne

Event Number: O-403-O

#### **ASC POC/Implementer:**

Addie Coyac

#### Dr. Alejandro H Orsi (Principal Investigator)

aorsi@tamu.edu

#### **Texas A & M University**

Oceanography
College Station, Texas

Supporting Stations: Icebreaker Oden

Research Locations: Ross and Amundsen Seas

#### **Project Description:**

The goal of this study is to identify key mechanisms that control the onshore transport of warm circumpolar deep water (CDW) – or lack thereof– in the Eastern Ross Sea (ERS).

Researchers will address the following: 1) the spatial characteristics of the slope front, CDW intrusions, meltwater outflows and surface waters in the ERS in reference to those of neighboring regions in the Ross and Amundsen Seas; 2) the influences of the atmosphere, sea ice, bathymetry and ice shelves on the ocean circulation in this region; 3) the roles of model parameterizations and spatial resolution in providing realistic estimates of poleward mass, heat and freshwater in the ERS; 4) the annual cycle of water properties and circulation on the continental shelf of this region; and 5) climate scenarios that would enhance both basal melting and the risk of Ross Ice Shelf retreat.

#### Field Season Overview:

Researchers will profile the full water column for temperature, salinity, dissolved oxygen (T/S/DO) and currents using a SeaBird conductivity temperature depth (CTD) system and a lowered acoustic dopler profiler (LADCP) provided by Texas A&M University. Water samples will be periodically collected during the cruise to monitor CTD/rosette performance.



#### **Project Indexes**

Find information about current USAP projects using the principal investigator, event number station, and other indexes.



#### **Project Web Sites**


Find more information about USAP projects by viewing individual project web sites.

- Home Page
- Station Schedules
- Air Operations
- Staffed Field Camps
- Event Numbering System

In addition, researchers will acquire the first long-term (~1-year) records of current, temperature, salinity and pressure in the interior of the Sulzberger and Little America Troughs, using two, short-bottom moorings.

#### **Deploying Team Members:**

- Paul Clark
- Christina Wiederwohl



# **Collaborative Study Of The Antarctic Mesosphere And Lower Thermosphere**

**Program Manager:** 

Dr. Vladimir Papitashvili

Event Number: A-284-S

Chad Naughton

**ASC POC/Implementer:** 



The aurora australis and Milky Way over the Elevated Station at Amundsen-Scott South Pole Station. Photo by Patrick Cullis.

Dr. Scott Palo (Principal Investigator) scott.palo@colorado.edu

#### **University of Colorado Boulder**

Department of Aerospace Engineering Sciences Boulder, Colorado

Supporting Stations: South Pole Station
Research Locations: Meteor Radar Building

#### **Project Description:**

Using a meteor radar (a very-high frequency VHF system capable of measuring the spatial structure and temporal evolution of the horizontal wind field), researchers will measure winds in the mesosphere and lower thermosphere (MLT) atmospheric region to understand the processes controlling the neutral dynamics and chemistry of the Antarctic MLT. They specifically seek to understand: 1. The space-time decomposition of wave motions; 2. Delineation of the spatial climatology over Antarctica with emphasis on the structure of the polar vortex; 3. Dynamical response to energetic events; and 4. Inter-annual variability.

#### **Field Season Overview:**

Team members will deploy to Amundsen-Scott South Pole Station to conduct annual maintenance and calibration on the all-sky camera and meteor radar system.

#### **Deploying Team Members:**

Nikolai Makarov



#### **Project Indexes**

Find information about current USAP projects using the principal investigator, event number station, and other indexes.



#### **Project Web Sites**

Find more information about USAP projects by viewing individual project web sites.

- Home Page
- Station Schedules
- Air Operations
- Staffed Field Camps
- Event Numbering System



#### Comparative Genomic And Proteomic Survey Of Major Antarctic Marine Phytoplankton: A Foundation For Polar Phytoplankton Genomics

Program Manager:
Dr. Roberta Marinelli

Event Number: B-243-M

Chad Naughton

**ASC POC/Implementer:** 



The aurora australis and Milky Way over the Elevated Station at Amundsen-Scott South Pole Station. Photo by Patrick Cullis.

**Dr. Mak Saito** (Principal Investigator)

msaito@whoi.edu

#### **Woods Hole Oceanographic Institution**

Marine Chemistry and Geochemistry Woods Hole, Massachusetts

**Supporting Stations:** McMurdo Station **Research Locations:** McMurdo Sound

#### **Project Description:**

Researcher's goals are to create a foundation for polar marine phytoplankton genomics and proteomics by surveying primarily expressed sequence tags (EST) libraries of three major phytoplankton species found in Antarctic waters. Proteomic analyses will use the EST sequence data as a database for peptide mapping, for both cultures and field samples.

#### **Field Season Overview:**

Biomass samples of will be collected in McMurdo Sound and prepared in the Crary Science and Engineering Center (CSEC). During the 2009-10 field season, researchers will sample water chemistry as well as sea ice algae. They will obtain sea ice cores using Sipre corers, and will sample deeper water (500m) using a tripod-mounted winch system fitted with Kevlar line and a non-metallic, metering block. Ideally these samples will be collected during November and December when vehicle access to the sea ice and the use of a Reed drill is still possible. At the end of season, samples will be shipped to the home institution.



#### **Project Indexes**

Find information about current USAP projects using the principal investigator, event number station, and other indexes.



#### **Project Web Sites**

Find more information about USAP projects by viewing individual project web sites.

- Home Page
- Station Schedules
- Air Operations
- Staffed Field Camps
- Event Numbering System

# Deploying Team Members: Erin Bertrand Jeffrey Hoffman Jeff McQuaid Dawn Moran Abigail Noble Return to Index

# Constraining The Deglaciation Of The Antarctic Peninsula Using OSL Dated Beach Deposits

**Program Manager:** 

Event Number: G-116-E

John Evans

**ASC POC/Implementer:** 

Dr. Vladimir Papitashvili (acting)



The aurora australis and Milky Way over the Elevated Station at Amundsen-Scott South Pole Station.

Dr. Alexander R Simms (Principal Investigator)

asimms@geol.ucsb.edu

Photo by Patrick Cullis.

#### **University of California Santa Barbara**

Dept. of Geological Sciences Santa Barbara, California

Supporting Stations: Special Project

Research Locations: Marguerite Bay, Seymour Island

#### **Project Description:**

The objective of this project is to reconstruct the sea level history of the Antarctic Peninsula during Holocene deglaciation. This will be done by taking samples of ancient beach cobbles and dating them by Optical Stimulated Luminescence (OSL) techniques.

#### **Field Season Overview:**

Field team members will sail on the RVIB Nathaniel B. Palmer (NBP) to their primary sampling sites in Marguerite Bay. There, they will establish a temporary field camp and will transport between sites by Zodiac inflatable boat. Once their research has concluded, team members will return to Punta Arenas, Chile on the NBP. Samples will be returned to the home institution.





#### **Project Indexes**

Find information about current USAP projects using the principal investigator, event number station, and other indexes.



#### **Project Web Sites**

Find more information about USAP projects by viewing individual project web sites.

- Home Page
- Station Schedules
- Air Operations
- Staffed Field Camps
- Event Numbering System

# **Biogeochemistry And Geomicrobiology Of Taylor Glacier Basal Ice**

**Program Manager:** 

Event Number: B-236-M

**ASC POC/Implementer:** 

Dr. Roberta Marinelli

Chad Naughton



The Taylor Glacier margin on the north side of the glacier where team members will tunnel into the base of the glacier. Photo courtesy of Brent Christner.

Dr. Mark Skidmore (Principal Investigator)

skidmore@montana.edu

#### **Montana State University Bozeman**

Bozeman, Montana

Supporting Stations: McMurdo Station Research Locations: Taylor Glacier

#### **Project Description:**

This project seeks to conduct a detailed geomicrobiological study of Taylor Glacier basal ice. Gas analysis of this ice has revealed elevated carbon dioxide and depleted oxygen concentrations. These anomalous values are concurrent with measurements of elevated biomass and heterotrophic activity. The simplest explanation for these data is that microbial respiration is occurring in the ice at -17 degrees C, a temperature not generally considered conducive to biologic activity. Project scientists will measure gas concentrations (N2, O2, CO2, Ar) and isotopic composition of carbon dioxide in a five-meter profile of the Taylor Glacier basal ice. Experiments will be undertaken in parallel to determine the viability and physiology of the entrapped microbial assemblages.

#### Field Season Overview:

This season, researchers intend to reoccupy a tunnel made in 2007, if deemed safe by FSTP. Sampling will focus on getting a broader spatial set of samples of the  $\sim 1.2$  m of laminated basal ice. If the 2007 tunnel is deemed unsafe to reoccupy researchers will excavate a new tunnel and shaft in close proximity (500m up or downstream of the 2007 site) in a safe



#### **Project Indexes**

Find information about current USAP projects using the principal investigator, event number station, and other indexes.



#### **Project Web Sites**

Find more information about USAP projects by viewing individual project web sites.

- Home Page
- Station Schedules
- Air Operations
- Staffed Field Camps
- Event Numbering System

location, as detemined by the Field Safety Training Program (FSTP). The laminated basal ice would still be the primary focus of the sampling in a new tunnel. Time in the field and equipment requests are based on the scenario that a new tunnel will need to be excavated. Seven field team members, including a high school teacher participating in the PolarTREC program, will travel by helicopter to and from the field camp at the terminus of the Taylor Glacier. Parties returning from the field to McMurdo Station during the field season will accompany ice samples, which will be transported to the Crary lab for processing.

#### **Deploying Team Members:**

- Amanda Achberger
- Tim Brox
- Brent Christner (Co-PI)
- Shawn Doyle
- Lindsay Knippenberg
- Scott Montross

C Return to Index

#### **Penguins As Monitors Of The Krill-Centric Southern Ocean Marine Ecosystem**

**Program Manager:** 

**Event Number:** B-040-E

**ASC POC/Implementer:** 

Dr. Roberta Marinelli

John Evans



COPA Field Hut. Photo courtesy of Wayne Trivelpiece.

Dr. Wayne Trivelpiece (Principal Investigator)

wayne.trivelpiece@noaa.gov

#### **National Oceanic and Atmospheric Administration**

AMLR - Antarctic Ecosystem Research Division (SW Fisheries Sci Ctr) La Jolla, California

Supporting Stations: Special Project

Research Locations: Copacabana Field Camp, King George Island

#### **Project Description:**

This project continues a long-term study of the breeding biology and demography of Adelie, Chinstrap, and Gentoo penguins at Admiralty Bay, King George Island, in the South Shetland Islands. The primary objectives are to: 1) determine and compare the relationships of sex, age, and breeding experience to reproductive success and survival, clarifying how the demographic variables interact to affect changes in animal populations; and 2) investigate the relationships between population dynamics, prey availability, and environmental variability to clarify the mechanisms whereby environmental variation may influence predator dynamics via the prey field.

#### Field Season Overview:

Logistical support for the Copacabana field camp (Copa) is shared between the NSF/OPP and the Southwest Fisheries Science Center (SWFSC), part of the National Marine Fisheries Service (NMFS) of the National Oceanographic and Atmospheric Administration (NOAA). Four field team members and all supplies for the field season are scheduled to be transported to Copa aboard the ARSV Laurence M Gould (LMG09-10). Once there, the researchers will make scientific observations of the resident penguins, take measurements, and collect samples. Some field team members will cycle in and out during the season, via tour ships, with all members departing the field camp in mid-March aboard the AMLR (U.S. Antarctic Marine Living Resources) vessel



#### **Project Indexes**

Find information about current USAP projects using the principal investigator, event number station, and other indexes.



#### **Project Web Sites**

Find more information about USAP projects by viewing individual project web sites.

- Home Page
- Station Schedules
- Air Operations
- Staffed Field Camps
- Event Numbering System

R/V Yuzhmorgeologiya (a NOAA-chartered vessel).

Deploying Team Members:

Renee Koplan
Amy Lindsley
Susan Trivelpiece (Co-PI)
Alexis Will
Susan Woods

Return to Index

**Program Manager:** 

**Event Number:** C-516-M

**ASC POC/Implementer:** 

Dr. Lisa Clough

John Rand

#### Ocean Surfaces On Snowball Earth



Blue ice near Mount Howe, Trans-Antarctic Mountains, November 1992. Photo by Stephen Warren.

Dr. Stephen Warren (Principal Investigator)

sgw@atmos.washington.edu

#### **University of Washington**

Atmospheric Sciences Dept. Seattle, Washington

**Supporting Stations:** McMurdo Station

Research Locations: McMurdo Sea Ice, Garwood Valley

#### **Project Description:**

According to the "snowball Earth" hypothesis, climatic changes of the Neoproterozoic time, 600-800 million years ago, included episodes of extreme glaciation, during which ice may have covered nearly the entire ocean for several million years. In tropical regions of net sublimation, ice surfaces may have included: 1) Bare, cold sea ice (perhaps cold enough that sodium chloride precipitated); 2) sea ice with a salt crust formed as a lag deposit; and 3) cold glacier ice exposed by sublimation of "sea-glaciers" (self-sustaining ice shelves) flowing from polar seas into the dry tropics. These ice types would have been widespread on the tropical ocean of "snowball earth" but they now exist only in Antarctica. Researchers will study processes that would have been important on an ice-covered ocean during such an event. Their albedos and surface properties will be investigated on naturally-occurring modern analogues: 1) Bare cold sea ice near the coast of Antarctica in early spring; 2) a salt-encrusted lake in the McMurdo Dry Valleys; 3) "blue-ice" areas of the Transantarctic Mountains that have not experienced melting.

#### **Field Season Overview:**

For the 2009-2010 season a field team of three will arrive at McMurdo Station during WINFLY so that they can work on the sea ice at temperatures



#### **Project Indexes**

Find information about current USAP projects using the principal investigator, event number station, and other indexes.



#### **Project Web Sites**

Find more information about USAP projects by viewing individual project web sites.

#### 2009-2010 Field Season

Other Information:

- Home Page
- Station Schedules
- Air Operations
- Staffed Field Camps
- Event Numbering System

lower than -23C. They will be collaborating with an Antarctic New Zealand winterover sea ice group and will commute daily to their research sites by Piston Bully from McMurdo Station. They will also conduct a shared traverse to Garwood Valley where they wil establish a small field camp for two weeks in order to measure the optical properties of lake ice containing the hydrated salt mirabilite.

#### **Deploying Team Members:**

- Richard Brandt
- Regina Carns



# IPY: Poles Apart: Visual Documentation Of The Marine Ecosystems Of The Polar Regions



Program Manager:
Ms. Valentine Kass

Event Number: Y-608-P

**ASC POC/Implementer:** Addie Coyac

Mr. Norbert Wu (Principal Investigator)

office@norbertwu.com

Artist & Writers Program Pacific Grove, California

Supporting Stations: Palmer Station

Research Locations: Palmer local boating area

#### **Project Description:**

Beneath Antarctic Seas: Visual Documentation of the Marine Ecosystem of the Antarctic Polar Region This is a collaborative effort by a team of documentary film makers, photographers, scientists and educators with the aim of instructing a wide audience on the critical importance of Antarctic polar marine ecosystems.

There will be collaboration with the BBC Natural History Unit, the Ocean Institute, and short format videos and video podcasts utilizing popular video and social networking websites including iTunes, YouTube, MySpace and Facebook.

#### Field Season Overview:

At Palmer Station on the Antarctic Peninsula, the team proposes to document the marine life of the Antarctic Peninsula in still photographs and high-definition television (HDTV). This visual documentation of higher-latitude Antarctica will serve to complement and complete the existing and new library of images from McMurdo Station, and will be invaluable for such projects as the Scripps Institution of Oceanography Library's web-based field guide to Antarctic marine life, which has been widely praised by researchers and the public as the best -- and indeed the only -- field guide available on this subject.

#### **Deploying Team Members:**



#### **Project Indexes**

Find information about current USAP projects using the principal investigator, event number station, and other indexes.



#### **Project Web Sites**

Find more information about USAP projects by viewing individual project web sites.

- Home Page
- Station Schedules
- Air Operations
- Staffed Field Camps
- Event Numbering System

- Ryan Caldwell
- Andrew Day
- Brian Hackett

C Return to Index